Sacramento County Committee on School District Organization Meeting

Thursday / August 5, 2021 / 6:30 p.m.

PLEASE NOTE:

Zoom Meeting https://scoe.zoom.us/j/93706848397

Primary Number: 669.900.6833

Secondary Number: 346.248.7799

Meeting ID: 937 0684 8397

10474 Mather Boulevard P.O. Box 269003 Sacramento, CA 95826-9003 916.228.2410

SACRAMENTO COUNTY COMMITTEE ON SCHOOL DISTRICT ORGRANIZATION 10474 Mather Boulevard P.O. Box 269003 Sacramento, California 95826-9003

- TO: Members, Sacramento County Committee on School District Organization
- FROM: David W. Gordon, Secretary
- SUBJECT: Agenda Thursday, August 5, 2021

Time: 6:30 p.m.

Location: San Juan Unified School District District Office 3738 Walnut Avenue Carmichael, CA 95608

Notice of the Means by Which Members of the Public May Observe the Meeting and Offer Public Comment, Pursuant to Executive Orders N-29-20, N-33-20, N-08-21 and Government Code section 54953

The Sacramento County Committee on School District Organization will conduct this meeting inperson at 3738 Walnut Avenue, Carmichael, CA, and via Zoom video and/or teleconference, with one or more Board members participating from remote locations via video, telephone, or other electronic means. Voting at this meeting shall be by roll call.

This meeting will be accessible to members of the public in-person or via Zoom video and/or teleconference. To view the County Committee Meeting by computer, tablet, or smart phone, go to: https://scoe.zoom.us/j/93706848397

To listen by phone: Primary Number: 669-900-6833 Secondary Number: 346-248-7799 Enter the Meeting ID: 937 0684 8397

Members of the public may submit public comment in-person or in writing through a Google form at: <u>https://bit.ly/county-committee-8-5-21</u>. Written comments received by 6:00 p.m. on August 5, 2021 will be read during the meeting at appropriate times.

Accommodating Individuals with Special Needs

The Sacramento County Committee on School District Organization encourages those with disabilities to participate fully in the public meeting process. If you need a disability-related modification or accommodation, including auxiliary aids or services, to participate in the public meeting, contact the Superintendent's Office at (916) 228-2410 or wwatson@scoe.net at least 48 hours before the scheduled County Committee meeting so that we may make every reasonable effort to accommodate you. [*Government Code* § 54953.2; Americans with Disabilities Act of 1990, § 202 (42 U.S.C. § 12132).]

AGENDA

- I. Call to Order and Roll Call
- II. Pledge of Allegiance
- III. Approval of the Minutes of the June 9, 2020 Sacramento County Committee on School District Organization Meeting
- IV. Adoption of Agenda

V. Visitor Presentations

A. General Public

NOTE: Anyone may submit public comments to the County Committee on any item that is within the County Committee's subject matter jurisdiction. However, the County Committee may not take action on any item not on this agenda except as authorized by Government Code section 54954.2. Anyone may also submit public comments to the County Committee in support of or in opposition to any item being presented to the County Committee for consideration.

VI. New Business

- A. Public Hearing and Action on San Juan Unified School District's Proposal Under Education Code section 5019 to Increase its Board Members from Five to Seven, Change Election Methods, Establish Sequence of Elections; Action on Resolution No. CC-21-01
- VII. Adjournment

County Committee Agenda Packet

The full County Committee agenda packet, including supporting materials and items distributed less than 72 hours prior to the scheduled meeting, is available on the Sacramento County Office of Education website (www.scoe.net/cocom). For more information, please call (916) 228-2410.

SACRAMENTO COUNTY COMMITTEE ON SCHOOL DISTRICT ORGANIZATION

Minutes of the Meeting of June 9, 2020

VIA ZOOM/TELECONFERENCE CALL

- I. Call to Order and Roll Call
- II. Pledge of Allegiance
- III. Approval of the Minutes of the May 19, 2020 Sacramento County Committee on School District Organization Meeting
- IV. Adoption of Agenda
- V. Visitor Presentations
- A. General Public
- VI. New Business
 - A. Public Hearing and Action on Proposal to Adopt Alternative Method of Electing Governing Board Members in Folsom Cordova Unified School District and Action on Resolution No. CC-20-02
- VII. Adjournment

I. Chair Lefkovitz called the meeting to order at 5:30 p.m. via Zoom/teleconference call in Sacramento, California. Board members present were Joanne Ahola, Al Brown, Heather Davis, Harold Fong, Paul Keefer, Bina Lefkovitz, and Karina Talamantes. Also present were David W. Gordon, Superintendent and Secretary to the Board; Nancy Herota, Deputy Superintendent; Teresa Stinson, General Counsel, Jerry Jones, Executive Director of Technology; other staff and visitors; and Shannon Hansen, Executive Assistant.

II. Chris Clark, Folsom Cordova Unified School District Board President, led the Pledge of Allegiance.

III. Committee Member Brown moved to approve the Minutes of the May 19, 2020 Sacramento County Committee on School District Organization Meeting. Committee Member Keefer seconded the motion. Motion carried 7 ayes, 0 noes, 0 absent, 0 abstention based on the following Roll Call vote:

Ms. Ahola – yes Mr. Brown – yes Ms. Davis – yes Mr. Fong – yes Mr. Keefer – yes Ms. Lefkovitz – yes Ms. Talamantes – yes

IV. Committee Member Davis moved and Committee Member Fong seconded adoption of the agenda. Motion carried 7 ayes, 0 noes, 0 absent, 0 abstention based on the following Roll Call vote:

Ms. Ahola – yes

Mr. Brown – yes Ms. Davis – yes Mr. Fong – yes Mr. Keefer – yes Ms. Lefkovitz – yes Ms. Talamantes – yes

V.A. Tim Herrera read a public comment from Scott Rafferty regarding the San Juan Unified School District.

VI.A. Chair Lefkovitz announced that the Sacramento County Committee on School District Organization (County Committee) will hold a public hearing on the Folsom Cordova Unified School District (FCUSD) proposal to adopt an alternative method of electing governing board members. Currently, FCUSD governing board members are elected by the registered voters of the entire school district ("at-large elections"). FCUSD proposed to change its election method so that one governing board member residing in each trustee area will be elected by the registered voters who reside in that trustee area (by "trustee area elections"). This public hearing will provide the opportunity for individuals and constituents to provide public comment and input regarding FCUSD's proposal to change election methods. At the conclusion of the public hearing, the County Committee may approve or deny FCUSD's proposal.

Chair Lefkovitz opened the Public Hearing at 5:39 p.m.

Dr. Sarah Koligian, Superintendent of FCUSD, gave a summary of the various hearings conducted in the district. She introduced National Demographics Corporation representatives, Doug Johnson and Justin Levitt.

Dr. Koligian stated that the public hearing tonight follows the public hearings we have held over the last two and a half months for transitioning to trustee areas. In March, there was an executive order by the governor that would have allowed us to pause, however, our board was determined to fulfill this process for trustee areas for the November election. In addition, we wanted to ensure that we gave additional opportunities for public hearings and comments. Rather than having the four required public hearings, our board decided to have six public hearings. We had public participation at each of our meetings which were held via Zoom. She invited the National Demographics Corporation (NDC) representatives, Dr. Doug Johnson and Dr. Justin Levitt to describe the process and the maps that were considered. Board President Chris Clark and Board Member David Reid may then provide comments on our recommended maps.

Dr. Levitt, NDC, shared a presentation describing the public hearing process, and FCUSD characteristics, demographics, communities of interest, and the redistricting criteria and considerations used in preparing the proposed FCUSD trustee area map. He then opened it up to FCUSD Board members for comments.

Dr. Reid provided comments regarding the proposal and is strongly in support of the map #5. This allows for two guaranteed reps from Folsom, 2 guaranteed reps from the city of Rancho Cordova, and 1 that could go either way.

Dr. Reid stated the Board, and he were very impressed with the process we went through in developing the proposed districts. The final result and map #5 really did accomplish what we were hoping for.

FCUSD Board President Clark, then gave his comments and support for this proposal, and map #5.

Board President Clark thanked Dr. Reid. We know that we were bound to have four public hearings, but we decided to have six instead to increase the public participation. We looked at two maps and decided on a map that we all agreed on. It's an opportunity for folks who want to get involved with the political process and run for office. We all feel comfortable with #5 and the process went smoothly. We entertained the public comments, and he totally supports of this proposed map.

Mr. Herrera read a public comment from Scott Rafferty expressing enthusiasm for the proposed FCUSD map.

The County Committee members asked questions and commented. FCUSD representatives responded to member questions.

Committee Member Keefer moved, and Committee Member Brown seconded the motion to approve the Folsom Cordova Unified School District's proposal to change to by trustee area elections and to adopt Resolution No. CC-20-02.

Motion carried 7 ayes, 0 noes, 0 absent, 0 abstention based on the following Roll Call vote:

Ms. Ahola – yes Mr. Brown – yes Ms. Davis – yes Mr. Fong – yes Mr. Keefer – yes Ms. Lefkovitz – yes Ms. Talamantes – yes

VII. Committee Member Talamantes moved, and Committee Member Davis seconded the motion to adjourn in memory of George Floyd, Sandra Bland. Motion to adjourn and carried 7 ayes, 0 noes, 0 absent, 0 abstention based on the following Roll Call vote:

Ms. Ahola – yes Mr. Brown – yes Ms. Davis – yes Mr. Fong – yes Mr. Keefer – yes Ms. Lefkovitz – yes Ms. Talamantes – yes

President Lefkovitz closed with this quote: Dr. MLK "The time is always right, to do what is right."

Meeting adjourned at 6:32 p.m.

Respectfully submitted,

David W. Gordon Secretary to the County Committee

Date approved:

SACRAMENTO COUNTY COMMITTEE ON SCHOOL DISTRICT ORGANIZATION

10474 Mather Boulevard, P.O. Box 269003 Sacramento, CA 95826-9003

Subject:	Public Hearing and Action on San Juan Unified School District's Proposal Under Education Code section 5019 to Increase its Board Members from Five to Seven, Change Election Methods, Establish Sequence of Elections; Action on Resolution No. CC-21-01	Agenda Item No.: Enclosures:	VI.A. 163
Reason:	Action	From:	David W. Gordon
		Prepared By:	Teresa Stinson
		Board Meeting Date:	08/05/21

BACKGROUND:

The governing board of the San Juan Unified School District (SJUSD) has adopted and submitted a proposal to change the number and method of electing SJUSD governing board members. (Ed. Code, § 5019(a), (c).) Currently, the five SJUSD board members are elected by the registered voters of the entire school district ("at-large elections"). SJUSD proposes, effective for the November 2022 election, to increase the number of governing board members from five to seven, change its election method so one board member residing in each trustee area will be elected by the registered voters who reside in that trustee area (by "trustee area elections"), and establish the sequence of elections.

By law, the Sacramento County Committee on School District Organization (County Committee) must call and conduct a hearing on SJUSD's proposal and, at the conclusion of its hearing, approve or disapprove SJUSD's proposal. (Ed. Code, § 5019(c)(2).) As explained in more detail below, if it approves SJUSD's proposal, the County Committee will need to determine "by lot" the sequence of election dates for three uninhabited trustee areas. (Ed. Code, § 5021.)

PUBLIC HEARING PROCESS:

SJUSD's proposal and public website and other publicly available information indicate the following public hearings, outreach, and other events related to SJUSD's proposed change of election method, trustee area boundary maps, number of governing board members, and/or sequence of elections:

 March 10, 2020 – SJUSD held public hearing and adopted (1) Resolution No. 2982 declaring its intention to transition to "by-trustee area" elections, and (2) Resolution No. 2983 to seek a waiver from the State Board of Education of the Education Code requirements that proposed election method changes be submitted to school district voters for approval or denial.

- March 31, 2020 Demographer presented to SJUSD on the process for changing to "by-trustee area" elections. SJUSD held a public hearing to obtain public input regarding the composition of trustee areas for board member elections before preparing draft boundary maps.
- April 9, 2020 To protect public health and safety during the period when public health officials found it necessary to physical distance to prevent the spread of COVID-19, Governor Newsom issued Executive Order N-48-20 allowing political subdivisions, including school districts, to pause or "toll" the Elections Code 10010 timelines for changing to trustee area elections.
- April 14, 2020 SJUSD pulled from its board meeting agenda a planned presentation and public hearing on the district's election transition process to evaluate Governor Newsom's Executive Orders and their effect on the district's process.
- April 28, 2020 SJUSD adopted Resolution No. 2991 to temporarily postpone hearings related to the board's transition to by-trustee area elections until such time as neither state nor local public health officials recommend or impose COVID-19 social distancing measures.
- May 7, 2020 State Board of Education approved SJUSD's request to waive Education Code requirement that proposed election method changes be submitted to school district voters for approval or denial.
- June 8, 2021 SJUSD reviewed the timeline and steps necessary to restart the transition process as COVID-19 pandemic conditions improve and health restrictions are expected to be eased.
- June 11, 2021 Governor Newsom issued Executive Order N-08-21, lifting the "tolling" of statutory timelines for changing to by trustee area elections, effective after June 30, 2021.
- June 22, 2021 SJUSD reviewed the revised timeline and steps to restart the transition process based on Governor Newsom's Executive Order N-08-21.
- June 30, 2021 Governor Newsom's Executive Order tolling the statutory timelines expired.
- July 1, 2021 SJUSD heard demographer presentation, held a public hearing to obtain public input on the trustee-area map creation process, and adopted Resolution No. 3059 identifying the criteria for developing trustee-area boundaries.
- July 6, 2021 SJUSD published eight proposed trustee area maps (four maps for the five trustee areas scenarios and four maps for the seven trustee areas scenarios), along with potential election sequencing schedules.
- July 13, 2021 SJUSD heard demographer presentation and held public hearing to consider public input regarding proposed maps and whether SJUSD board should expand from five to seven members.

- July 14-15, 2021 SJUSD held community meetings at six locations throughout the district and twice online via Zoom to allow community members to review the eight proposed maps and provide additional feedback. The community meetings were advertised throughout the district via flyers, emails, and telephone calls, and on the SJUSD website, where the information was provided in English, Spanish, Arabic, Farsi-Dari, Russian, and Ukrainian. Community members provided feedback in person, via the Zoom online meetings, and via Jamboards. Community input was posted on SJUSD's website.
- July 20, 2021 In response to community input about Citrus Heights and the North Highlands portion of Arden-Arcade, SJUSD's demographer developed and published a ninth map and additional election sequencing schedules.
- July 27, 2021 SJUSD held a public hearing to gather additional community input and adopted its proposal as set forth in Resolution No. 3065, which is further described below.
- In addition to SJUSD's community outreach throughout the district, notices of SJUSD's public hearings and process were posted on the SJUSD website (with content available in Spanish, Farsi, Arabic, Ukrainian, Pashto, and Russian) and published in the Sacramento Bee in English and Spanish.
- August 5, 2021 County Committee to hear and consider SJUSD's proposal to increase the number of SJUSD governing board members from five to seven, change to "by trustee area" elections, and establish the sequence of elections.

(See Attachments 1, 2, 3, 4.) Additional information regarding the SJUSD process, along with copies of the proposed trustee area maps and community outreach and input are posted on the SJUSD website <u>https://www.sanjuan.edu/site/Default.aspx?PageID=48519</u>.

COUNTY COMMITTEE ROLE:

The County Committee must call and conduct a hearing and, at its conclusion, either approve or disapprove SJUSD's proposal. (Ed. Code, § 5019(c)(2).)

SJUSD Resolution No. 3065 (Attachment 1) requests County Committee approval of SJUSD's proposal to:

- (1) Change to "by trustee area" elections, implementing the SJUSD trustee area boundaries identified in the "Seven Trustee Areas-Conceptional Map No. 3."
- (2) Increase the number of SJUSD board members from five to seven beginning with the November 2022 election, such that:
 - a. The two new board members will be elected at the November 2022 regularly scheduled election (rather than being appointed by SJUSD under Education Code section 5022).
 - b. The terms of the two new board seats will begin after the November 2022 election in accordance with Education Code section 5017. Therefore, the board will remain five members until the second Friday in December after the November 2022 election, at which time the board will be comprised of seven members.

- (3) Sequence SJUSD elections as follows:
 - a. Schedule Trustee Areas 3 and 5 for election in 2022;
 - b. Schedule Trustee Areas 2 and 4 for election in 2024;
 - c. Determine the election schedule for the three uninhabited Trustee Areas 1, 6, and 7 "by lot" in accordance with Education Code section 5021(a), with two of these trustee areas drawn by lot for election in 2022, and one trustee area drawn by lot for election in 2024.

The relevant statutes provide no guidelines or standards by which the County Committee must review a school district's proposed plan. Therefore, the County Committee has discretion to consider SJUSD's proposal in light of the local area concerned. Absent specific standards, government entities often give deference to the decisions of other governmental entities with more localized knowledge of the issue at hand, unless the local decision was arbitrary, capricious, or entirely lacking in evidentiary support. Thus, if the record reflects rational reasons for the local decision, the reasons are supported by evidence, and the decision is not in violation of the law, the County Committee may properly approve the proposal.

In the event that the County Committee approves SJUSD's proposal after the public hearing, a proposed resolution (County Committee Resolution No. CC-21-01) is included for the County Committee's consideration. If the County Committee denies SJUSD's proposal, a resolution is not needed.

Approval by County Committee

- The State Board of Education (SBE) has waived the requirement that SJUSD voters approve or deny the proposed change of election method. Therefore, if the County Committee approves SJUSD's proposal to change to "by trustee area," SJUSD will change to by trustee area elections beginning with the next SJUSD governing board election on November 8, 2022. Once 2020 Census data is available, SJUSD will be required to review and potentially update its trustee area maps based on the new data. (Ed. Code, § 5019.5)
- 2. Normally, school district voters approve or deny a proposal to increase or decrease the number of governing board members. (Ed. Code, § 5020(a).) However, SJUSD has asked SBE to waive this election requirement to avoid the costs associated with an election and to ensure implementation of the board member increase for the November 2022 election. (See SJUSD Resolution No. 3063, pp. VI.A.36.-38.) If SBE approves SJUSD's election waiver request, the County Committee's decision will be final, and SJUSD's governing board will increase from five to seven. If SBE denies the waiver request, then an election will be called on this issue and the voters will decide the issue no later than the November 2022 election. (Ed. Code, § 5020(a).)¹

¹ When the number of board seats is increased from five to seven, the two additional members are normally appointed by the governing board, and these appointed members serve until the first Friday in December of the next or succeeding odd-numbered year. (Ed. Code, § 5022.) SJUSD's will also ask SBE to waive this requirement so, instead of appointing two new board members whose terms would expire in odd-numbered, non-election years, both seats would be elected by the district's voters in November 2022. If SBE denies this waiver, SJUSD may either make appointments for the vacant seats or potentially call a special election to fill them.

3. SJUSD board members are elected in even-numbered years and serve staggered four-year terms. The next election for the two SJUSD board members residing in proposed Trustee Areas 3 and 5 is scheduled for November 2022. The election for the remaining three board members (two residing in proposed Area 2, and one residing in proposed Area 4) is scheduled for November 2024.² If the County Committee approves SJUSD's proposal (1) SJUSD would maintain the same election sequence for the board members that currently inhabit Trustee Areas 2, 3, 4, and 5, and (2) the County Committee will determine the sequence of elections "by lot" for currently uninhabited Trustee Areas 1, 6 and 7. (Ed. Code, § 5021(a).)

Denial by County Committee

- 1. If the County Committee denies SJUSD's current proposal, SJUSD could conduct further public hearing(s) to consider and adopt an alternative plan and submit a revised proposal or take no further action and maintain the status quo.
- 2. If the County Committee denies SJUSD's proposal to change to by trustee area elections and/or does not act on a new proposal submitted under Education Code section 5019 before the Sacramento County Registrar's deadline (February 2, 2022), SJUSD's election method will remain as it is now for the November 2022 election, with five governing board members elected by the registered voters of the entire school district ("at-large elections").

SUPERINTENDENT'S RECOMMENDATION:

The County Superintendent of Schools recommends that the Sacramento County Committee on School District Organization hold a public hearing and approve or deny SJUSD's proposal.

 $^{^2}$ When trustee areas are established, any affected incumbent board member serves out his or her term of office and succeeding board members are nominated and elected in accordance with the new election method. (Ed. Code, § 5021(a).)

SACRAMENTO COUNTY COMMITTEE ON SCHOOL DISTRICT ORGANIZATION P.O. Box 269003, Sacramento, CA 95826-9003

PLEASE POST

NOTICE OF PUBLIC HEARING

A public hearing will be held by the Sacramento County Committee on School District Organization (County Committee) to receive public comment and input from the community regarding the San Juan Unified School District's (SJUSD) proposal to change the number and method of electing governing board members and establish the sequence of elections. Currently, five SJUSD governing board members are elected by the registered voters of the entire school district ("at-large elections"). SJUSD proposes to increase the number of governing board members from five to seven, change its election method so that one governing board member residing in each trustee area will be elected by the registered voters in that trustee area ("by trustee area elections"), and establish the sequence of elections. At the conclusion of the public hearing, the County Committee may take action to approve or disapprove SJUSD's proposal.

The public hearing is scheduled as follows:

DATE	TIME	LOCATION
Thursday, August 5, 2021	6:30 p.m . or thereafter	Board Room San Juan Unified School District 3738 Walnut Avenue Carmichael, CA

Alternatively, the public hearing may be viewed via Zoom as follows:

<u>Zoom Video Conference</u>: To view the meeting from a computer, tablet, or smart phone, go to: <u>https://scoe.zoom.us/j/93706848397</u>

To listen by telephone:

Primary Number: (669) 900-6833 Secondary Number: (346) 248-7799 Enter the Meeting ID: 937 0684 8397

<u>Public Comment</u>: Members of the public may appear in person at 3738 Walnut Avenue, Carmichael, California to provide public comment, or may submit written public comment through a Google form at https://bit.ly/8-5-21-county-committee. Written comments received before 6:00 p.m. on August 5, 2021 will be read during the meeting at appropriate times.

Persons who require reasonable accommodation or modification to observe and/or offer public comment are asked to contact the Superintendent's Office at (916) 228-2410 or wwatson@scoe.net at least 48 hours before the meeting.

Materials subject to the public hearing are available at the Sacramento County Office of Education website at <u>www.scoe.net/divisions/board/cocom/</u>. For more information, please call (916) 228-2410.

ATTACHMENT 1 San Juan USD Proposal and Supporting Materials



San Juan Unified School District Kent Kern, Superintendent of Schools 3738 Walnut Avenue, Carmichael, California 95608 P.O. Box 477, Carmichael, California 95609-0477 Telephone (916) 971-7104; FAX (916) 971-7070 Web: www.sanjuan.edu

> Board of Education Paula Villescaz, President Michael McKibbin, Ed.D., Vice President Zima Creason, Clerk Pam Costa, Member Saul Hernandez, Member

July 28, 2021

Via Hand Delivery (10474 Mather Boulevard Mather, CA 95655) and Electronic Mail (<u>tstinson@scoe.net</u>)

Teresa Stinson General Counsel Sacramento County Committee on School District Organization P.O. Box 269003 Sacramento, CA 95826

Re: <u>Proposal to County Committee on School District Organization</u>

Dear Ms. Stinson:

I am writing today on behalf of the San Juan Unified School District ("District"), to respectfully submit the District Board of Education's proposal to adopt by-trustee area elections and increase board membership from five to seven members, for approval by the Sacramento County Committee on School District Organization ("County Committee").

The Board of Education ("board") is currently elected under an "at-large" election system, where trustees are elected by voters of the entire District. Upon consideration of the California Voting Rights Act ("CVRA"), on March 10, 2020, the board adopted Resolution No. 2982, declaring its intent to transition from at-large to by-trustee area elections, where each board member must reside within the designated trustee area boundary, and is elected only by voters in that trustee area.

In early 2020, Governor Newsom issued Executive Orders N-34-20 (March 20, 2020) and N-48-20 (April 9, 2020) in response to the COVID-19 pandemic, "tolling" the timelines related to the District's transition from at-large to by-trustee area elections. Due to the Governor's Executive Orders, the District's transition from at-large to by-trustee area board elections was placed on hold. On June 11, 2021, Governor Newsom issued Executive Order N-08-21, lifting the "tolling" on the timelines related to the District's transition from at-large to by-trustee area board elections, effective July 1, 2021. As a result, the District immediately resumed the transition process.

On July 27, 2021, after five public hearings on the proposed transition, the board adopted Resolution No. 3065, initiating the following proposal to the County Committee for approval:

VI.A.8.

- 1. The San Juan Unified School District Board of Education will transition to bytrustee area elections, implementing the trustee area boundaries identified in the map designated "Seven Trustee Areas - Conceptual Scenario 3."
- 2. The San Juan Unified School District Board of Education will increase from five board members to seven members commencing with the November 2022, election, such that:
 - a. the two new seats on the board will be elected at the November 2022, regularly scheduled board elections, and
 - b. the terms of the two new seats on the board will begin on the second Friday in December after the 2022, election in accordance with Education Code section 5017.
- 3. The San Juan Unified School District Board of Education elections will be sequenced according to the following schedule:
 - a. Trustee areas $\underline{3}$ and $\underline{5}$ will be scheduled for election in 2022;
 - b. Trustee areas $\underline{2}$ and $\underline{4}$ will be scheduled for election in 2024; and
 - c. The three vacant trustee areas (Areas <u>1</u>, <u>6</u>, and <u>7</u>) shall be scheduled for election by the County Committee "by lot" in accordance with Education Code section 5021, such that two trustee areas shall be drawn by lot for election in 2022, and one trustee area shall be drawn by lot for election in 2024.

As indicated in Resolution 3065, in initiating this proposal, the board took all necessary steps to comply with the appropriate procedures and policies of law and conducted extensive public outreach.

Education Code sections 5019 and 5030 authorize the County Committee to approve the board's proposed change from at-large to by-trustee area elections and approve an increase in board membership from five to seven members. When such a proposal is made, the County Committee shall call and conduct at least one public hearing within the District making the proposal on the matter, and at the conclusion of the hearing, shall approve or disapprove the proposal. (Education Code section 5019, subd. (c)(2).)

In preparation for the County Committee meeting, currently scheduled for August 5, 2021, I would like to present the District's proposal to adopt by-trustee area elections and increase board membership from five to seven members. As part of this proposal, please find the following documents enclosed with this letter:

Teresa Stinson Sacramento County Committee on School District Organization July 28, 2021 Page 3

- Resolution No. 3065: Initiating a Proposal to the Sacramento County Committee on School District Organization for the Adoption of By-Trustee Area Elections and Increase in Board Membership from Five to Seven Members. (Exhibit "1")
- The trustee area map selected by the board at the July 27, 2021, board meeting ("Seven Trustee Areas-Conceptual Scenario 3"). (Exhibit "2")
- The election sequencing schedule selected by the board at the July 27, 2021 board meeting. (Exhibit "3")
- Resolution No. 3063: Authorizing the District to Seek a Waiver from the State Board of Education Regarding an Increase in Board Membership from Five to Seven Members. (Exhibit "4")
- A packet detailing the District's community outreach efforts during the hearing process. (Exhibit "5")

Please let me know if you or the County Committee needs any additional information, or if you would like to set up a time with me and/or Linda Simlick, General Counsel, to further discuss the District's proposal. We look forward to working with you, as we complete this exciting process.

Sincerely.

Kent Kern, Superintendent San Juan Unified School District Enc.

c: Michael Smith, Esq., Lozano Smith Domenic Spinelli, Esq, Spinelli, Donald, Nott

Exhibits

- 1. Resolution No. 3065: Initiating a Proposal to the Sacramento County Committee on School District Organization for the Adoption of By Trustee Area Elections and Increase in Board Membership from Five to Seven Members
- 2. July 27, 2021, Adopted Trustee-area Map
- 3. July 27, 2021, Adopted Election Sequencing Schedule
- 4. Resolution No. 3063: Authorizing the District to Seek a Waiver from the State Board of Education Regarding an Increase in Board Membership from Five to Seven Members
- 5. Community Outreach Packet

VI.A.10.

Exhibit 1

SAN JUAN UNIFIED SCHOOL DISTRICT Resolution No. 3065

RESOLUTION INITIATING A PROPOSAL TO THE SACRAMENTO COUNTY COMMITTEE ON SCHOOL DISTRICT ORGANIZATION FOR THE ADOPTION OF BY-TRUSTEE AREA ELECTIONS AND INCREASE IN BOARD MEMBERSHIP FROM FIVE TO SEVEN MEMBERS (SEVEN TRUSTEE AREAS)

WHEREAS, the Board of Education ("board") of the San Juan Unified School District ("district") is elected "at-large," meaning that each trustee is elected by voters of the entire district;

WHEREAS, on March 10, 2020, the board adopted Resolution No. 2982, declaring its intent to transition from at-large to by-trustee area board elections, where each trustee must reside within a designated trustee area boundary, and is elected only by the voters in that trustee area (Exhibit A);

WHEREAS, pursuant to Elections Code section 10010 and other applicable provisions of law, the board held a public hearing on March 31, 2020, to gather public input regarding potential trustee area boundaries;

WHEREAS, in response to the COVID-19 pandemic, Governor Newsom issued Executive Orders N-34-20 and N-48-20, "tolling" the timelines related to the district's transition from at-large to by-trustee area elections;

WHEREAS, due to the Governor's Executive Orders, the district's transition from at-large to by-trustee area board elections was placed on hold, pursuant to Resolution No. 2991 (Exhibit B);

WHEREAS, on June 11, 2021, Governor Newsom issued Executive Order N-08-21, lifting the "tolling" on the timelines related to the district's transition from at-large to by-trustee area board elections effective after June 30, 2021;

WHEREAS, on July 1, 2021, the board held a second public hearing to gather community input regarding potential trustee area boundaries, and adopted Resolution No. 3059, identifying the criteria that the demographer would consider in developing trustee area boundaries (Exhibit C);

WHEREAS, on July 6, 2021, the board published eight trustee area maps along with potential options for sequencing of elections. Four of the eight maps included five (5) trustee areas (Five Trustee Areas-Conceptual Scenarios Numbers 1-4) and the remaining four maps included seven (7) trustee areas (Seven Trustee Areas-Conceptual Scenarios 1-4);

WHEREAS, the board held a public hearing on July 13, 2021 to gather community input with regard to the proposed maps and whether the board should expand its composition from five to seven members;

VI.A.12.

WHEREAS, on July 14, 2021, and July 15, 2021, the district held multiple community outreach meetings at Dyer-Kelly Elementary School, Greer Elementary School, Mira Loma High School, Mesa Verde High School, Casa Roble High School, the district office (3738 Walnut Avenue, Carmichael), and online twice via Zoom, to allow members of the community to review the eight (8) proposed maps and provide additional feedback. Community members participated in the meetings and provided feedback in person at the locations identified, feedback via the Zoom online meetings, and feedback via Jamboards. Input received from the community was posted on the district's website. The community meetings were advertised throughout the district via flyers, emails, and telephone calls, and on the district's website, where the information was provided in the languages of English, Spanish, Arabic, Farsi-Dari, Pashto, Russian, and Ukrainian;

WHEREAS, in response to community input about Citrus Heights and the North Highlands portion of Arden-Arcade, the district's demographer developed a ninth map, designated as Seven Trustee Areas-Conceptual Scenario No. 5;

WHEREAS, on July 20, 2021, the district published the map designated as Seven Trustee Areas-Conceptual Scenario No. 5, and additional potential election sequencing options for each of the nine potential trustee area maps;

WHEREAS, the board held a public hearing on July 27, 2021 to gather additional community input;

WHEREAS, throughout this process, the district conducted expansive outreach to the community, including publishing notices in the Sacramento Bee, holding community outreach meetings, and providing translation services into Spanish, Arabic, Farsi-Dari, Pashto, Russian, and Ukrainian;

WHEREAS, Education Code sections 5019, 5030 and other applicable provisions of law authorize the Sacramento County Committee on School District Organization ("County Committee"), upon application from a school district's governing board, to change the method of election in a school district under its jurisdiction;

WHEREAS, Education Code section 5020 requires the County Committee's resolution approving the change to by-trustee area elections be submitted to the electorate for its approval;

WHEREAS, Education Code section 5019 authorizes the County Committee upon application from a school district's governing board, to increase board membership from five to seven members;

WHEREAS, Education Code section 5020 requires the County Committee's resolution approving the increase in board membership to be submitted to the electorate for its approval;

WHEREAS, Education Code sections 33050-33053 authorize the State Board of Education to waive the voter approval requirement, which could reduce the costs associated with the proposed change to trustee area elections and ensure timely implementation;

WHEREAS, on March 10, 2020, the board adopted Resolution No. 2983, authorizing the superintendent to seek a waiver of the election requirement of Education Code section 5020 from the State Board of Education (Exhibit D);

WHEREAS, during its May 2020 meeting, the State Board of Education granted the district's waiver request, therefore waiving the election requirement related to the board's transition to by-trustee area elections; and

WHEREAS, in an abundance of caution, the board will consider seeking an additional waiver from the State Board of Education to waive the election requirement related to an increase in board membership, as well as portions of other Education Code sections related to the increase in board membership to ensure timely implementation for the November 2022, election.

NOW, THEREFORE, BE IT RESOLVED, after a public hearing on the matter, the Board of Education of the San Juan Unified School District hereby resolves as follows:

- 1. The above recitals are correct and true.
- 2. The board hereby approves, and recommends that the County Committee approve, the adoption of by-trustee area elections and the trustee area map set forth in **Exhibit E**, which has been designated as Seven Trustee Areas-Conceptual Scenario # <u>3</u>.
- 3. The board hereby approves, and recommends that the County Committee approve, an increase in district board membership from five to seven members commencing with the November 2022 election, such that: (A) the two new seats on the board will be elected at the November 2022 regularly scheduled board elections, and (2) the terms of the two new seats on the board will begin on the second Friday in December after the 2022 election in accordance with Education Code section 5017. Therefore, the board will remain at five members until the second Friday in December (December 9, 2022) after the 2022 election, at which time the board will be comprised of seven members.
- 4. The board hereby approves, and recommends that the County Committee approve, the following sequencing of elections:
 - a. If Seven Trustee Areas-Conceptual Scenario 2 is selected:
 - i. Upon giving special consideration to the purposes of the California Voting Rights Act, and after taking into account the preferences expressed by members of the district, the board hereby proposes that:
 - 1. Trustee areas _____, ____, and _____ be scheduled for election in 2022; and
 - 2. Trustee areas _____ and _____, be scheduled for election in 2024; and

- 3. The two vacant trustee areas and _______ shall be scheduled for election by the County Committee "by lot" in accordance with Education Code section 5021, such that one trustee areas shall be drawn by lot for election in 2022, and one trustee area shall be drawn by lot for election in 2024.
- b. If Seven Trustee Areas-Conceptual Scenario 1, 3, 4, or 5 is selected:
 - i. Upon giving special consideration to the purposes of the California Voting Rights Act, and after taking into account the preferences expressed by members of the district, the board hereby proposes that:
 - 1. Trustee areas 3 and 5 be scheduled for election in 2022; and
 - 2. Trustee areas 2 and 4, be scheduled for election in 2024; and
 - 3. The three vacant trustee areas <u>1</u>, <u>6</u>, and <u>7</u> shall be scheduled for election by the County Committee "by lot" in accordance with Education Code section 5021, such that two trustee areas shall be drawn by lot for election in 2022, and one trustee area shall be drawn by lot for election in 2024.
- 5. The district superintendent or designee is hereby authorized and directed to send a copy of this Resolution to the County Committee, and to work with the County Committee, the County Clerk-Recorder's Office, the California Department of Education, and the State Board of Education, to conduct any acts necessary to effectuate the purposes of this Resolution and to ensure that by-trustee area elections and the increase from five to seven board members can be implemented in the election cycles scheduled in 2022 and 2024.

PASSED AND ADOPTED by the Board of Education of the San Juan Unified School District, at a special meeting of the Board of Education held July 27, 2021, by the following vote:

AYES:	5 [Villescaz, McKibbin, Creason, Costa, Hemandez]
NOES:	8
ABSTAIN:	8
ABSENT:	8

I, BOARD CLERK, HEREBY CERTIFY that the foregoing resolution was duly and regularly introduced, passed and adopted by the members of the Board of Education of the San Juan Unified School District, at a public meeting of the board held on July 27, 2021.

las m

July 27, 2021

Zima Creason Clerk San Juan Unified School District

SAN JUAN UNIFIED SCHOOL DISTRICT RESOLUTION #2982

INTENT TO TRANSITION FROM AT-LARGE TO BY-TRUSTEE AREA BOARD ELECTIONS

WHEREAS, the Board of Education ("Board") of the San Juan Unified School District ("District") is clected "at-large," meaning that each Board member is elected by voters of the entire District;

WHEREAS, Board members are elected in even-numbered years and serve staggered, four-year terms, such that the next election for three Board members is scheduled for November 2020, with the remaining two Board members scheduled for election in November 2022;

WHEREAS, the adoption of "by-trustee area" elections will not affect the terms of any Board members serving or elected during this transition, each of whom will serve out his or her full term;

WHEREAS, under the California Voting Rights Act ("CVRA"), at-large elections are impermissible if they result in racially polarized voting. Racially polarized voting is defined as "voting in which there is a difference... in the choice of candidates or other electoral choices that are preferred by voters in a protected class, and in the choice of candidates and electoral choices that are preferred by voters in the rest of the electorate;"

WHEREAS, transitioning from at-large to "by-trustee area" elections, where each Board member must reside within a designated trustee area boundary, and is elected only by the voters in that trustee area, minimizes the potential for litigation against the District under the CVRA;

WHEREAS, the Board understands the importance of fair and accessible elections, greatly values the opinions and voices of all members of the District's community, and desires to increase the ability of candidates to seek elected office;

WHEREAS, while the Board does not believe that its current form of elections violate the CVRA, it does believe that it is in the public's best interest to begin the process to transition from at-large to by-trustee area elections;

WHEREAS, the Board will hold a minimum of two public hearings to seek public input regarding the composition of the trustee areas prior to developing proposed trustee-area boundary maps;

WHEREAS, the Board, with assistance from a demographer, will hold a minimum of two additional public hearings to seek public input on the proposed trustee-area maps developed and on the proposed sequence of elections; WHEREAS, the Board will hold an additional public hearing before adopting a trusteearea map and submitting it to the Sacramento County Committee on School District Organization ("County Committee") for consideration;

WHEREAS, Education Code sections 5019 and 5030 authorize the County Committee, upon application of the Board, to change the method of election of the Board from at-large to bytrustee area;

WHEREAS, if the County Committee approves this request to change the method of electing Board members, Education Code section 5020 requires the County Committee's resolution of approval to be submitted to the electorate for its approval; and

WHEREAS, in the alternative, the District may seek a waiver of this voter approval requirement from the State Board of Education, pursuant to Education Code sections 33050-33053.

THEREFORE, the Board of Education of the San Juan Unified School District hereby resolves as follows:

1. The above recitals are correct and true.

2. This Resolution is passed and adopted pursuant to Elections Code section 10010, subd. (e)(3)(A).

The District shall commence the process of transition to by-trustee area elections, in full compliance with all appropriate procedures and policies provided in law, including but not limited to Education Code sections 5019, 5030, and 33050, *et seq.*, and Elections Code sections 10010 and 14025, *et seq.*, with the intention of completing the process within 90 days of this Resolution's passage.

- 4. Staff is directed to engage a demographer, legal counsel, and any other consultant deemed required to assist in the development of proposed by-trustee area boundaries.
- 5. The District Superintendent/designee is hereby authorized and directed to take any other actions necessary to effectuate the purposes of this resolution.

PASSED AND ADOPTED by the Board of Education of the San Juan Unified School District, at a regular meeting of the Board of Education held March 10, 2020, by the following vote:

Ayes:	5	Villescaz, McKibbin, Creason, Costa, Hernandez]
Noes:	8	
Absent:	R	
Abstain:	×	

I HEREBY CERTIFY that the foregoing resolution was duly and regularly introduced, passed and adopted by the members of the Board of Education of the San Juan Unified School District, at a public meeting of said Board held on March 10, 2020.

· · · · · · · ·

tingen see agt statuten. See Builden Line Builden Line Builden suttera

un et este d'honoù presentet Norde e presentet e un Un de trañs dege arrest Narrest ar ar di formaret

Zima Creason Clerk, Board of Education San Juan Unified School District

J:\WDOCS\00511\029\RES\00716739.DOCX

SAN JUAN UNIFIED SCHOOL DISTRICT Resolution No. 2991

Declaring Intent to Temporarily Postpone Hearings Related to the Board's Transition to By-Trustee Area Elections Until Such Time As Neither State Nor Local Public Health Officials Recommend or Impose Social Distancing Measures

WHEREAS, the Board of Education ("board") of the San Juan Unified School District ("district") is elected "at-large," meaning that each trustee is elected by voters of the entire district;

WHEREAS, on March 10, 2020, the board adopted Resolution #2982, declaring its intent to transition from at-large to by-trustee area board elections;

WHEREAS, on March 13, 2020, Governor Newsom issued Executive Order N-26-20, addressing the possibility of potential school closures as a result of the COVID-19 Pandemic;

WHEREAS, on March 16, 2020, all district schools were closed in response to the COVID-19 Pandemic;

WHEREAS, on March 19, 2020, Governor Newsom issued Executive Order N-33-20, requiring all individuals living in the State of California to stay home or at their place of residence, except in limited circumstances;

1.5.

12.14.15

WHEREAS, on March 19, 2020, the Sacramento County Health Officer directed all individuals living in the county to stay at their place of residence except for essential activities;

.

WHEREAS, on March 20, 2020, Governor Newsom issued Executive Order N-34-20, postponing the public hearing timelines related to the transition from at-large to by-trustee area elections, due to health and safety concerns caused by the COVID-19 Pandemic;

WHEREAS, at a special meeting of the Board of Education, the board held a public hearing on March 31, 2020, telephonically, to gather public input regarding potential trustee area boundaries;

WHEREAS, despite outreach and notice, the district received little public input at the March 31, 2020, meeting, most likely because of the COVID-19 Pandemic;

WHEREAS, on April 9, 2020, Governor Newsom issued Executive Order N-48-20 to clarify his previous Executive Order N-34-20. Specifically, the Governor ordered that both the public hearing and safe harbor timelines associated with a transition from at-large to by-trustee area elections were to be tolled, effective March 20, 2020, until such time as neither state nor local public health officials recommend or impose social distancing measures in the relevant subdivision;

WHEREAS, Governor Newsom explained that holding these public hearings "in the near future—at a time when public health requires that Californians stay home except for essential

VI.**?4**.20.

needs-would threaten public health and safety, and would force Californians to choose between fully participating in their democratic process and safeguarding their own health and safety, as well as the health and safety of their communities;"

WHEREAS, the board remains committed to the process of transitioning from at-large to by-trustee area elections, but agrees with Governor Newsom, that it is not in the best interest of the health and safety of our local communities to hold these hearings right now; and

WHEREAS, continuing the public hearing process at a later date, when social distancing measures have been lifted, will promote greater public participation in the transition process, and minimize risk to the health and safety of our community.

NOW THEREFORE BE IT RESOLVED, the Board of Education of the San Juan Unified School District hereby resolves as follows:

1. The above recitals are correct and true.

2.

. . í

Pursuant to Executive Orders N-34-20 and N-48-20, the board will temporarily postpone the public hearing process related to the board's transition from at-large to trustee area elections, effectively immediately, until such time as neither state nor local public health 1. 1. officials recommend or impose social distancing measures;

- When social distancing measures have been lifted, the superintendent shall recommence 3. the hearing process in the manner provided by law and in accordance with the Governor's Orders, beginning with Pre-Map Hearing Number 2, and the possible adoption of criteria to guide the establishment of trustee-areas, as described in attached Exhibit "A;"
- 4. The superintendent or designee is hereby authorized to take any other actions appropriate to effectuate the purposes of this resolution or the district's goals with respect to the transition to by-trustee area voting.

PASSED AND ADOPTED by the Board of Education of the San Juan Unified School District, at a regular meeting of the Board of Education held April 28, 2020, by the following vote:

AYES:	5	[Villescaz, Mckibbin, Creason, Costa, Hemandez]
NOES:	\$2	
ABSTAIN:	8	
ABSENT:	8	

I HEREBY CERTIFY that the foregoing resolution was duly and regularly introduced, passed and adopted by the members of the Board of Education of the San Juan Unified School District, at a public meeting of the board held on April 28, 2020.

Zima Creason Clerk, Board of Education

SAN JUAN UNIFIED SCHOOL DISTRICT Resolution No. 3059 **CRITERIA FOR DEVELOPING TRUSTEE-AREA BOUNDARIES**

WHEREAS, the Board of Education ("board") of the San Juan Unified School District ("district") is elected "at-large," meaning that each trustee is elected by voters of the entire district: and

WHEREAS, on March 10, 2020, the board adopted Resolution No. 2982, declaring its intent to transition from at-large to by-trustee area board elections; and

WHEREAS, pursuant to Elections Code section 10010(a)(1), the board held a public hearing on March 31, 2020, to gather public input regarding potential trustee area boundaries; and

WHEREAS, due to the COVID-19 pandemic and Governor Newsom's Executive Orders N-34-20 and N-38-20, the District's transition from at-large to by-trustee area board elections was placed on from hold until such time as neither state nor local public health officials recommend or impose social distancing measures due to the COVID-19 pandemic, pursuant to Resolution No. 2991; and

÷ ..

WHEREAS, On June 11, 2021, the Governor executed Executive Order N-08-21, which stated in part: "The following provisions [which include Executive Order N-48-20] shall remain in place and shall have full force and effect through June 30, 2021, upon which time they will and the enumerated paragraphs."; and

> WHEREAS, on July 1, 2021, pursuant to Elections Code section 10010(a)(1), the board held a second public hearing to gather public input regarding potential trustee area boundaries; and

WHEREAS, the Federal Voting Rights Act (42 U.S.C. section 1973) prohibits the use of any voting qualification, or prerequisite to voting, or standard, practice, or procedure, in a manner which results in a denial or abridgement of the right of any citizen of the United States to vote on account of race or color; and

WHEREAS, federal law and the Equal Protection Clause require that each trustee-area be equal in population; however, deviations (less than five percent [5%] greater than or less than the ideal, for a total of ten percent [10%] deviation) are presumptively constitutional under the Equal Protection Clause where required to meet an official criteria; and

WHEREAS, the board has instructed its demographer and district staff to develop draft maps to identify trustee areas that fully comply with legal requirements; and

WHEREAS, the board wishes to provide official criteria for any needed deviations from the general rule of equal population; and

WHEREAS, the board has instructed its demographer to utilize these criteria insofar as practicable, recognizing that not all criteria will carry the same weight in every draft map; and

WHEREAS, the draft maps will be used by the board to study the possible change to trustee area elections, and to inform and solicit further input from the public.

NOW THEREFORE BE IT RESOLVED, the Board of Education of the San Juan Unified School District hereby resolves as follows:

- 1. The above recitals are correct and true.
- 2. The board hereby adopts the following criteria, identified in the attached Exhibit A, to guide the demographer and district staff in the development of draft maps and in relation to any necessary deviations as described above.

PASSED AND ADOPTED by the Board of Education of the San Juan Unified School District, at a special meeting of the Board of Education held July 1, 2021, by the following vote:

AYES: <u>5</u> [Villescaz, McKibbin, Creason, Costa, Harnandez] NOES: <u>8</u> ABSTAIN: <u>8</u> ABSENT: <u>8</u>

• I HEREBY CERTIFY that the foregoing resolution was duly and regularly introduced, passed and adopted by the members of the Board of Education of the San Juan Unified School District, at a public meeting of the board held on July 1, 2021.

-Zima Creason Clerk, Board of Education

Exhibit A

Criteria to Guide the Establishment of Trustee Areas

All items designated below by a shaded-in box shall be included. Criteria numbers 1-3 are legally mandated, and therefore have been automatically shaded-in.

- The boundaries of the trustee areas shall be established so that the trustee areas are at least as nearly equal in population as required by law.
- 2. The boundaries of the trustee areas shall not be gerrymandered in violation of the principles established by the United States Supreme Court in *Shaw v. Reno*, 509 U.S. 630 (1993), and other applicable law.
- 3. The boundaries of the trustee areas shall be established so that the trustee areas do not result in a denial or abridgement of the right of any citizen to vote on account of race or color as provided in Section 2 of the federal Voting Rights Act.
- 4. The boundaries of the trustee areas may be compact, insofar as practicable.
- **5**. The boundaries of the trustee areas may be created to contain contiguous territory, insofar as practicable.

11. 14

....

 $e_{1,2}$

- 6. The boundaries of the trustee areas may observe communities of interest.
- 7. The boundaries of the trustee areas may take into account visible features, such as topography and geography, including mountains, flat land, forest lands, man-made geographical features such as highways and canals, safety considerations, etc., insofar as practicable.
- 8. The boundaries of the trustee areas may consider avoiding pairing two or more incumbents in a single trustee-area, to the extent legally allowable.
- 9. The boundaries of the trustee areas may be adjusted to offset expected future population growth, to the extent legally allowable.
- 10. The boundaries of the trustee areas may comply with such other factors which become known during the redistricting process and are formally adopted by the board.
- 11. The boundaries of the trustee area shall include at least one high school or more.

SAN JUAN UNIFIED SCHOOL DISTRICT RESOLUTION #2983

RESOLUTION AUTHORIZING THE DISTRICT TO SEEK A WAIVER FROM THE STATE BOARD OF EDUCATION REGARDING ELECTORATE APPROVAL OF THE PROPOSED CHANGE FROM AT-LARGE TO BY-TRUSTEE BOARD ELECTIONS

WHEREAS, the Board of Education ("Board") of the San Juan Unified School District ("District") is elected "at-large," meaning that each Board member is elected by voters of the entire District;

WHEREAS, on March 10, 2020, the Board will consider adopting Resolution #2982, declaring its intent to transition from at-large to by-trustee area Board elections;

WHEREAS, pursuant to Elections Code section 10010, subdivision (a)(1), the Board will hold two public hearings to gather public input regarding potential trustee-area boundaries;

WHEREAS, the District, with assistance from a demographer, will hold a minimum of two additional public hearings to seek public input on the proposed trustee area maps developed and on the proposed sequence of elections;

WHEREAS, the District will hold an additional public hearing before adopting a trusteearea map and submitting it to the Sacramento County Committee on School District Organization ("County Committee") for consideration;

WHEREAS, Education Code sections 5019 and 5030 authorize the County Committee, upon application of the District Board, to change the method of election of the Board from atlarge to by-trustee area;

WHEREAS, if the County Committee approves this request to change the method of electing Board members, Education Code section 5020 requires the County Committee's resolution of approval to be submitted to the electorate for its approval;

WHEREAS, an election to approve the change in voting methods will result in a cost to the District, and Education Code sections 33050-33053 authorize the State Board of Education to waive this voter approval requirement, which could reduce the cost and expedite the timeline for implementation of the by-trustee area elections;

WHEREAS, in light of the above, the Board wishes to request that the State Board of Education waive the election requirement set forth in the Education Code;

WHEREAS, on March 10, 2020, the Board held a public hearing on the proposed waiver application to solicit input from the public and the District's stakeholders;

WHEREAS, the District properly posted a timely notice of the public hearing in the Sacramento Bee and at various sites within the District; and

WHEREAS, the District complied with the notice and consulting requirements set forth in Education Code sections 33050, et seq.

THEREFORE, the Board of Education of the San Juan Unified School District hereby resolves as follows:

- The Board hereby authorizes the Superintendent/designee to seek a full waiver of 1. Education Code section 5020, and partial waivers of Education Code sections 5019, 5021, and 5030 to effectuate the District's goal of moving to a by-trustee area elections system without electorate approval.
- 2. The District Superintendent/designee is hereby authorized and directed to take any other actions necessary to effectuate the purposes of this resolution.

PASSED AND ADOPTED by the Board of Education of the San Juan Unified School District, at a regular meeting of the Board of Education held March 10, 2020, by the following vote:

Ayes:	<u> </u>	lescaz, McKibl	bin, Creason,	costa,	Hernar	dez]	•
Noes:	<u>x</u>	· · ·	-			•	
Absent:	8						
Abstain:	<u>x</u>					·	

I HEREBY CERTIFY that the foregoing resolution was duly and regularly introduced, passed and adopted by the members of the Board of Education of the San Juan Unified School District, at a public meeting of said Board held on March 10, 2020.

1.1.1

. .

Zima Creason Clerk, Board of Education San Juan Unified School District

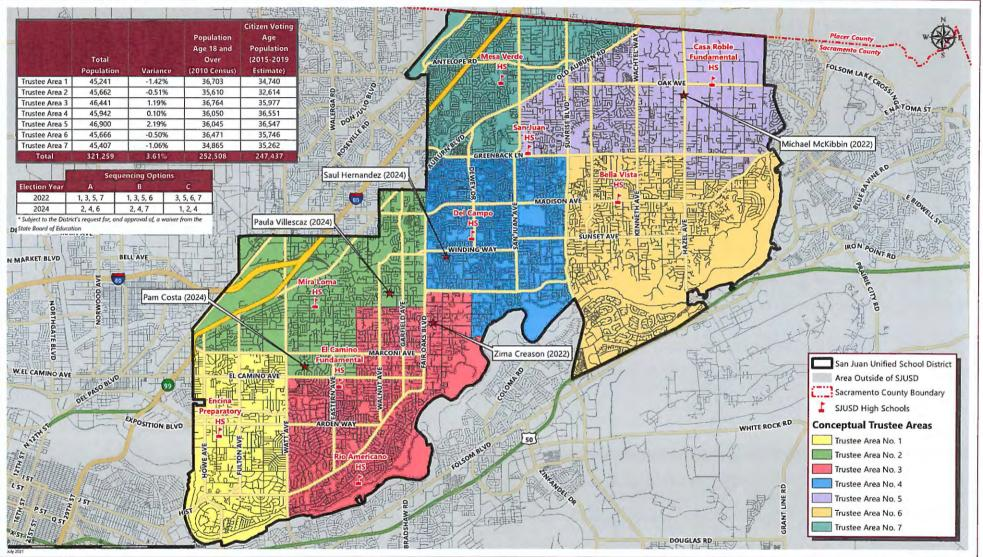
J:\WDOCS\00511\029\RES\00716740.DOCX



31 VI.A.27.

SEVEN TRUSTEE AREAS - CONCEPTUAL SCENARIO 3

SAN JUAN UNIFIED SCHOOL DISTRICT





SAN JUAN UNIFIED SCHOOL DISTRICT SEVEN TRUSTEE AREAS - CONCEPTUAL SCENARIO 3

	Total Population (2010 Census)							
	Trustee Area 1	Trustee Area 2	Trustee Area 3	Trustee Area 4	Trustee Area 5	Trustee Area 6	Trustee Area 7	Variance
Population	45,241	45,662	46,441	45,942	46,900	45,666	45,407	
Population Variance	-653	-232	547	48	1,006	-228	-487	
Population variance	-1,42%	-0.51%	1.19%	0.10%	2.19%	-0.50%	-1.06%	3.61%
1 the sector direction	10,107	7,292	4,873	5,670	6,421	4,585	6,984	
Hispanic/Latino	22.34%	15.97%	10.49%	12.34%	13.69%	10.04%	15.38%	
White	24,588	30,521	35,329	34,839	35,925	35,585	33,499	
white	54.35%	66.84%	76.07%	75.83%	76.60%	77.92%	73.77%	
Black/	4,723	3,278	1,869	1,562	1,047	849	1,279	
African American	10.44%	7.18%	4.02%	3.40%	2.23%	1.85%	2.82%	
American Indian/	264	337	260	299	294	240	269	
Alaska Native	0.58%	0.74%	0.56%	0.65%	0.63%	0.53%	0.59%	
Refere	3,168	2,050	2,301	1,529	1,458	2,734	1,469	
Asian	7.00%	4.49%	4.95%	3.33%	3.11%	5.99%	3.24%	
Native Hawaiian/	275	265	127	160	159	89	181	
Other Pacific Islander	0.61%	0.58%	0.27%	0.35%	0.34%	0.19%	0.40%	
Other	108	104	91	104	68	80	52	
Other	0.24%	0.23%	0.20%	0.23%	0.14%	0.18%	0.11%	
Tous as Mans Davas	2,008	1,815	1,591	1,779	1,528	1,504	1,674	
Two or More Races	4.44%	3.97%	3.43%	3.87%	3.26%	3.29%	3.69%	

			Total Population	(2020 Geolytics	Estimate)			
	Trustee Area 1	Trustee Area 2	Trustee Area 3	Trustee Area 4	Trustee Area 5	Trustee Area 6	Trustee Area 7	Variance
Population	49,296	47,214	46,230	46,829	49,618	45,716	46,923	
Decidebles Marianes	1,892	-190	-1,174	-575	2,214	-1,688	-481	
Population Variance	3.99%	-0.40%	-2.48%	-1.21%	4.67%	-3.56%	-1.01%	8.23%

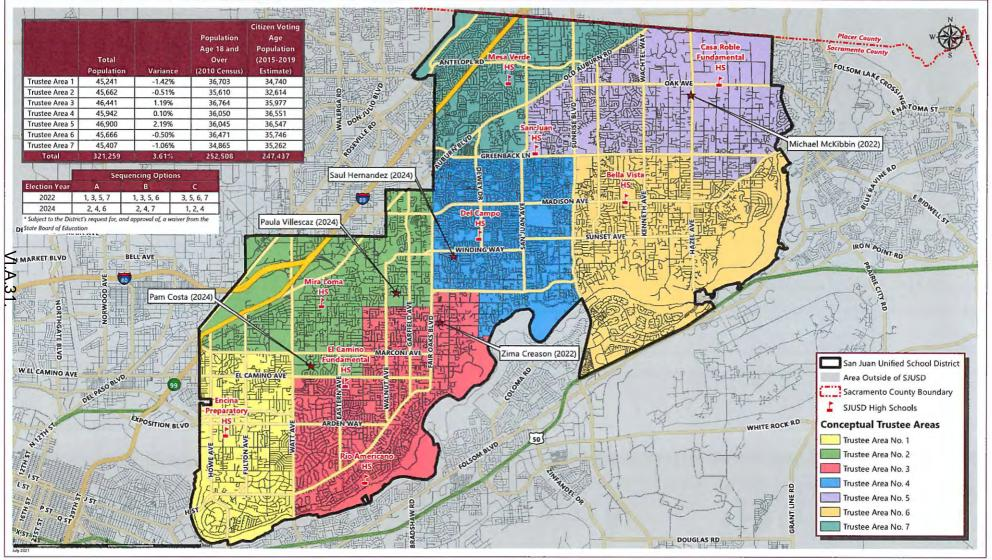
	Population 18 and Over (2010 Census)						
	Trustee Area 1	Trustee Area 2	Trustee Area 3	Trustee Area 4	Trustee Area 5	Trustee Area 6	Trustee Area 7
Population	36,703	35,610	36,764	36,050	36,045	36,471	34,865
Population Variance	630	-463	691	-23	-28	398	-1,208
Population variance	1.75%	-1.28%	1.92%	-0.06%	-0.08%	1.10%	-3.35%
1 Constant official	6,878	4,681	3,157	3,638	4,112	3,043	4,444
Hispanic/Latino	18.74%	13,15%	8.59%	10.09%	11,41%	8.34%	12.75%
White	21,731	25,311	29,129	28,585	28,651	29,386	26,889
vynite	59.21%	71.08%	79.23%	79.29%	79.49%	80.57%	77.12%
Black/	3,558	2,371	1,381	1,135	741	676	973
African American	9.69%	6.66%	3.76%	3.15%	2.06%	1.85%	2.79%
American Indian/	214	278	196	233	237	194	215
Alaska Native	0.58%	0.78%	0.53%	0.65%	0.66%	0.53%	0.62%
Asian	2,772	1,654	1,852	1,289	1,254	2,162	1,198
Asian	7.55%	4.64%	5.04%	3.58%	3.48%	5.93%	3.44%
Native Hawaiian/	214	197	98	125	120	73	150
Other Pacific Islander	0.58%	0.55%	0.27%	0.35%	0.33%	0.20%	0.43%
Other	81	73	73	75	40	55	31
Other	0.22%	0.20%	0.20%	0.21%	0.11%	0.15%	0.09%
Two or Mana Dages	1,255	1,045	878	970	890	882	965
Two or More Races	3.42%	2.93%	2.39%	2.69%	2.47%	2.42%	2.77%

		Citizen	s by Voting Age I	Population Estim	ate (2015-2019)		
	Trustee Area 1	Trustee Area 2	Trustee Area 3	Trustee Area 4	Trustee Area 5	Trustee Area 6	Trustee Area 7
Population	34,740	32,614	35,977	36,551	36,547	35,746	35,262
5 . 1.2 . H. T.	-608	-2,734	629	1,203	1,199	398	-86
Population Variance	-1.72%	-7.73%	1.78%	3.40%	3.39%	1.13%	-0.24%
I Personal and a star	6,416	4,471	3,536	4,242	4,513	3,332	4,755
Hispanic/Latino	18.47%	13.71%	9.83%	11.61%	12.35%	9.32%	13.48%
1441.**	19,695	22,205	27,252	28,328	27,656	27,868	27,228
White	56.69%	68.08%	75.75%	77.50%	75.67%	77.96%	77.22%
Black/	4,418	2,708	1,910	1,183	1,278	953	825
African American	12.72%	8.30%	5.31%	3.24%	3.50%	2.67%	2.34%
American Indian/	117	258	93	43	253	142	145
Alaska Native	0.34%	0.79%	0.26%	0.12%	0.69%	0.40%	0.41%
	2,768	1,718	1,850	1,472	1,189	2,059	1,226
Asian	7.97%	5.27%	5.14%	4.03%	3.25%	5.76%	3.48%
Native Hawaiian/	50	85	183	35	25	35	73
Other Pacific Islander	0.14%	0.26%	0.51%	0.10%	0.07%	0.10%	0.21%
Other.	0	0	0	0	0	1	2
Other	0.00%	0.00%	0.00%	0.00%	0.00%	0.00%	0.01%
Two or More Races	1,276	1,169	1,153	1,248	1,633	1,357	1,010
two or midre Races	3.67%	3.58%	3.20%	3.41%	4.47%	3.80%	2.86%

Exhibit 2

SAN JUAN UNIFIED SCHOOL DISTRICT

SEVEN TRUSTEE AREAS - CONCEPTUAL SCENARIO 3





SAN JUAN UNIFIED SCHOOL DISTRICT

SEVEN TRUSTEE AREAS - CONCEPTUAL SCENARIO 3

Total Population (2010 Census)								
	Trustee Area 1	Trustee Area 2	Trustee Area 3	Trustee Area 4	Trustee Area 5	Trustee Area 6	Trustee Area 7	Variance
Population	45,241	45,662	46,441	45,942	46,900	45,666	45,407	
Population Variance	-653	-232	547	48	1,006	-228	-487	
ropulation variance	-1,42%	-0.51%	1.19%	0.10%	2.19%	-0.50%	-1.06%	3.61%
Hispanic/Latino	10,107	7,292	4,873	5,670	6,421	4,585	6,984	
rispanic/Launo	22.34%	15.97%	10.49%	12.34%	13.69%	10.04%	15.38%	
White	24,588	30,521	35,329	34,839	35,925	35,585	33,499	
AAUITS	54.35%	66.84%	76.07%	75.83%	76.60%	77.92%	73.77%	
Black/	4,723	3,278	1,869	1,562	1,047	849	1,279	
African American	10.44%	7.18%	4.02%	3.40%	2.23%	1.86%	2.82%	
American Indian/	264	337	260	299	294	240	269	
Alaska Native	0.58%	0.74%	0.56%	0.65%	0.63%	0.53%	0.59%	
	3,168	2,050	2,301	1,529	1,458	2,734	1,469	
Asian	7.00%	4.49%	4.95%	3.33%	3.11%	5.99%	3.24%	
Native Hawaiian/	275	265	127	160	159	89	181	
Other Pacific Islander	0.61%	0.58%	0.27%	0.35%	0.34%	0.19%	0.40%	
Others	108	104	91	104	68	80	52	
Other	0.24%	0.23%	0.20%	0.23%	0.14%	0.18%	0.11%	
	2,008	1,815	1,591	1,779	1,528	1,504	1,674	
Two or More Races	4.44%	3.97%	3.43%	3.87%	3.26%	3.29%	3.69%	

Total Population (2020 Geolytics Estimate)								
	Trustee Area 1	Trustee Area 2	Trustee Area 3	Trustee Area 4	Trustee Area 5	Trustee Area 6	Trustee Area 7	Variance
Population	49,296	47,214	46,230	46,829	49,618	45,716	46,923	
Demulation Visionen	1,892	-190	-1,174	-575	2,214	-1,688	-481	
Population Variance	3.99%	-0.40%	-2.48%	-1.21%	4.67%	-3.56%	-1.01%	8.23%

			Population 18	and Over (2010 C	ensus)		
	Trustee Area 1	Trustee Area 2	Trustee Area 3	Trustee Area 4	Trustee Area 5	Trustee Area 6	Trustee Area 7
Population	36,703	35,610	36,764	36,050	36,045	36,471	34,865
Denulation Mailance	630	-463	691	-23	-28	398	-1,208
Population Variance	1.75%	-1.28%	1.92%	-0.05%	-0.08%	1,10%	-3.35%
Hispanic/Latino	6,878	4,681	3,157	3,638	4,112	3,043	4,444
Hispanic/Latino	18.74%	13.15%	8.59%	10.09%	11.41%	8.34%	12.75%
White	21,731	25,311	29,129	28,585	28,651	29,386	26,889
white	59.21%	71.08%	79.23%	79.29%	79.49%	80,57%	77.12%
Black/	3,558	2,371	1,381	1,135	741	676	973
African American	9.69%	6.66%	3.76%	3.15%	2.06%	1.85%	2.79%
American Indian/	214	278	196	233	237	194	215
Alaska Native	0.58%	0.78%	0.53%	0.65%	0.66%	0.53%	0.62%
Asian	2,772	1,654	1,852	1,289	1,254	2,162	1,198
Asian	7.55%	4.64%	5.04%	3.58%	3.48%	5.93%	3.44%
Native Hawaiian/	214	197	98	125	120	73	150
Other Pacific Islander	0.58%	0.55%	0.27%	0.35%	0.33%	0.20%	0.43%
Other	81	73	73	75	40	55	31
Uner	0.22%	0.20%	0.20%	0.21%	0.11%	0.15%	0.09%
Turn an Mana Danas	1,255	1,045	878	970	890	882	965
Two or More Races	3.42%	2.93%	2.39%	2.69%	2.47%	2.42%	2.77%

Citizens by Voting Age Population Estimate (2015-2019)							
	Trustee Area 1	Trustee Area 2	Trustee Area 3	Trustee Area 4	Trustee Area 5	Trustee Area 6	Trustee Area 7
Population	34,740	32,614	35,977	36,551	36,547	35,746	35,262
B	-608	-2,734	629	1,203	1,199	398	-86
Population Variance	-1.72%	-7.73%	1.78%	3,40%	3.39%	1.13%	-0.24%
1. Conservation of the second	6,416	4,471	3,536	4,242	4,513	3,332	4,755
Hispanic/Latino	18.47%	13.71%	9.83%	11.61%	12.35%	9.32%	13.48%
330.34	19,695	22,205	27,252	28,328	27,656	27,868	27,228
White	56.69%	68.08%	75.75%	77.50%	75.67%	77,96%	77.22%
Black/	4,418	2,708	1,910	1,183	1,278	953	825
African American	12.72%	8.30%	5.31%	3.24%	3.50%	2.67%	2.34%
American Indian/	117	258	93	43	253	142	145
Alaska Native	0.34%	0.79%	0.26%	0.12%	0.69%	0.40%	0.41%
A.1	2,768	1,718	1,850	1,472	1,189	2,059	1,226
Asian	7.97%	5.27%	5.14%	4.03%	3.25%	5.76%	3.48%
Native Hawaiian/	50	85	183	35	25	35	73
Other Pacific Islander	0.14%	0.26%	0.51%	0.10%	0.07%	0.10%	0.21%
21	0	0	0	0	0	1	2
Other	0.00%	0.00%	0.00%	0.00%	0.00%	0.00%	0.01%
Turn an Marry Dames	1,276	1,169	1,153	1,248	1,633	1,357	1,010
Two or More Races	3.67%	3.58%	3.20%	3.41%	4.47%	3.80%	2.86%

Exhibit 3

VI.A.33.

POTENTIAL ELECTION SEQUENCING SCHEDULES

FIVE AND SEVEN TRUSTEE AREA MAPS

Seven Trustee Areas Conceptual Scenario	A.	 2022 election Area 3, Area 5, Two of areas 1, 6, or 7 (by lots)
#3		2024 election
		• Area 2,
		• Area 4,
		• One of area 1, 6, or 7 (by lots)

Exhibit 4

1

SAN JUAN UNIFIED SCHOOL DISTRICT Resolution No. 3063

RESOLUTION AUTHORIZING THE DISTRICT TO SEEK A WAIVER FROM THE STATE BOARD OF EDUCATION REGARDING AN INCREASE IN BOARD MEMBERSHIP FROM FIVE TO SEVEN MEMBERS

WHEREAS, the Board of Education ("board") of the San Juan Unified School District ("district") is elected "at-large," meaning that each board member is elected by voters of the entire district;

WHEREAS, on July 27, 2021, the board will consider adopting Resolution No. 3065, initiating a proposal to the Sacramento County Committee on School District organization ("County Committee") to: (1) adopt by-trustee area elections, where each trustee must reside within a designated trustee area boundary, and is elected only by the voters in that trustee area, and (2) increase board membership from five to seven members;

WHEREAS, the Education Code authorizes the County Committee, upon application from a school district's governing board, to change the method of election in a school district under its jurisdiction, and increase board membership from five to seven members;

WHEREAS, Education Code section 5020 requires the County Committee's resolution approving the change to by-trustee area elections be submitted to the electorate for its approval;

WHEREAS, on March 10, 2020, the board adopted Resolution No. 2983, authorizing the superintendent to seek a waiver of the Education Code section 5020's election requirement from the State Board of Education;

WHEREAS, in May 2020, the State Board of Education granted the district's waiver request, thereby waiving the election requirement related to the board's transition to by-trustee area elections;

WHEREAS, Education Code section 5020 similarly requires the County Committee's resolution approving the increase in board membership to be submitted to the electorate for its approval;

WHEREAS, an election to approve the increase in board membership will result in a cost to the district, and Education Code sections 33050-33053 authorize the State Board of Education to waive this voter approval requirement;

WHEREAS, when a governing board increases from five to seven members, Education Code section 5022 requires the board to appoint the two new members "with the term of one of those two additional appointees being designated to expire on the first Friday in December of the next succeeding odd-numbered year and the term of the other appointee being designated to expire on the first Friday in December of the second succeeding odd-numbered year."

1 VI.A.36. WHEREAS, the board believes it is in the public interest to waive Education Code section 5022's appointment requirement because:

- The board believes the public will be better served with the two new board members being *elected*, rather than appointed;
- Education Code section 5022 requires that the two new appointed board members terms expire in odd-numbered years. However, the district's elections are held in even-numbered years. Therefore, should Education Code section 5022 *not be waived*, vacancies will automatically occur on the board in 2023 and 2025; and
- Education Code section 5022 incorrectly states that board member terms expire on the first Friday in December even though Education Code section 5017 now states that terms for school board members expire on the *second* Friday in December.

WHEREAS, as described above, following the appointment process provided in Education Code section 5022 is inconsistent with the district's current election system, creates legal problems, and cannot be effectively implemented consistent with the district's desires, and Education Code sections 33050-33053 authorize the State Board of Education to waive this statute;

WHEREAS, the board finds that it is more logical, and would better serve the district's community, to seek a waiver of Education Code section 5022, to allow the increase in board membership to occur during the November 2022 election, such that: (A) the two new seats on the Board will be elected at the November 2022 regularly scheduled board elections, and (2) the terms of the two new seats on the board will begin on the second Friday in December after the 2022 election in accordance with Education Code section 5017. Therefore, the board will remain at five members until the second Friday in December (December 9, 2022) after the 2022 election, at which time the board will be comprised of seven members;

WHEREAS, in light of the above, the board requests that the State Board of Education waive the election requirements noted above, as well as the requirements of Education Code section 5022;

WHEREAS, on July 27, 2021, the board held a public hearing on the proposed waiver application to solicit input from the public and the District's stakeholders;

WHEREAS, the district properly posted a notice of the public hearing in the Sacramento Bee and at various sites within the District; and

WHEREAS, the district complied with the notice and consulting requirements set forth in Education Code sections 33050, *et seq.*

THEREFORE, the Board of Education of the San Juan Unified School District hereby resolves as follows:

1. The board hereby authorizes the superintendent/designee to seek a waiver of the relevant Education Code sections, including but not limited to, sections 5020 and

5022, in order to effectuate the district's goal of increasing board membership from five to seven members, with the additional two board seats to be filled during the November 2022 regularly scheduled board election.

2. The district superintendent/designee is hereby authorized and directed to take any other actions necessary to effectuate the purposes of this resolution.

PASSED AND ADOPTED by the Board of Education of the San Juan Unified School District, at a special meeting of the Board of Education held July 27, 2021, by the following vote:

AYES: 5 [Villescaz, McKibbin, Creason, Costa, Hernandez] NOES: 8 ABSTAIN: 8 ABSENT: 8

I, BOARD CLERK, HEREBY CERTIFY that the foregoing resolution was duly and regularly introduced, passed and adopted by the members of the Board of Education of the San Juan Unified School District, at a public meeting of said Board held on July 27, 2021.

001 Je

July 27, 2021

Zima Creason Clerk San Juan Unified School District

Exhibit 5

VI.A.39.

San Juan Unified School District Community Engagement & Communication Actions for Transition to Trustee-Area Elections

Date	Message	Media	Detail	Reach
Date 3/2020	Message Announcement that elections by-trustee area being considered	Media www.sanjuan.edu	Established www.sanjuan.edu /elections webpage, which housed background information, timelines, and documents (information available in multiple	Reach 982 page views on www.sanjuan.edu/elections since creation in March 2020
3/3/2020	Notice of 3/10/20 Board Meeting to consider resolution to adopt by- trustee area election system and waiver from State Board of Election		languages) District English Learner Advisory Committee (DELAC) and Local Control Accountability (LCAP) Parent Advisory Committee meeting	
3/6/2020	Notice of 3/10/2020 Board Meeting to consider resolution to adopt by-trustee area election system and waiver from State Board of Election	Legal Notice, The Sacramento Bee	Published in English and Spanish	Print Circulation 90,244 Average Unique online views monthly 33 million
3/6/2020	Notice of 3/10/2020 Board Meeting to consider resolution to adopt by-trustee area election system	Website News post	Posted on www.sanjuan.edu on district homepage (pushed out to all school websites)	982 page views on www.sanjuan.edu/elections since creation in March 2020
3/11/2020	Board Briefs of March 10 board meeting with proposed timeline	Website News post	Posted web stories on district homepage (pushed out to all school websites)	508,966 page views on all district webpages from June 23, 2021, through July 28, 2021

3/27/2020	Notice of 4/14/2020 Board meeting for the pre-map public hearing #1	Legal Notice, The Sacramento Bee	Published in English and Spanish	Print Circulation 90,244 Average Unique online views monthly 33 million
3/27/2020	Notice of 3/10/2020 Board Meeting to consider resolution to adopt by-trustee area election system	Website News post	Posted on www.sanjuan.edu on district homepage (pushed out to all school websites)	508,966 page views on all district webpages from June 23, 2021, through July 28, 2021
4/1/2020	Board Briefs of March 31 board meeting with public hearing	Website News post	Posted on www.sanjuan.edu on district homepage (pushed out to all school websites)	508,966 page views on all district webpages from June 23, 2021, through July 28, 2021
4/10/2020	Notice of 4/14/2020 Board meeting for the pre-map public hearing #2	Legal Notice, The Sacramento Bee	Published in English and Spanish	Print Circulation 90,244 Average Unique online views monthly 33 million
4/14/2020	Board Briefs of April 13 board meeting, update on process being paused	Website News post	Posted on www.sanjuan.edu on district homepage (pushed out to all school websites)	508,966 page views on all district webpages from June 23, 2021, through July 28, 2021
4/24/2020	Notice of 4/28/2020 Postponing the public hearing process related due to the COVID-19 Pandemic	Legal Notice, The Sacramento Bee	Published in English and Spanish	Print Circulation 90,244 Average Unique online views monthly 33 million
4/29/2020	Board Briefs of April 28 board meeting, resolution to postpone process	Website News post	Posted on www.sanjuan.edu on district homepage (pushed out to all school websites)	508,966 page views on all district webpages from June 23, 2021, through July 28, 2021
6/23/2021	Overview of process	Website posting	Posted on www.sanjuan.edu on district homepage (pushed out to all school websites)	508,966 page views on all district webpages from June 23, 2021, through July 28, 2021
6/23/2021	Overview of process	Social Media posting	Facebook [13,200 likes], Twitter [3,066 followers]	Facebook: 1,897 people reached, 5 likes/comments/shares, 27 post clicks

			& Instagram [2,900 followers])	Twitter: 618 impressions, 13 total engagements Instagram: 589 accounts reached, 1 action taken from post
6/23/2021	Sent special issue of San Juan Scene community e-newsletter on June 23 regarding overview of process	Electronic District newsletter		6,850 contacts on subscriber list
6/23/2021	Email regarding overview of process	Email		More than 40 community partners
6/29/2021	July 1 special board meeting announcement	Website posting	Posted on www.sanjuan.edu on district homepage (pushed out to all school websites)	508,966 page views on all district webpages from June 23, 2021, through July 28, 2021
6/29/2021	July 1 special board meeting announcement	Social Media posting	Facebook [13,200 likes], Twitter [3,066 followers] & Instagram [2,900 followers])	Facebook: 2,408 people reached, 24 likes/comments/shares, 53 post clicks Twitter: 437 impressions, 4 total engagements Instagram: 692 accounts reached, 1 action taken from post
7/2/2021	Board Briefs of July 1 special board meeting	Website posting	Posted on www.sanjuan.edu on district homepage (pushed out to all school websites)	508,966 page views on all district webpages from June 23, 2021, through July 28, 2021
7/2/2021	Board Briefs of July 1 special board meeting	Social Media posting	Facebook [13,200 likes], Twitter [3,066 followers] & Instagram [2,900 followers])	Facebook: 2,240 people reached, 9 likes/comments/shares, 92 post clicks Twitter: 390 impressions, 27 total engagements Not posted to Instagram
7/5/2021 - 7/9/2021	Community meeting information mailer in English and Spanish	Direct mailer	every residential address within San Juan Unified boundaries	~150,960 addresses
7/2/2021- 7/15/2021	Display ad for community meetings	Citrus Heights Sentinel		46,901 impressions, 46 clicks

7/6/2021	Announcement of draft maps	Website posting	Posted on www.sanjuan.edu on district homepage (pushed out to all	508,966 page views on all district webpages from June 23, 2021, through July 28, 2021
7/6/2021	Announcement of community meeting	Website posting	school websites) Posted on www.sanjuan.edu on district homepage (pushed out to all school websites)	508,966 page views on all district webpages from June 23, 2021, through July 28, 2021
7/6/2021	Announcement of community meetings	Social Media posting	Facebook [13,200 likes], Twitter [3,066 followers] & Instagram [2,900 followers])	Facebook: 3,284 people reached, 35 likes/comments/shares, 62 post clicks Twitter: 812 impressions, 24 total engagements Instagram: 682 accounts reached, 3 actions taken from post
7/6/2021	Announcement of draft maps	Social Media posting	Facebook [13,200 likes], Twitter [3,066 followers] & Instagram [2,900 followers])	Facebook: 3,466 people reached, 26 likes/comments/shares, 217 post clicks Twitter: 442 impressions, 61 total engagements Instagram: 668 accounts reached, 4 actions taken from post
7/6/2021	Mass notification messages to all families regarding community meetings in English, Spanish, Farsi-Dari, Arabic, Russian & Ukrainian	Phone, Email		Phone delivered: 35,567 Emailed delivered: 33,096
7/7/2021	Community meeting announcement	Email		More than 40 community partners
7/7/2021 - 7/15/2021	Community meeting ads	Facebook	Targeting zip codes within San Juan Unified boundaries regarding community meetings	Reached 3,384 individuals, resulting in 83 clicks to the website
7/8/2021	Media release	Regarding draft maps and public meetings		Sent to 14 local media outlets

7/9/2021	July 13 special board meeting announcement	Website posting	Posted on www.sanjuan.edu on district homepage (pushed out to all school websites)	508,966 page views on all district webpages from June 23, 2021, through July 28, 2021
7/9/2021	July 13 special board meeting announcement	Social Media posting	Facebook [13,200 likes], Twitter [3,066 followers] & Instagram [2,900 followers])	Facebook: 1,845 people reached, 2 likes/comments/shares, 21 post clicks Twitter: 315 impressions, 6 total engagements Instagram: 703 accounts reached, 2 actions taken from post
7/9/2021	Print ad of community meetings	Carmichael Times		Weekly circulation: 7,500
7/9/2021	Print ad of community meetings	Citrus Heights Messenger		Weekly circulation 7,500
7/9/2021	Notice of Public Hearing for Public Hearing #1 of proposed maps	Legal Notice, The Sacramento Bee	Published in English and Spanish	Print Circulation 90,244 Average Unique online views monthly 33 million
7/9/2021- 7/12/2021	Print fliers	Sent home at meal distributions	Meal distribution sites throughout the District	~3,700 fliers distributed
7/12/2021	Reminder of community meetings	Social Media posting	Facebook [13,200 likes], Twitter [3,066 followers] & Instagram [2,900 followers])	Facebook: 2,357 people reached, 13 likes/comments/shares, 10 post clicks Twitter: 283 impressions, 3 total engagements Instagram: 646 accounts reached, 6 actions taken from post
7/12/2021	Mass notification messages to all families regarding community meetings in English, Spanish, Farsi-Dari, Arabic, Russian & Ukrainian	Phone, Email		Phone delivered: 35,805 Email: 33,259
7/14/2021	Board Briefs of July 13 special board meeting	Website posting	Posted on www.sanjuan.edu on district homepage (pushed out to all school websites)	508,966 page views on all district webpages from June 23, 2021, through July 28, 2021
7/14/2021	Board Briefs of July 13 special board meeting	Social Media posting	Facebook [13,200 likes], Twitter [3,066 followers]	Facebook: 2,255 people reached, 6 likes/comments/shares, 58 post clicks

			& Instagram [2,900 followers])	Twitter: 265 impressions, 9 total engagements Not posted to Instagram
7/20/2021	Announcement of additional draft map	Website posting	Posted on www.sanjuan.edu on district homepage (pushed out to all school websites)	508,966 page views on all district webpages from June 23, 2021, through July 28, 2021
7/20/2021	Announcement of additional draft map	Social Media Posting	Facebook [13,200 likes], Twitter [3,066 followers] & Instagram [2,900 followers])	Facebook: 2,587 people reached, 8 likes/comments/shares, 132 post clicks Twitter: 280 impressions, 26 total engagements Instagram: 750 accounts reached, 17 actions taken from post
7/20/21	Announcement of State Board of Education waiver allowing for an increase in Board membership, without the requirement of an election.	Emails	All District Bargaining Units	Emails were sent to seven (7) bargaining groups and two (2) District committees requesting feedback on support of pursuing State Board of Education waiver allowing for an increase in Board membership, without the requirement of an election.
7/27/2021	July 27 special board meeting announcement	Website posting	Posted on www.sanjuan.edu on district homepage (pushed out to all school websites)	508,966 page views on all district webpages from June 23, 2021, through July 28, 2021
7/23/2021	Notice of Public Hearing for Public Hearing #2 and final selection of proposed maps	Legal Notice, The Sacramento Bee	Published in English and Spanish	Print Circulation 90,244 Average Unique online views monthly 33 million
7/23/2021	Notice of Public Hearing for State Board of Education waiver allowing for an increase in Board membership, without the requirement of an election.	Legal Notice, The Sacramento Bee	Published in English and Spanish	Print Circulation 90,244 Average Unique online views monthly 33 million

7/28/2023	Board Briefs of July 27 special board meeting	Website posting	Posted on www.sanjuan.edu on district homepage (pushed out to all	508,966 page views on all district webpages from June 23, 2021, through July 28, 2021
			school websites)	

Date	Location	Interpretation/Language Support	People Present	
6/14/2021	Dyer-Kelly Elementary School, Multipurpose Room	Spanish, Farsi-Dari, Arabic, Pashto	~5	
6/14/2021	Casa Roble High School, Student Union	Spanish	~28	
6/14/2021	Mira Loma High School, Science Building	Spanish	~10	
6/14/2021	Zoom	Spanish, Farsi-Dari, Arabic, Russian, Ukrainian	~20	
6/15/2021	District Office	Spanish	~10	
6/15/2021	Greer Elementary School	Spanish, Farsi-Dari, Arabic, Pashto	~5	
6/15/2021	Mesa Verde High School	Spanish	~14	
6/15/2021	Zoom	Spanish, Farsi-Dari, Arabic, Russian, Ukrainian	~16	

Community Meetings

•

.



Feedback on Proposed Maps Location: Dyer-Kelly

If we were to have 7 trustee areas, map 2 and 3 keep a more even distribution of the population in the areas. Bottom line, I prefers seven trustee areas, number 2. The areas are more compact.

> better because there's a better representation. There's more opportunity for trustees to get to know their community and neighborhoods. With 5, the areas are larger and less ability to

Areas - but all split Arden-Arcade North and South, and it should be West to East. Not that everything in Arden-Arcade belongs in the same district. It could be two or more areas. Watt Avenue being the main

> Agree that 7 is a better opportunity for more equitable representation. I like 7-1 and 7-3. In Arden-Arcade, the areas north of Marconi, but West of Watt should be a part of 7-1.

As you look at the maps, which maps do the best job of keeping communities together and why?

brings in more people and more opinions. However, I think the best map for keeping communities together is 5-1 because, on the West side, it keeps Dyer-Kelly in with Greer and Encina and Howe because similar demographics and



Feedback on Proposed Maps Location: Dyer-Kelly Consider the area you live in. Which of the maps best puts you in a trustee boundary that reflects the area that you consider to be your community?

5-1 is the only map that puts the west end together. None of the 7 trustee maps keep the west side together. The closest that comes to it is 7-3 if the Watt Avenue Corridor extended all the way North to Aubum Blvd. census close to 108k-110k. That's why we should have two or more trustees to represent our community. Zip codes 95825 and 95821 need representation and should separate from 95864 (for the most part as some parts of



Feedback on Proposed Maps Location: Dyer-Kelly If you were to draw another map, what would be one or two major changes you might make that aren't represented on the current draft maps?

Perhaps the topographer should use median household income as a way to help divide those maps.

Arden-Arcade has a large income discrepancy for residents that live next to each other. In Map 7-1, the yellow district area should extend Watt Ave. divide all the way to Auburn Bivd A better southern border for Map 7-1 could be Northrup or Fair Oaks to make way for Watt Avenue to extend to Auburn. I would move away from trying to include a high school in each trustee area. It should not be a priority for districting because of Open Enrollment.

If you looked at municipalities - like Citrus Heights - and split areas using that guideline, it creates a better 1-to-1 representation. Park districts could also be an indicator. Environmental Justice Area boundaries could also be used as an indicator for how districts should be divided. It's largely congruent with Fulton-El Camino Park District.



Open comment feedback

Feedback on Proposed Maps Location: Dyer-Kelly

Concern over community outreach to west end as standard outreach does not reach the community. Different perspectives would be heard if more families showed up.	The attendance at this meeting is disappointing. I received phone calls, reminder emails, texts and flyers - four types of communication but yet very few people are here.	There could be more outreach involving things like offering meals.	When parents are involved, the children will be more inclined to follow that example and will be more inclined to participate at school.	There needs to be an outreach that informs the community that equity is happening right now, and their voice on those matters are welcomed. It's not clear that they know that.
Attendance at the meeting is disappointing. She received multiple phone calls, texts, emails and flyers, yet no one was here.	An event for families where adults have a voice, and children can play, and it's a positive environment, it gives a chance for them to share their thoughts.	When parents are involved, it leads children by example.	Dyer-Kelly families may not feel included because they are not registered to vote. But their voice does matter.	



Feedback on Proposed Maps

Location: Casa Roble

As you look at the maps, which maps do the best job of keeping communities together and why?

7-4 keeps communities together best because it allows Citrus Heights to be together as well as lower performing sites are provided the best resources possible.	7/4 I could live with because it keeps west Arden Arcade and Citrus Heights together.	5 reps is better than 7. 5-3 is a more balanced approach.		5-1 allows two school options in some areas.
5-3 and 7-3 seem to follow major roadways best. Most logical boundaries. 7 trustees provides better representation.	5-3 keeps the community closest geographically. Also concerned about keeping the west end of the district together to get the best services.	5/1 or 5/3 best reflect where I live and where I consider home.	5-4 is the best because it keeps Citrus Heights together.	



Feedback on Proposed Maps Location: Casa Roble Consider the area you live in. Which of the maps best puts you in a trustee boundary that reflects the area that you consider to be your community?

5-3 and 7-4 are best for Orangevale community. 7/4 is best to keep at least one high school in each of the communities. Conflicting thoughts about Rio and Encina in the same community.

Fair Oaks community member, connected to Casa Roble, prefers 5/1 and 5/3. 5 trustee area, map 4

5-3 includes Orangevale and Fair Oaks, two communities that partner in many ways.

5/1 and 5/3 keeps Casa Roble and Bella Vista high schools within the same communities. Little section of Fair Oaks on 5/3 (North of Madison) that doesn't make sense to a community member.



Feedback on Proposed Maps Location: Casa Roble If you were to draw another map, what would be one or two major changes you might make that aren't represented on the current draft maps?

7/4 modifications add more yellow part north and moe pink and green to the west end, take southern part up past Fair Oaks, to keep similar neighborhoods together

Draw the maps so that the high schools are more in the center vs. near the boundary lines. 7/1 Casa Roble location was clarified to be in the green zone.

7/1 not happy with Casa Roble being in the green. Prefers Casa to be in the orange zone to more represent the community.

7/1 is problematic in general.

In 5-3, Looking at

boundary lines of

close to Bella Vista.

Move the section of

red spot, it is so

red into blue.

Concern regarding correlation between the schools within a trustee area feeding the high school within that trustee area. Answen: There isn't necessarily a correlation just between the feeder schools and the boundary lines.

that the board members represent the entire district not just the district community they are assigned. Concerns about the intention of board members potentially favoring their communities versus the entire Scoot line by Bella Vista to incorporate the neighborhood next to it.

In 5-3, Bella Vista should be part of Fair Oaks District (Area 3).



Open comment feedback

Feedback on Proposed Maps Location: Casa Roble

Why are we using that instead of waiting for 2020 data. Answer: It is a legal requirement to complete this process before the data is available. When the data is available we will make adjustments if	If you do 7, in the upper section there isn't a representative for that community.	Concern is to create balance so that every community in the district has the opportunity to elect officials that represent their local community.	If 5 trustees are chosen, scenario #2 and #3 are preferred. If seven trustees are chosen, scenario #3 is preferred.
I can't decide between 5 and 7 trustee	If a board member is elected from their geographic area, they could bring local knowledge	Having seven trustees seems to complicate and unbalance the	

and 7 trustee areas.

from their area to

better the entire district.

complicate and unbalance the trustee areas.



Feedback on Proposed Maps

Location: Mira Loma

As you look at the maps, which maps do the best job of keeping communities together and why?

Civing us 7 members gives us someone that's responsive to each designated area. I prefer not to make a change at all. I'm losing control of what our education system is doing. I'd rather vote all out or all in instead of only one representing.

Even with the 7 maps, we haven't taken into consideration the economics of the areas. Prefers 3rd map of the 5 areas. Likes that it represents lower and higher income areas. Ensure a good representation of diversity in the district.

Keep communities together to diversify them.

1,3, and 4 take care of Encina but not 2 The maps bring up a lot of issues and they don't take care of Encina.

In ALL maps the line along Fair Oaks does not reflect. I do think a 7 area map would be best for board members to make connections with school sites. There is a distinction along Fair Oaks boulevard. If you combine Rio and Encina i'm worried Encina and Mira Loma won't get the representation it deserves.



Feedback on Proposed Maps Location: Mira Loma Consider the area you live in. Which of the maps best puts you in a trustee boundary that reflects the area that you consider to be your community?

7 trustee, scenario 4 - more representation I like the consolidation of the 3rd map, 5 trustees

Having 7 gives a smaller area and gives regular folks a chance to make a change



Feedback on Proposed Maps Location: Mira Loma If you were to draw another map, what would be one or two major changes you might make that aren't represented on the current draft maps?

I would start from scratch. 7, all new trustees giving the areas an opportunity to elect their board members.

7 trustee areas scenario 3 and 4. Having them in this same area would be logical. Having them follow the paths of school paths. 7 Trustee area, scenarios 1, 2, or 4 -Does not extend past Fair Oaks, staying west of Watt, extending yellow all the way north and maybe a little east. Are board members compensated? If so, I would prefer 5 over 7 trustees. Does having 7 trustees means the district will be spending more on trustees over the school sites.

Want funds to go to the pupils.

I think you are doing a great job and i appreciate this meeting. C) San Juan

Transition to By-Trustee Area Elections

Feedback on Proposed Maps Location: Mira Loma

I hope after getting feedback we can have additional meeting to discuss socio economics

We need more community volunteers not more trustees

I don't think we need 7 trustees. I prefer five-trustee board at large because I would like to vote for all the board members, not just the one in my area. Can maps be altered with more options?

The choice will be voted on by the Board by the feedback from these meetings?

Open comment feedback

I wanted to learn about what is going on in my community and this is way to know what's going on. Need to meet the kids where they are and lift them up.



Feedback on Proposed Maps Location: Online As you look at the maps, which maps do the best job of keeping communities together and why?

7 trustee area map, #4 because it keeps communities together. If the border was pushed a little north towards North Highlands, that would be an improvement. It keeps Citrus Heights together.

7 trustee area, Map #4 - North Highlands needs to be captured better in Trustee Area 1. I think scenario 3 of 5 trustee area provides the most compact and contiguous map structure; keeping neighborhoods together. scenario 3 looks most like the community I know and live in. I reside in and both my children go to school in Trustee Area 1. High schools in high income areas are paired with high schools in low income areas. I think this would strengthen the

have two high schools in one section. Concerns about Mesa Verde, San Juan and Encina being alone in the section without another high school. Those hose schools have lower enrollment and am concerned we might not get someone to run in

There should be a focus on other criteria, not just high schools. Income inequality, renters, poverty and transit lines should be considered when producing maps.

Pairing high income and low income would be best. We do not want to fragment voice or communities. Criteria should be looked at other than high schools, such as poverty, renters, transit lines, etc.



Feedback on Proposed Maps Location: Online

compact and contiguous areas. The more square you get, you'll keep communities together and shared interests. Looking at borders, there are a lot of major roads where there is a lot of through traffic and they create natural Into what my community looks like. Encina High is my home school. I don't think that my community is similar or we would be voting for a similar representative if I had to share a trustee with Rio or El Camino. We need to look at what

5 trustee area, #1 and 7 trustee area, #1 represents communities better.

best represents my community (yellow area - area 1) on paper, but I do not think this is the best map for the district to adopt. It puts 3 high schools in the yellow section. I think 5 trustee map, #3 did a better Job of high school

Consider the area you live in. Which of the maps best puts you in a trustee boundary that reflects the area that you consider to be your community?

> I prefer 7 trustee areas, map #4.

5 trustee map, scenario 3 is my community. My children's elementary and likely junior high and high school are all in trustee area 2. Having continuity is important.



Feedback on Proposed Maps Location: Online If you were to draw another map, what would be one or two major changes you might make that aren't represented on the current draft maps?

Extend maps 7-1, 7-3 and 7-4 to include North Highlands for Trustee Area 1.

I support the 7 areas. On the 7 area, #1 map, San Juan is in one extreme corner. Maps need to be in a compact, contiguous way. 5 trustee map, Scenario 2 has Bella Vista as a stand alone high school and it is the largest high school, so that makes the most sense to me. But instead of Mira Loma as the only school in its zone, include El Camino.

In the 5 area maps, one scenario has Encina, Rio and El Camino all in one area. That is unusual.



Feedback on Proposed Maps Location: Online

I like pairing up a high-performing school with a low-performing school and having someone accountable to both schools in one area. The 7 area maps worry me because students who are struggling might end up struggling more.

you see with the 5 trustee areas, you get the more square-shaped, contiguous areas. The 7 trustee, #4 map has large rectangles. The 5 trustee maps have 2 high schools in them and can be paired together. The 7 trustee maps have

for more community

voice. I am concerned that so many of our district schools and feeder patterns are racially and socio-economically segregated and welcome discussion about how the trustee area options might either exacerbate or missing representatives on the school board. Wanting a map with 7 trustees may be scary for some because it is new territory, but many of my neighbors have been wanting a voice on the school board and 7 trustees would Open comment feedback

"Pairing" a high-performing school & a low performing school is a recipe for a blended area where the high-turnout areas prevail. Combine low-performing schools so they have a dedicated voice.

I prefer the 5 trustees vs. 7 trustees. We're divided enough as a country and less division is better than more. I also like pairing a strong school with a lower performing school to share their success.



Feedback on Proposed Maps Location: District office

As you look at the maps, which maps do the best job of keeping communities together and why?





Feedback on Proposed Maps Location: District office

Consider the area you live in. Which of the maps best puts you in a trustee boundary that reflects the area that you consider to be your community?

I like 7 trustees, map 4. That feels right. It's personally where i live my life.

7 Districts - prefer scenario 4 7 trustee map number 2 per number of students per high school. Casa and Bella Vista in the same district puts a huge percent of HS students heavy in population not just overall population.

7 trustee, map 2 the whole west Arden Arcade area combines neighborhoods west of Watt to Garfield. Same with trustee area 1 and 2. The 5 trustee map 2 does the least amount of damage in my neighborhood of Citrus Heights.

5 Districts - Prefer Scenario 4



Feedback on Proposed Maps Location: District office

If you were to draw another map, what would be the one or two major changes you would make that aren't represented on the current draft maps?



5 Trustees, map 2, area #4 - drop the line down to Lincoln due to population



Open comment feedback

Feedback on Proposed Maps Location: District office

Will this have any impact in raising our property taxes?	Would taxpayers be paying more for trustees?		Color code dots o maps for disadvantageous students		Would there be a way to show the feeder schools and how they relate to the maps?
Impressed with the outreach from the district on this subject. Especially	Why are we discussing 5 trustees if we want more representation?	en ye sig thi wo thi thi	cina got the short d of the stick 8-10 ars ago on mature projects. If ey had a board ember I know they ould have fought for at project. This is e disparity we are ring to point out.	but also bring that voice and representation back to the entire board.	How does existing relationships effect
all the help with all the different languages represented.		Thank you for the effort tha has been put in from the Board and others.	t	Having the number of students in each area would be appreciated for each area on the maps.	the area I live in but my child would go to a different area.



Feedback on Proposed Maps Location: Greer

As you look at the maps, which maps do the best job of keeping communities together and why?

A. This map has to be amended and should join North Highlands with Arden-Arcade. The homes south of west Arden-Arcade are homes of billionaires that do not belong to the public in this poor population. In the west Arden-Arcade Argen Arcade is better because they have similar necessities. The families have a similar economic and educational level. The goal for this population is almost the same - to provide an educational plan that is going to help the students of Encina

I would say, that I agree with 7-4, but 7-3 is another good one as well. Because Trustee I will keep the area that I live in together. forgotten about by Carmichael) has needs that others don't. The area below Fair Oaks are empty nesters and the ones above Fair Oaks (Marconi, Eastern) have socioeconomic challenges. 7-1,3,4 keep marginalized neighborhoods

The maps with 5 trustee areas are too large that they dilute the neighborhood communities. Too many grouped together to meet the needs of unique individual communities. 7-1,3,4.

One map has one trustee over 3 high schools - that should never be. Shameless.



Feedback on Proposed Maps Location: Greer

Consider the area you live in. Which of the maps best puts you in a trustee boundary that reflects the area that you consider to be your community?

The map we'd choose doesn't exist. We want one that keeps North Highlands with the Arden-Arcade area where farmworkers live and work.

7-4 would be the best area for our community. It is split well with areas 1,2,3.



Feedback on Proposed Maps Location: Greer

If you were to draw another map, what would be one or two major changes you might make that aren't represented on the current draft maps?

Take the wealthy neighborhoods out of the west Arden-Arcade area. Extend the boundaries of west Arden-Arcade area to North Highlands.



Open comment feedback

Feedback on Proposed Maps Location: Greer

parents and families because they are not in school, they are on vacation. So that's resulted in low turnout. So please allow this process to go into Aug. to get more input from families as they return to school. Come to an I'm finally being informed about these things. So, kudos to the district for using Facebook and communicating through schools. If we can continue when school is back, that would be a good idea and keep communicating more people in Arden-Arcade, we don't know. In 1982 SJUSD had the best parent-involved schools in the state. Parent advisory boards - directly to the school board. Parents ran the schools and that's



Feedback on Proposed Maps Location: Mesa Verde

As you look at the maps, which maps do the best job of keeping communities together and why?

5-1 and 7-2 separate Encina from Rio. This will give Encina better representation as a community apart from Rio. 5-2 does a better job of keeping Citrus Heights together as a community. It Includes Will Rogers which Citrus Heights students feed into withuout going too far into Carmichael.

5-3 best represents Citrus Heights community. 5-1 best represents Carmichael and Fair Oaks. Purple keeps Citrus Heights boundaries together. 5 areas are well identified in this map.

5-1 best represents my neighborhood. I work at Sylvan and live in Citrus Heights. As a parent, the maroon section is what I identify with as a citizen of Citrus Heights.



Feedback on Proposed Maps Location: Mesa Verde

Consider the area you live in. Which of the maps best puts you in a trustee boundary that reflects the area that you consider to be your community?

5-2, it makes sense for Carmichael, Fair Oaks, and Orangevale to be together. They play sports together.	5-3 best represents my community.	7-2 best represents my neighborhood (Citrus Heights).
-------------------------------------------------------------------------------------------------------------------------	-----------------------------------------	-------------------------------------------------------------------



Feedback on Proposed Maps Location: Mesa Verde

If you were to draw another map, what would be one or two major changes you might make that aren't represented on the current draft maps?

Add a visual overlay of the city boundaries to the final map.	The entirety of Citrus Heights would be included in one of of the trustee areas.	I would want to draw a map as close to city lines as possible.	l would add more trustee areas.
---------------------------------------------------------------------------	-------------------------------------------------------------------------------------------------	----------------------------------------------------------------------------	------------------------------------------



Open comment feedback

Feedback on Proposed Maps Location: Mesa Verde

Concern that a group of 4 could band together to make policy themselves with 7 trustees. (More likely that with 3 banding together to make policy with 5 trustees.) Observation that currently 3 board members live in green area on map 5-1 and they would need to run against each other or move to remain on the board.

Concerned that chosen trustee may not represent certain demographics within the areas. Hard to see demographics because of small size of map. Would be better to see more diversity within each trustee area.

Originally believed 7 was better, 5 keeps the continuity of the community stronger. Leaning toward 5 but still undecided.

5 trustees are more manageable than 7 from a governance perspective.

Please no critical race theory. No communism either.



Feedback on Proposed Maps Location: Online

As you look at the maps, which maps do the best job of keeping communities together and why?

In the 5 trustee model, Map 1 does the best job at keeping the sense of the community without linking together groups that aren't natural matches.

On the 7 trustee side, #1 and #3 do a pretty good job, but I'd rather keep it a 5 member board. areas) represents the community we feel the most part of and really spend the vast majority of our time. We live in Orangevale and spend most of our time here and in Fair Oaks. Map #1 with 5 trustee splits us from the community that



Feedback on Proposed Maps Location: Online

Consider the area you live in. Which of the maps best puts you in a trustee boundary that reflects the area that you consider to be your community?

7 trustee area, scenario 1, keeps us in the area with my extended family and church. Map #2 for the 7-trustee areas best reflects the area I live in. Especially looking at the high schools, feeder schools and sports leagues, and how they fit in to the map.

West Arden Arcade is my neighborhood and my community needs to be kept together, not split. I prefer 7-4 with some minor adjustments.

to Sacramento, we haven't yet, built a strong "community" here yet. That being said, we like the increase to 7 trustees (scenario2). The area is vast (in size) and scenario 2 seems to best have a more equitable distribution Carmichael seems to be split in most of the maps. But the maps that keep Carmichael with DC rather than Rio are preferable.



Feedback on Proposed Maps Location: Online

If you were to draw another map, what would be one or two major changes you might make that aren't represented on the current draft maps?

I feel we need strong West Arden Arcade representative and feel that having the 7-4 map extend to North Highlands would capture that better.



Open comment feedback

Feedback on Proposed Maps Location: Online

I am wondering what the economic breakdown looks like with the maps that have been proposed. When is the change projected to happen?

Thank you to the board for including trustee maps with 7 areas. Many people from Citrus Heights are appreciative of the 7 area options.

> Will this eventually lead to attendance boundary changes?

no confirmation or guarantee that the district will be holding community meetings about those adjustments. My concerns are that the maps would get changed quite a bit without community input. Why is it

NOTICE OF PUBLIC HEARING

The San Juan Unified School District is in the process of changing how members of the Board of Education are elected to office from an "at-large" election to a "by-trustee area" election. As part of this process, the Board is considering increasing Board membership from five members to seven members. Should the Board choose to increase to seven members, the Board will hold a public hearing to consider whether to submit a waiver to the State Board of Education ("SBE") allowing for an increase in Board membership, without the requirement of an election.

The public hearing is scheduled as follows:

DATE July 27, 2021	TIME 6:30 p.m. or thereafter	LOCATION San Juan Unified School District Board Room 3738 Walnut Avenue Carmichael, CA
		Carmichael, CA

At the Tuesday, July 27 meeting, in addition to voting on a preferred trustee area map, the Board will vote on whether to increase Board membership from five to seven members. A school district seeking to increase Board membership from five to seven must submit an application to the local County Committee on School District Reorganization ("County Committee") for approval. If the County Committee approves the school district's application, California Education Code section 5020 would require an election to approve the increase in Board membership. To avoid the costs associated with an election and to ensure timely implementation, the Board is considering seeking a waiver from the SBE of this election requirement, as well as portions of other Education Code sections related to the process of increasing to seven members, including but not limited to Education Code section 5022 and 5091. If the waiver is granted by the SBE, no election to approve the increase in Board membership will take place, and the County Committee's decision on the District's application will be final. (Please note that in 2020, the SBE granted a similar District waiver request, to waive the election requirement related to the District's transition to by-trustee area elections. While the District believes the 2020 waiver was sufficient to also waive the election requirement related to an increase in Board membership, out of an abundance of caution, if the Board votes to increase Board membership from five to seven, the Board will consider seeking this waiver as well.)

On July 27, 2021, the Board will hold a public hearing to receive input from the community on increasing Board membership from five to seven members in anticipation of submitting an application to bring forward to the County Committee. The Board meeting will begin at 6:30 p.m. at the San Juan Unified School District Board Room, 3738 Walnut Avenue, Carmichael, CA. Members of the public can observe the board meeting live via YouTube. Members of the public can access YouTube from a computer, mobile device or tablet at https://www.youtube.com/user/SanJuanUnified. Public comments may be made in person during the board meeting or written comments may be made electronically, as follows:

Online Submission of Public Comment. Written public comment may be submitted using the public comment form located on the district website at https:// www.sanjuan.edu/boardmeeting. Comments received by 6:00 p.m., on July 27, 2021, will be provided to the members of the board prior to the meeting and may be read on the record during this meeting. For this special meeting, all written comments received through the public comment form will be read on the record during the meeting subject to the time limits established in Board Bylaw 9323.

During this special meeting, public comment will only be permitted on item(s) described in the agenda prior to consideration of the item. Public comments regarding other items that are not on the agenda should be offered during the next regular board meeting scheduled for August 10, 2021. All public comments will be limited to two (2) minutes or approximately 1,500 characters. Any portion of a comment extending past two (2) minutes or the approximate 1,500-character limit may not be read aloud due to time restrictions. All written comments that are not read into the record will be provided to the board members for review, provided that such comments are received prior to the end of the meeting. Please be aware that written public comments, including your name, may become public information.

Translation/Interpretation. Translation and interpretation services will be made available upon request with advance notice. If you wish to utilize these services, please notify the district at (916) 971-7111, or stephanie.cunningham@sanjuan. edu by noon on July 26, 2021. This allows for the scheduling of appropriate translation staff and other resources.

Disability Accommodations. A person with a disability may contact the Board of Education office at (916) 971-7111 or e-mail stephanie.cunningham@sanjuan. edu at least 48 hours before the scheduled board meeting to request receipt of an agenda and other distributed writings in an appropriate alternative format or to request disability-related modifications or accommodations, including auxiliary aids or services, in order to participate in the public board meeting

If you have any questions, please contact the District at (916) 971-7111. W00000000 Publication Dates

NOTIFICACION DE AUDIENCIA PUBLICA

San Juan Unified School District está en el proceso de cambiar cómo se eligen a los miembros del Consejo Directivo de Educación, partiendo de elecciones generales (at large) a elecciones por zona de fideicomiso (by trustee area). Como parte de este proceso, el Consejo Directivo está considerando aumentar el número de miembros de cinco a siete. En el caso de que el Consejo Directivo decida aumentar a siete miembros, este llevará a cabo una audiencia pública para considerar la presentación de una excepción ante el Consejo Directivo de Educación Estatal (SBE), permitiendo el aumento de escaños en el Consejo Directivo, sin el requisito de una elección.

La audiencia pública está programada como sigue:

FECHAHORALOCALIZACIÓN27 de julio, 20216:30 p.m. o más tardeSala de reuniones de San Juan Unified School District (Board Room)
3738 Walnut Avenue, Carmichael, CA

En la reunión del 27 de julio, además de votar por el mapa de fideicomiso de su preferencia, el Consejo Directivo votará por la opción de aumentar el número de miembros del Consejo Directivo de cinco a siete. Un distrito escolar que busca aumentar el número de miembros del Consejo Directivo de cinco a siete debe presentar una aplicación ante la Comisión del Condado de Reorganización de Distritos Escolares (Comisión del Condado) para aprobación. Si la Comisión del Condado aprueba la aplicación del distrito, el Código de Educación de California sección 5020, requerirá una elección para aprobar el aumento de miembros del Consejo Directivo. Con el fin de evitar los costos asociados con una elección y para asegurar la implementación oportuna, el Consejo Directivo está considerando una excepción del SBE para este reguisito de elección, así como también para otras porciones de otras secciones del Código de Educación relacionadas con el proceso de aumentar a siete miembros, incluyendo, pero no limitados a las secciones 5022 y 5091 del Código de Educación. Si la excepción es otorgada por el SBE, no habrá elección para aprobar el aumento del número de miembros del Consejo Directivo y la decisión de la Comisión del Condado en la aplicación del distrito, será la final. (Por favor tome en cuenta que, en 2020, el SBE otorgó al distrito una excepción similar para eximir los requisitos relacionados con la transición del distrito a elecciones por zona de fideicomiso. Aunque el distrito considera que la excepción de 2020 fue suficiente para también eximir los requisitos relacionados con el aumento de miembros del Consejo Directivo, por mayor precaución, si el Consejo Directivo vota a favor de aumentar el número de miembros al Consejo Directivo de cinco a siete, el Consejo Directivo también considerará obtener esta excepción.)

El 27 de julio, 2021, el Consejo Directivo celebrará una audiencia pública para recibir aportes de la comunidad acerca del aumento de miembros del Consejo Directivo de cinco a siete, en anticipación de presentar una aplicación ante la Comisión del Condado. La reunión del Consejo Directivo iniciará a las 6:30 p.m. en la Sala de Reuniones del Distrito (Board Room), 3738 Walnut Avenue, Carmichael, CA. El público en general podrá observar la reunión en vivo vía YouTube. Los miembros del público pueden acceder a YouTube desde una computadora, teléfono móvil o tableta ingresando a https:// www.youtube.com/user/SanJuanUnified. Los comentarios públicos pueden realizarse personalmente durante la audiencia pública o ser enviados electrónicamente como comentarios públicos escritos, de la siguiente manera:

Presentación de comentarios públicos en línea. Los comentarios por escrito pueden ser presentados utilizando el formulario de comentarios públicos que encuentra en el sitio web https://www.sanjuan.edu/boardmeeting. Los comentarios recibidos hasta las 6:00 p.m. del 27 de julio, 2021 serán entregados a los miembros del Consejo Directivo previo a la audiencia y podrán ser leidos, para el registro, durante la audiencia. Para esta reunión especial, todos los comentarios escritos recibidos a través del formulario de comentarios públicos serán leidos para el registro durante la reunión, sujetándose a los límites de tiempo establecidos por el Estatuto del Consejo Directivo 9323.

Durante esta reunión especial, únicamente se permitirá comentarios sobre asuntos descritos en la agenda previo la consideración del asunto. Comentarios públicos acerca de otros asuntos que no se encuentran en la agenda, deberán ser presentados durante la próxima reunión regular del Consejo Directivo que se llevará a cabo el 10 de agosto, 2021. Todos los comentarios públicos estarán limitados a dos (2) minutos o aproximadamente a 1,500 caracteres. Cualquier porción de un comentario que se extienda más allá de los dos (2) minutos o los 1,500 caracteres aproximadamente, no podrá ser leída debido a la restricción de tiempo. Todos los comentarios por escrito que no se hayan leído para el registro, serán entregados a los miembros del Consejo Directivo para su revisión, siempre y cuando estos hayan sido entregados antes de la conclusión de la reunión. Por favor, tome en cuenta que los comentarios públicos por escrito, incluyendo su nombre, pueden ser parte de información pública.

Traducción/Interpretación. Se pondrá a disposición servicios de traducción e interpretación solicitados con anticipación. Si desea utilizar estos servicios, por favor notifique al distrito llamando al (916) 971-7111 o escribiendo a stephanie.cunningham@sanjuan.edu hasta el mediodía del 26 de julio, 2021. Esto permitirá la planificación del personal de traducción y de otros recursos.

Acomodaciones por discapacidad. Una persona con discapacidad puede contactar con la oficina del Consejo Directivo de Educación al (916) 971-7111 o enviar un correo electrónico a stephanie.cunningham@sanjuan.edu, por lo menos con 48 horas de anticipación previo a la reunión, para solicitar la agenda y otros documentos distribuidos en un formato alternativo o solicitar modificaciones o acomodaciones relacionadas con la discapacidad, incluyendo ayudas o servicios auxiliares, para poder participar en la audiencia pública del Consejo Directivo.

Si tiene preguntas, por favor contacte con el Distrito al (916) 971-7111.

W00000000 Publication Dates VI.A.81.

NOTICE OF PUBLIC HEARING

The San Juan Unified School District Board of Education recently adopted Resolution #3059, declaring its criteria for developing trustee-area boundaries as it transitions from at-large to by-trustee area Board elections. Notice is hereby given that a public hearing will be held on Tuesday, July 27, 2021, by the San Juan Unified School District Board of Education to receive input from the community on the proposed trustee area maps.

The public hearing is scheduled as follows:

DATE	TIME	LOCATION
July 27, 2021	6:30 p.m. or	San Juan Unified School District Board Room
	thereafter	3738 Walnut Avenue, Carmichael, CA

The San Juan Unified School District's Board of Education is currently elected under an "at-large" election system, where board members are elected by voters of the entire District. Board members are elected in even-numbered years and serve staggered, four-year terms, such that the next election for two board members is scheduled for November 2022, with the remaining board member seats scheduled for election in November 2024. On March 10, 2020, the board adopted Resolution #2982, declaring its intent to transition from at-large to by-trustee area board elections, where each board member must reside within the designated trustee area boundary, and is elected only by the voters in that trustee area.

On March 31, 2020, the district's demographer presented information on the process and potential criteria for drawing the trustee-area boundary maps. At the April 14, 2020, meeting, the superintendent pulled the presentation and the second of two statutorily required hearings to evaluate the Governor's Executive Order N-48-20, signed April 9, 2020, and the effect it would have on the district's transition process. At the April 28, 2020, meeting, the board adopted Resolution No. 2991, declaring an intent to temporarily postpone hearings related to the board's transition to by-trustee area elections until such time as neither state nor local public health officials recommend or impose social distancing measures due to the COVID-19 pandemic. On June 11, 2021, the Governor executed Executive Order N-08-21, which stated "The following provisions [which include Executive Order N-48-20] shall remain in place and shall have full force and effect through June 30, 2021, upon which time they will expire subject to individual conditions described in the enumerated paragraphs." On July 1, 2021, the district's demographer presented information on the process and potential criteria for drawing the trustee-area boundary maps, and the board held the second of two statutorily required hearings to receive input from the community on the trustee-area map creation process and elections sequence, pursuant to Elections Code section 10010(a)(1). On July 13, 2021, the Board held the first public hearing to receive input from the community on the proposed trustee-area boundary maps. On July 14, 2021, and July 15, 2021, the district held community meetings throughout the District, offering the opportunity to learn more about the process, review proposed maps, and provide feedback that will be shared with the board for their consideration.

On July 27, 2021, the board will hold a presentation of the draft maps. Following the presentation, the board will hold a public hearing to receive input from the community on the proposed trustee-area maps, and make a recommendation on a map to bring forward to the County Committee on School District Reorganization. The board meeting will begin at 6:30 p.m. at the San Juan Unified School District Board Room, 3738 Walnut Avenue, Carmichael, CA. Members of the public can observe the board meeting live via YouTube. Members of the public can access YouTube from a computer, mobile device or tablet at https://www.youtube.com/user/SanJuanUnified. Public comments may be made in person during the board meeting or written comments may be made electronically, as follows:

Online Submission of Public Comment. Written public comment may be submitted using the public comment form located on the district website at https://www.sanjuan.edu/boardmeeting. Comments received by 6:00 p.m., on July 27, 2021, will be provided to the members of the board prior to the meeting and may be read on the record during this meeting. For this special meeting, all written comments received through the public comment form will be read on the record during the meeting subject to the time limits established in Board Bylaw 9323.

During this special meeting, public comment will only be permitted on item(s) described in this agenda prior to consideration of the item. Public comments regarding other items that are not on the agenda should be offered during the next regular board meeting scheduled for August 10, 2021. All public comments will be limited to two (2) minutes or approximately 1,500 characters. Any portion of a comment extending past two (2) minutes or the approximate 1,500-character limit may not be read aloud due to time restrictions. All written comments that are not read into the record will be provided to the board members for review, provided that such comments are received prior to the end of the meeting. Please be aware that written public comments, including your name, may become public information.

Translation/Interpretation. Translation and interpretation services will be made available upon request with advance notice. If you wish to utilize these services, please notify the district at (916) 971-7111, or stephanie.cunningham@sanjuan.edu by noon on July 26, 2021. This allows for the scheduling of appropriate translation staff and other resources.

Disability Accommodations. A person with a disability may contact the Board of Education office at (916) 971-7111 or e-mail stephanie.cunningham@sanjuan.edu at least 48 hours before the scheduled board meeting to request receipt of an agenda and other distributed writings in an appropriate alternative format or to request disability-related modifications or accommodations, including auxiliary aids or services, in order to participate in the public board meeting

If you have any questions, please contact the District at (916) 971-7111.

NOTIFICACION DE AUDIENCIA PUBLICA

El Consejo Directivo de Educación de San Juan Unified School District adoptó recientemente la Resolución #3059, emitiendo su criterio para desarrollar límites de zonas de fideicomiso conforme realiza la transición de elecciones generales (at large) a elecciones por zona de fideicomiso (by-trustee). Por la presente, el Consejo Directivo de Educación de San Juan Unified School District notifica que se llevará a cabo una audiencia pública el martes, 27 de julio, 2021, para recibir el aporte de la comunidad sobre los mapas de zona de fideicomiso propuestos.

La audiencia pública está programada como sigue:

 FECHA
 HORA
 LOCALIZACIÓN

 27 de julio, 2021
 6:30 p.m. o más tarde
 Sala de reuniones de San Juan Unified
 School District (Board Room)

 3738 Walnut Avenue, Carmichael, CA

El Consejo Directivo Escolar de San Juan Unified School District es actualmente elegido bajo un sistema de elecciones generales (at large), en donde los miembros del Consejo Directivo son elegidos por electores de todo el distrito. Los miembros del Consejo Directivo son elegidos en años pares y sirven por períodos sucesivos, por un plazo de cuatro años, de tal forma que la próxima elección de dos miembros del Consejo Directivo está planificada para noviembre 2022, con el restante de los escaños planificados para la elección de noviembre 2024. El 10 de marzo, 2020, el Consejo Directivo adoptó la Resolución #2982, manifestando su intención de hacer la transición de elecciones generales (at large) a elecciones por zona de fideicomiso, en donde se estipula que cada miembro del Consejo Directivo debe residir dentro de los limites de la zona de fideicomiso designada y ser elegido solamente por los electores de esa zona de fideicomiso.

El 31 de marzo, 2020, el demógrafo del distrito presentó información acerca del proceso y el criterio potencial para trazar los límites de las zonas de fideicomiso. En la reunión del 14 de abril, 2020, el superintendente interrumpió la presentación y la segunda audiencia, de las dos requeridas, para evaluar la orden ejecutiva del gobernador N-48-20, firmada el 9 de abril, 2020 y su impacto en el proceso de transición del distrito. En la reunión del 28 de abril, 2020, el Consejo Directivo adoptó la Resolución No. 2991, declarando la intención de posponer temporalmente las audiencias relacionadas con la transición a elecciones por zona de fideicomiso, hasta que ni el estado, ni los oficiales locales de la salud, recomienden o impongan medidas de distanciamiento social debido a la pandemia COVID-19. El 11 de junio, 2021, el gobernador puso en efecto la Orden Ejecutiva N-08-21, que establece que "Las siguientes provisiones [que incluyen la Orden Ejecutiva N-48-20] deben permanecer en plena validez y efecto hasta el 30 de junio, 2021, el demógrafo del distrito presentó información del proceso y el criterio potencial para trazar los límites de los mapas de las zonas de fideicomiso y el Consejo Directivo información del proceso y el criterio potencial para trazar los límites de los mapas de las zonas de fideicomiso y el Consejo Directivo lievó a cabo ia segunda audiencia obligatoria para recibir el aporte de la comunidad sobre el proceso de la sección de los mapas de las zonas de fideicomiso y el consejo Directivo (el so mapas de las zonas de fideicomiso y el consejo Directivo (el so mapas de las zonas de fideicomiso y el consejo Directivo (el so mapas de las zonas de fideicomiso y el consejo Directivo (el so mapas de las zonas de fideicomiso y el consejo Directivo (el so mapas de las zonas de fideicomiso y el consejo Directivo (el so mapas de las zonas de fideicomiso y el consejo Directivo (el so mapas de las zonas de fideicomiso y el consejo Directivo (el so mapas de las zonas de fideicomiso y la secuencia de las el

El 13 de julio, 2021, El Consejo Directivo llevó a cabo la primera audiencia pública para recibir el aporte de la comunidad sobre la presentación de los borradores de los mapas por zona de fideicomiso propuestos. El 14 de julio y el 15 de julio, 2021, el distrito llevó a cabo reuniones con la comunidad a lo largo del distrito, ofreciendo la oportunidad para aprender más acerca del proceso, revisar mapas propuestos y recibir comentarios que serán compartidos con el Consejo Directivo para su consideración.

El 27 de julio, 2021, el Consejo Directivo hará una presentación de los borradores de los mapas. Después de la presentación, el Consejo Directivo llevará a cabo una audiencia pública para recibir el aporte de la comunidad sobre los mapas propuestos por zona de fideicomiso y recomendar un mapa para presentario ante la Comisión del Condado de Reorganización de Distritos Escolares. La reunión del Consejo Directivo iniciará a las 6:30 p.m. en el salón de reuniones (Board Room) de San Juan Unified School District, 3738 Walnut Avenue, Carmichael, CA. El público podrá presenciar la reunión en vivo vía YouTube. El público podrá acceder a YouTube desde una computadora, teléfono móvil o tableta, ingresando a https://www.youtube.com/user/SanJuanUnified. Los comentarios públicos pueden realizarse personalmente durante la audiencia pública o ser enviados electrónicamente como comentarios escritos, de la siguiente manera:

Presentación de comentarios públicos en línea. Los comentarios por escrito pueden ser presentados utilizando el formulario de comentarios públicos que encuentra en el sitio web https://www.sanjuan.edu/boardmeeting. Los comentarios recibidos hasta las 6:00 p.m. del 27 de julio, 2021 serán entregados a los miembros del Consejo Directivo previo a la audiencia y podrán ser leidos, para el registro, durante la audiencia. Para esta reunión especial, todos los comentarios escritos recibidos a través del formulario de comentarios públicos serán leidos para el registro durante la reunión, sujetándose a los límites de tiempo establecidos por el Estatuto del Consejo Directivo 9323.

Durante esta reunión especial, únicamente se permitirá comentarios sobre asuntos descritos en la agenda previo la consideración del asunto. Comentarios públicos acerca de otros asuntos que no se encuentran en la agenda, deberán ser presentados durante la próxima reunión regular del Consejo Directivo que se llevará a cabo el 10 de agosto, 2021. Todos los comentarios públicos estarán limitados a dos (2) minutos o aproximadamente a 1,500 caracteres. Cualquier porción de un comentario que se extienda más allá de los dos (2) minutos o los 1,500 caracteres aproximadamente, no podrá ser leída debido a la restricción de tiempo. Todos los comentarios por escrito que no se hayan leído para el registro, serán entregados a los miembros del Consejo Directivo para su revisión, siempre y cuando estos hayan sido entregados antes de la conclusión de la reunión. Por favor, tome en cuenta que los comentarios públicos por escrito, incluyendo su nombre, pueden ser parte de información pública.

Bajo la ley Ralph M. Brown, el Consejo Directivo no puede responder a comentarios individuales o preguntas relacionadas a asuntos que no estén en la agenda; sin embargo, el Consejo Directivo escucha atentamente todos los comentarios públicos y aprecia el aporte y participación de la comunidad.

Traducción/Interpretación. Se pondrá a disposición servicios de traducción e interpretación solicitados con anticipación. Si desea utilizar estos servicios, por favor notifique al distrito llamando al (916) 971-7111 o escribiendo a stephanie.cunningham@sanjuan.edu hasta el mediodía del 26 de julio, 2021. Esto permitirá la planificación del personal de traducción y de otros recursos.

Acomodaciones por discapacidad. Una persona con discapacidad puede contactar con la oficina del Consejo Directivo de Educación al (916) 971-7111 o enviar un correo electrónico a stephanie.cunningham@sanjuan.edu, por lo menos con 48 horas de anticipación previo a la reunión, para solicitar la agenda y otros documentos distribuidos en un formato alternativo o solicitar modificaciones o acomodaciones relacionadas con la discapacidad, incluyendo ayudas o servicios auxillares, para poder participar en la audiencia pública del Consejo Directivo.

Si tiene preguntas, por favor contacte con el Distrito al (916),971,7111. W00000000 Publication Dates

Legals

NOTICE OF PUBLIC HEARING

The San Juan Unified School District Board of Education recently adopted Resolution #3059, declaring its criteria for developing trustee-area boundaries as it transitions from at-large to by-trustee area Board elections. Notice is hereby given that a public hearing will be held on Tuesday, July 13, 2021, by the San Juan Unified School District Board of Education to receive input from the community on the proposed trustee area maps.

The public hearing is scheduled as follows:

DATE	TIME	LOCATION
Tuesday, July 13, 2021	6:30 p.m. or	San Juan Unified School District
	thereafter	Board Room 3738 Walnut Avenue, Carmichael, CA

The San Juan Unified School District's Board of Education is currently elected under an "at-large" election system, where board members are elected by voters of the entire District. Board members are elected in even-numbered years and serve staggered, four-year terms, such that the next election for two board members is scheduled for November 2022, with the remaining board member seats scheduled for election in November 2024. On March 10, 2020, the board adopted Resolution #2982, declaring its intent to transition from at-large to by-trustee area board elections, where each board member must reside within the designated trustee area boundary, and is elected only by the voters in that trustee area.

On March 31, 2020, the district's demographer presented information on the process and potential criteria for drawing the trustee-area boundary maps. At the April 14, 2020, meeting, the superintendent pulled the presentation and the second of two statutorily required hearings to evaluate the Governor's Executive Order N-48-20, signed April 9, 2020, and the effect it would have on the district's transition process. At the April 28, 2020, meeting, the board adopted Resolution No. 2991, declaring an intent to temporarily postpone hearings related to the board's transition to by-trustee area elections until such time as neither state nor local public health officials recommend or impose social distancing measures due to the COVID19 pandemic. On June 11, 2021, the Governor executed Executive Order N-08-21, which stated "The following provisions [which include Executive Order N-48-20] shall remain in place and shall have full force and effect through June 30, 2021, upon which time they will expire subject to individual conditions described in the enumerated paragraphs." On July 1, 2021, the district's demographer presented information on the process and potential criteria for drawing the trustee-area boundary maps, and the board held the second of two statutorily required hearings to receive input from the community on the trustee-area map creation process and elections sequence, pursuant to Elections Code section 10010(a)(1).

On July 13, 2021, the Board will hold a presentation on drafts of proposed trustee-area boundary maps. Following the presentation, the board will hold a public hearing to receive input from the community on the proposed trustee-area maps. The board meeting will begin at 6:30 p.m. at the San Juan Unified School District Board Room, 3738 Walnut Avenue, Carmichael, CA. Members of the public can observe the board meeting live via Youtube. Members of the public can access Youtube from a computer, mobile device or tablet at https://www.youtube.com/user/SanJuanUnified. Public comments may be made in person during the board meeting or written comments may be made electronically, as follows:

Online Submission of Public Comment. Written public comment may be submitted using the public comment form located on the district website at https://www.sanjuan.edu/boardmeeting. Comments received by 6:00 p.m., on July 13, 2021, will be provided to the members of the board prior to the meeting. Comments received after 6:00 p.m., on July 13, 2021, may be read on the record during this meeting.

During this special meeting, public comment will only be permitted on item(s) described in this agenda prior to consideration of the item. Public comments regarding other items that are not on the agenda should be offered during the next regular board meeting scheduled for August 10, 2021. All public comments will be limited to two (2) minutes or approximately 1,500 characters. Any portion of a comment extending past two (2) minutes or the approximate 1,500-character limit may not be read aloud due to time restrictions. All written comments that are not read into the record will be provided to the board members for review, provided that such comments are received prior to the end of the meeting. Please be aware that written public comments, including your name, may become public information.

Under the Ralph M. Brown Act, the Board is unable to respond to any individual comments or questions regarding items not on the agenda; however, the board listens carefully to all public comments and appreciates community input and participation.

Translation/Interpretation. Translation and interpretation services will be made available upon request with advance notice. If you wish to utilize these services, please notify the district at (916) 971-7111, or stephanie.cunningham@sanjuan.edu by noon on July 12, 2021. This allows for the scheduling of appropriate translation staff and other resources.

Disability Accommodations. A person with a disability may contact the Board of Education office at (916) 971-7111 or e-mail stephanie.cunningham@sanjuan.edu at least 48 hours before the scheduled board meeting to request receipt of an agenda and other distributed writings in an appropriate alternative format or to request disability-related modifications or accommodations, including auxiliary aids or services, in order to participate in the public board meeting

If you have any questions, please contact the District at (916) 971-7111. IPL0031564 Jul 9 2021

VI.A.84.



NOTIFICACION DE AUDIENCIA PUBLICA

El Consejo Directivo de Educación de San Juan Unified School District adoptó recientemente la Resolución #3059, emitiendo su criterio para desarrollar límites de zonas de fideicomiso conforme realiza la transición de elecciones generales (at large) a elecciones por zona de fideicomiso (by-trustee). Por la presente, el Consejo Directivo de Educación de San Juan Unified School District notifica que se llevará a cabo una audiencia pública el martes, 13 de julio, 2021, para recibir el aporte de la comunidad sobre los mapas de zona de fideicomiso propuestos.

La audiencia pública está programada como sigue:

<u>FEÇHA</u>	<u>HORA</u>
Martes, 13 de julio, 2021	6:30 p.m. o
· · ·	desnués

LOCALIZACIÓN o Sala de reunions de San Juan Unified School District (Board Room) 3738 Walnut Avenue, Carmichael, CA

El Consejo Directivo Escolar de San Juan Unified School District es actualmente elegido bajo un sistema de elecciones generales (at large), en donde los miembros del Consejo Directivo son elegidos por electores de todo el distrito. Los miembros del Consejo Directivo son elegidos en años pares y sirven por períodos sucesivos, por un plazo de cuatro años, de tal forma que la próxima elección de dos miembros del Consejo Directivo está planificada para noviembre 2022, con el restante de los escanios planificados para la elección de noviembre 2024. El 10 de marzo, 2020, el Consejo Directivo adoptó la Resolución #2982, manifestando su intención de hacer la transición de elecciones generales (at large) a elecciones por zona de fideicomiso, en donde se estipula que cada miembro del Consejo Directivo debe residir dentro de los límites de la zona de fideicomiso designada y ser elegido solamente por los electores de esa zona de fideicomiso.

El 31 de marzo, 2020, el demógrafo del distrito presentó información acerca del proceso y el criterio potencial para trazar los límites de las zonas de fideicomiso. En la reunión del 14 de abril, 2020, el superintendente interrumpió la presentación y la segunda audiencia, de las dos requeridas, para evaluar la orden ejecutiva del gobernador N-48-20, firmada el 9 de abril, 2020 y su impacto en el proceso de transición del distrito. En la reunión del 28 de abril, 2020, el Consejo Directivo adoptó la Resolución No. 2991, declarando la intención de posponer temporalmente las audiencias relacionadas con la transición a elecciones por zona de fideicomiso, hasta que ni el estado, ni los oficiales locales de la salud, recomienden o impongan medidas de distanciamiento social debido a la pandemia COVID-19. El 11 de junio, 2021, el gobernador ejecutiva la Orden Ejecutiva N-08-21, que establece que "Las siguientes provisiones [que incluyen la Orden Ejecutiva N-48-20] deben permanecer en plena validez y efecto hasta el 30 de junio, 2021, momento en el que expira en función de condiciones individuales descritas en los párrafos enumerados." El 1 de julio, 2021, el demógrafo del distrito presentó información del proceso y el criterio potencial para trazar los límites de los mapas de las zonas de fideicomiso y la secuencia de las elecciones, referente al Código de Elecciones esección 10010(a)(1).

El 13 de julio, 2021, el Consejo Directivo llevará a cabo una presentación de los borradores propuestos de los mapas por zona de fideicomiso. Después de la presentación, el Consejo Directivo celebrará una audiencia pública para recibir comentarios de la comunidad acerca de los mapas propuestos por zona de fideicomiso. La reunión del Consejo Directivo iniciará a las 6:30 p.m. en el salón de reuniones (Board Room) de San Juan Unified School District, 3738 Walnut Avenue, Carmichael, CA. Miembros del público pueden presenciar la reunión en vivo por Youtube. Los miembros del público pueden acceder a Youtube a través de una computadora, teléfono móvil o tableta, ingresando a https://www.youtube.com/ user/SanJuanUnified. Los comentarios públicos pueden realizarse personalmente durante la audiencia pública o enviar electrónicamente, comentarios escritos, de la siguiente manera:

Presentación de comentarios públicos en línea. Los comentarios por escrito pueden ser presentados utilizando el formulario de comentarios públicos que encuentra en el sitio web https://www.sanjuan.edu/boardmeeting. Los comentarios recibidos hasta las 6:00 p.m. del 13 de julio, 2021, serán entregados a los miembros del Consejo Directivo previo a la audiencia. Los comentarios recibidos después de las 6:00 p.m. del 13 de julio, 2021, podrán ser leidos durante la audiencia, para el registro.

Durante esta reunión especial, únicamente se permitirá comentarios sobre asuntos descritos en la agenda previo a la consideración del asunto. Comentarios públicos acerca de otros asuntos que no se encuentran en la agenda, deberán ser presentados durante la próxima reunión regular del Consejo Directivo que se llevará a cabo el 10 de agosto, 2021. Todos los comentarios públicos estarán limitados a dos (2) minutos o aproximadamente a 1,500 caracteres. Cualquier porción de un comentario que se extienda más allá de los dos (2) minutos o los 1,500 caracteres aproximadamente, no podrán ser leidos debido a la restricción de tiempo. Todos los comentarios por escrito que no se hayan leido para el registro, serán entregados a los miembros del Consejo Directivo para su revisión, siempre y cuando estos hayan sido entregados antes de la conclusión de la reunión. Por favor, tome en cuenta que los comentarios públicos por escrito, incluyendo su nombre, pueden ser parte de información pública.

Bajo la ley Ralph M. Brown, el Consejo Directivo no puede responder a comentarios individuales o preguntas relacionadas a asuntos que no estén en la agenda; sin embargo, el Consejo Directivo escucha atentamente todos los comentarios públicos y aprecia el aporte y participación de la comunidad.

Traducción/Interpretación. Se pondrá a disposición servicios de traducción e interpretación solicitados con anticipación. Si desea utilizar estos servicios, por favor notifique al distrito llamando al (916) 971-7111 o escribiendo a stephanie.cunningham@sanjuan.edu hasta el mediodía del 12 de julio, 2021. Esto permitirá la planificación del personal de traducción y de otros recursos.

Acomodaciones por discapacidad. Una persona con discapacidad puede contactar con la oficina del Consejo Directivo de Educación al (916) 971-7111 o enviar un correo electrónico a stephanie.cunningham@sanjuan.edu, por lo menos con 48 horas de anticipación previo a la reunión, para solicitar la agenda y otros documentos distribuidos en un formato alternativo o solicitar modificaciones o acomodaciones relacionadas con la discapacidad, incluyendo ayudas o servicios auxiliares, para poder participar en la audiencia pública del Consejo Directivo.

Si tiene preguntas, por favor contacte con el Distrito al (916) 971-7111.

VI.A.85.

NOTICE OF PUBLIC HEARING

The San Juan Unified School District's Board Of Education recently adopted Resolution #29892, doclaring its intent to transition from at-large to by-trustee area board elections. Notice is hereby given that a telephonic public hearing will be held on Tuesday April 14, 2020, by the San Juan Unified School Destric 's Board of Education to receive input from the community on the trustee area map creation process.

The public hearing is scheduled as follows:

DATE	TIME	LOCA	TION
Tuesday, April 14, 2020 School Dis- Cally	6:30 p.m. or thereafter	San	Juan Undied that Telephoni-

The San Juan Unified School District's Board of Education is currently elected under an "at-large" election system, where board members are elected by voters of the entire District. Beard members are elected in even-numbered years and serve staggered, four-year terms, such that the next election for three beard members is scheduled for November 2020, with the remaining board member seats scheduled for November 2022, with the remaining board member seats scheduled for November 2022. On March 10, 2020, the beard adopted Resolution #2882, declaring its intent to transition from atfarge to by-rustee area cand elections, where each board member must reside within the designated trustee area boundary, and is elected only by the veters in that toutee area.

On March 31, 2020, the district's demographers presented information on the process and potential criteria for drawing the trustee area boundary maps. Following the presentation, the board held the first of two statutorily required hearings to receive input from the community on the trustee-area map creation process and sequencing of elections, pursuant to Elections Code section 10010(a)(1). On April 14, 2020, the board will again consider information on the process and potential criteria for drawing the trustee area boundary maps, and will held the second of two statutorily required hearings to receive input from the community on the trustee-area map creation process and sequencing of elections, pursuant to Elections Code section 10010(a)(1). At the close of the hearing the Board will consider adopting a resolution that will establish criteria to guide the demographer and district staff in the development of draft trustee area maps for board and public consideration.

The district is taking all necessary steps to prevent and mitigate the effects of COVID-19. Therefore, in the interest of public health, this Board of Education meeting will be held telephonically. All board members, staff and others presenting at the meeting will be calling in via the Zoom video conferencing platform from separate locations. Given the need to ensure the health and safety of the staff and the public as a whole, physical attendance by the public cannot be accommodated; however, the distinct is making significant efforts to ensure public participation during this Board of Education meeting, and has taken the following steps to assist the public in accessing the meeting:

1. E-mail Submission of Public Comment. Public Comments may be emailed to boardcomment@sanjuan.edu. If you are commenting on an agendized item, please identify the agenda item the comment addresses, including the agenda item number and title, in the subject line. If you wish to submit a public omment on more than one agenda item, please send a separate e-mail for each item on which you are commenting. Comments received by 8:00 p.m. on April 14, 2020, will be provided to the members of the board in writing prior to the meeting. Comments received after 8:00 p.m. on April 14, 2020, will be read on the record during this meeting.

All public comments via e-mail submission will be fimited to two (2) minutes or approximately 300 words. Any partian of a comment extending past two (2) minutes or the approximate 300 word limit may not be read aloud due to time restrictions. All written comments that are not read into the record will be provided to the baard members for review, provided that such comments are received prior to the end of the meeting. Please be aware that written public comments, including your name, may become public information.

Under the Ratph M. Brown Act, the Board is unable to respond to any individual comments or questions regarding items not on the agenda; however, the board listens carefully to all public comments and appreciates community input and participation.

 Zoom Video Conferencing. Members of the public can make public comments via the Zoom conferencing platform. Members of the public can access Zoom from a computer, mebile downee or tablet at www.sanjuan.edu/opn114. All public comments will be timited to two [2] minutes.

3. Translation/interpretation. Translation and interpretation sorvices will be made available upon request with advance notice. If you wish to utilize these services, please notify the district at (916) 971-7111. or stephania.cunningha m@sanjuan.edu by noon on April 133, 2020. This allows for the scheduling of appropriate translation staff and other resources.

4. Disability Accommodations. A person with a disability may contact the Board of Education office at (916) 971-7111 or e-mail stephania.cunningham@sanju an.edu at least 48 hours before the scheduled board meeting to request receipt of an agenda and other distributed writings in an appropriate attemative format or to request disability-related modifications or obcommodations, including auxiliary aids or services, in order to participate in the public board meeting.

If you have any questions, please contact the District at (916) 971-7111.

AVISO DE AUDIENCIA PÚBLICA

El Consejo de Educación del Distrato Escolar Unificado de San Juan recientamente adoptó la Resolución #2982, declarando su intención de hacer la transición de las elecciones del Consejo de área ganeral a área de tideicomiserios. Por la presente se da aviso de que se llevará a cabo una eudiencia pública teletónica el martes 14 de abril de 2020 por el Consejo de Educación del Distrito Escolar Unificado de San Juan para recibir aportes de la comunidad en el proceso de creación del mapa del área del fideicomisario.

La audiencia pública está pr	ogramada de la siguiente	manera:
FECHA	HORA	LUGAR
Martes, 14 de abril, 2020	6:30 p.m. o después	Distrito Escolar Unificado de San Juan telefónicamente

El Pasania da Eduanaida dal Diatetra Essante Elsifianda da Con luse an elasid 12.36.43PM

44/2020

Li consejo de Educación de losinio Lacion diancado de San Juan es elegido actualmente bajo un sistema electoral "en general", donde los miembros del Consejo son elegidos por los votantes de todo el Distrito. Los miembros del Consejo se eligen en años pares y sirven por periodos escatonados de cuatro años, de moso que la próxima elección para tres miembros del Consejo está programada para noviembre de 2020, y los escaños restantes para los miembros del Consejo están programados para noviembre de 2022. El 10 de marzo de 2020, el Consejo acopto la Resolución # 2882, dectarando su intención de hacer la transición de las elecciones del Consejo en general a las del ideicomisario, donde cada miembro del Consejo debe residir dentro del limite designado del área de fideicomisanos, y es elegido solo por los volantes en esa area de fideicomisanos.

El 31 de marzo de 2020, los demógrafos del Distrito presentaron información sobre el proceso y los posibles criterios para dibujar los mapas de timites del área del administrador. Después de la presentación, el Consejo llevo a cabo la primera de las dos audiencias tegates requeridas para recibir aportes de la comunidad sobre el proceso de transión del mapa del àrea de fideicomisarios y la secuencia de las sectiones, de conformidod con el Código de Elecciones sección 10010 (a)11. El 14 de abril de 2020, el Consejo considerará dibujar los mapes de límites del àrea del fideicomisarios y la secuencia sobre el proceso de creación del mapa del área del área de a dibujar los mapes de límites del àrea del fideicomisario, y realizará la segunda de las dos audiencias requeridas por ley para recibir aportes de la comunidad sobre el proceso de conformidad con el Código de Elecciones de elecciones, de conformidad con el Código de Elecciones sección 10010 (a) (1). Al cierre de la audiencia, el Consejo considerará la adopción de una resolución que establecerá criterios para guíar al dendigator y al escuencia sanción que establecerá criterios para guíar al dendigato y al pensonal del distinto en el desarrollo de los borradores de los mapas del área de fideicomisarios para la consideración del Consejo y el público.

El distrito está tomando todas las medidas necesarias para prevenir y mitigar los efectos de COVID-19. Por lo tanto, en interés de la salud pública, esta reunión del Consejo de Educación se llevará a cabo telefónicamente. Todas los miambros del Consejo, el personal y otras personas que se presenten en la reunión llamarán a través de la plataforma de videoconferencia Zoom desde ubcaciones separadas. Dada la necesidad de garantizar la solud y la segundad del personal y del público en goneral, no se pueços atender la asistencia física del público es embargo, ol distrito está haciendo esfuerzos significativos para garantizar la participación pública durante esta reunón del Consejo de Educación, y ha tamado los siguientes pasos para ayudar al público a acceder a la reunión;

1. Envía comentanos públicos por correo electrónico. Los comentarios públicos pueden enviarse per correo electrónico a boardeomment@sanjuan.edu. Si está comentando sobre un elemento que está programado, identifique el elemento de la agenda al que se dinge el comentario, includo el número y títuto del elemento de la agenda, en la tinea de asunto. Si desea enviar un comentano público sobre más de un elemento de la agenda, envia fun comentano público sobre más de un elemento de la agenda, envia un comentano público sobre entes de elemento sobre el que está ocomentando. Comentanos recedidos antes de las 6:00 p.m. el 14 de abril de 2020, se proporcionará a los miembros del casejo por escarado para catello por escara fuelo de la escrito antes de la reunión. Comentanos recibidos de las 6:00 p.m. el 14 de abril de 2020, se lesrán en el registro durante esta reunión.

Todos los comentarios públicos por correo electrónico se limitarán a dos (2) minutos o aproximadamente 300 palabras. Cualquier parte de un comentario que se extienda más alá de los dos (2) minutos o el limita aproximado de 300 palabras posatemente no se podrán leer en voz alta debido a restriceiones de tiempo. Todos los comentarios escritos que no se lean en el registro se proporcionarán a los miembros del Consejo para su ravisión, siempre que dichos comentarios se reciban entes del final de la reunión. Por favor, tenga en cuenta que los comentarios públicos escritos, incluido su nombre, pueden convertirse en información públicos.

Según la Ley Relph M. Brown, el Consejo no puede responder a ningún comentario o preguma individual sobre temas que no figuran en la egenda: sin embergo, el Consejo escucha atentamenta todos los comentarios públicos y aprecia los aportas y la participación de la comunidad.

2. Videoconterencia de Zoom. Los miembros del público pueden hacer comentarios públicos a través de la plataforma de conferencia Zoom. Los miembros del público pueden acceder a Zoom desde una computadora, dispositivo móvil o tableta en www.sanjuan.edu/april14. Tedas los comentarios públicos se limitarán a dos (2) minutos.

3. Traducción/Interpretación. Los servicios de traducción e interpretación estarán disponibles previa solicitud con previo aviso. Si desea utilizar estos servicios, notifique al distinto al 1916/1971-7111 o stephanie.cumingham@sanjus n.edu antes del mediodia del 13 de abril de 2020. Esto permite la programación del personal de traducción apropisdo y otros recursos.

4. Adaptaciones para Discapacitados. Una persona con discapacidad puede comunicarse con la oficina del Consejo de Educación al (316) 971-7111 o enviar un correo electrónico a stephenie.cunningiam@sanjuan.edu al menos 48 horas antes de la reunión programada del Consejo para solicitar la recopción de una agenda y otros escritos distribuidos en un formato allernativo apropiado o para solicitar modificaciones o adaptaciones relacionadas con la discapacidad, incluidas ayudas o servicios auxiliares, para participar en la reunión pública del Consejo.

Si tiene alguna pregunta, comuniquese con el Distrito al (918) 971-7111.

Ad Order Information

Ad Type SAC-Class Liner	Production Method AdBooker	Production Notes		
er <u>Ad Al</u>	tributes	Ad Released No	Pick Up	
Color				
	Placement		Times Run	Schedule Cost
	0300 - Legals Classified		1	\$646.66
		ices		
	<u>Placement</u>		Times Run	Schedule Cost
			1	\$100.00
the second se		ices		
	SAC-Class Liner	SAC-Class Liner AdBooker er Ad Attributes Color Placement nto Bee 0300 - Legals Classified ice Text Position C HEARING The Board recen 0301 - Legals & Public Not .com 0300 - Legals Classified ice Text Position .com 0300 - Legals Classified	SAC-Class Liner AdBooker er Ad Attributes Ad Released No Color Placement nto Bee 0300 - Legals Classified nice Text Position C HEARING The Board recen 0301 - Legals & Public Notices .com 0300 - Legals Classified .com 0300 - Legals Classified .com D300 - Legals Classified	SAC-Class Liner AdBooker ar Ad Attributes Ad Released No Pick Up Color No Times Run 1 hto Bee 0300 - Legals Classified Times Run 1 ice Text C HEARING The Board recen Position 0301 - Legals & Public Notices Times Run 1 com Placement 0300 - Legals Classified Times Run 1 ice Text C HEARING The Board recen Placement 0300 - Legals Classified Times Run 1

	NOTICE C	F PUBLIC HEARING
The Board recently adopted tions. A public hearing will b to receive input from the cor	e held on Tuesday March 3	ng its intent to transition from at-large to by-trustee area Board elec 31, 2020 by the San Juan Unified School District Board of Education map creation process.
The public hearing is schedu	led as follows:	
DATE Tuesday, March 31, 2020	TIME 6:30 p.m. or thereafter	LOCATION San Juan Unified School District Board Room 3738 Walnut Avenue, Carmichael, CA
Board members are elected staggered, four-year terms, the remaining Board memb Resolution #2982, declarin	by voters of the entire Dist such that the next election ers seats scheduled for el- g its intent to transition fr	tion is currently elected under an "at-large" election system, where rict. Board members are elected in even-numbered years and serve n for three Board members is scheduled for November 2020, with section in November 2022. On March 10, 2020 the Board adopted orm at-large to by-trustee area Board elections, where each Board boundary, and is elected only by the voters in that trustee area.
the trustee area boundary i	maps. Following the preser ne community on the truste	present information on the process and potential criteria for drawing tation, the Board will hold the first of two statutorily required hear becarea map creation process and election sequencing, pursuant to

Materials subject to the public hearing will be available at the public hearing, if you would like a copy of the materials prior to that time, contact the San Juan Unified School District Board of Education at 3738 Walnut Avenue, Carmichael, CA 95608, or call (916) 971-7111.

Ad Order Information

External Ad Numb	er <u>Ad</u>	Attributes	Ad Released No	Pick Up	
Ad Size X 39 li	<u>Color</u>				
Product SAC-The Sacrame	nto Bee	Placement 0300 - Legals Classified		<u>Times Run</u> 1	Schedule Cost \$741.11
Run Schedule Invo AVISO DE AUDIEN	<u>pice Text</u> NCIA PÚBLICA El Consejo a	Position 0301 - Legals & Public Notices			
Run Dates 03/27/2020					
Product SAC-upsell.sacbee	e.com	Placement 0300 - Legals Classified		<u>Times Run</u> 1	Schedule Cost \$100.00
Run Schedule Invo VISO DE AUDIEN	<u>pice Text</u> NCIA PÚBLICA El Consejo a	Position 0301 - Legals & Public Notices			
and the second					
<u>Run Dates</u> 03/27/2020					
-	AVISO DE	AUDIENCIA PÚBLICA			

La audiencia pública está programada de la siguiente manera:

FECHA	HORA	LUG,
Martes, 31 de marzo, 2020	6:30 p.m. o después	Sala
Martes, 31 de marzo, 2020	6:30 p.m. o despues	

LUGAR Sala de Juntas Del Distrito Escolar Unificado de San Juan 3738 Walnut Avenue, Carmichael, CA

El Consejo de Educación del Distrito Escolar Unificado de San Juan es elegido actualmente bajo un sistema electoral "en general", donde los miembros del Consejo son elegidos por los votantes de todo el Distrito. Los miembros del Consejo se eligen en años pares y sirven por periodos escalonados de cuatro años, de modo que la próxima elección para tres miembros del Consejo está programada para noviembre de 2020, y los escaños restantes para los miembros del Consejo están programados para noviembre de 2022. El 10 de marzo de 2020, el Consejo adoptó la Resolución # 2982, deciarando su intención de hacer la transición de las elecciones del Consejo en general a las del fideicomisario, donde cada miembro del Consejo debe residir dentro del límite designado del área de fideicomisarios, y es elegido solo por los votantes en esa área de fideicomisarios.

El 31 de marzo de 2020, los demógrafos del Distrito presentarán información sobre el proceso y los posibles criterios para dibujar los mapas de límites del área del administrador. Después de la presentación, el Consejo llevará a cabo la primera de las dos audiencias legales requeridas para recibir aportes de la comunidad sobre el proceso de creación del mapa del área de fideicomisarios y la secuencia de las elecciones, de conformidad con el Código de Elecciones sección 10010, subdivisión (a)(1).

Las personas que deseen hablar en frente del Consejo deben completar una tarjeta de orador, que estará disponible en la sala de juntas. Las tarjetas de orador completas deben ser dadas al representante de relaciones comunitarias; los oradores serán llamados en el orden en que se reciben las tarjetas. Cada persona que se dirija al Consejo tendrá un máximo de dos minutos para hablar para asegurarse de que todos los que deseen dirigirse al Consejo sobre este asunto sean escuchados.

Los materiales sujetos a la audiencia pública estarán disponibles en la audiencia pública. Si desea una copia de los materiales antes de ese momento, comuníquese con el Consejo de Educación del Distrito Escolar Unificado de San Juan al 3738 Walnut Avenue, Carmichael, CA 95608, o llame al (916) 971-7111.

THE SACRAMENTO BEE

Stay Connected » sacbee.com

ANYWHERE. ANYTIME. ANY DEVICE.



AFFIDAVIT OF PUBLICATION

Account #	Ad Number	Identification	PO	Amount	Cols	Depth
340382	0004581633	NOTICE OF PUBLIC HEARING A public hearing	Legal Notice	\$708.18	2	3.97 In

Attention: Stephanie Cunningham

SAN JUAN UNIFIED SCHL DIST 3738 WALNUT AVE CARMICHAEL, CA 95608

NOTICE OF PUBLIC HEARING

A public hearing will be held by the San Juan Unified School District Board of Education to consider whether to submit a waiver to the State Board of Education allowing, for implementation of by trustee area elections without the requirement of an election. At the conclusion of the public hearing, the board is expected to take action to seek the State Board of Education waiver.

The public hearing is scheduled as follows:

DATE

TIME LOCATION


Tuesday, March 10, 2020 6:30 p.m or San Juan Unified School District thereafter Board Room3738 Walnut Avenue, Carmichael, CA

At the Tuesday, March 10 meeting, the Board of Education will consider adopting a resolution to begin transitioning from at-large board member elections, where each trustee is elected by all voters within the District, to by-trustee area elections, where each trustee must reside within a designated trustee-area boundary, and is elected only by the voters in that trustee-area. A school district seeking to transition to a by-trustee area election system must submit an application to the local County Committee on School District Reorganization ("County Committee") for approval.

If the County Committee approves the school district's application, California Education Code section 5020 would require an election to approve the move to by-trustee area elections. To avoid the costs associated with an election and to ensure timely implementation, the Board of Education is considering seeking a waiver from the State Board of Education of this election requirement, as well as certain other Education Code sections related to the election requirement. If the waiver is granted by the State Board of Education, no election to approve the change to by-trustee area elections will take place, and the County Committee's decision on the District's application will be final.

Individuals wishing to speak before the board are asked to fill out a speaker card, which will be available in the board room. Completed speaker cards need to be submitted to the community relations representative: speakers will be called in the order in which the cards are received. Each individual addressing the board will have a maximum of two minutes to speak to ensure that all who wish to address the board on this matter will be heard.

Materials subject to the public hearing will be available at the public hearing. If you would like a copy of the materials prior to that time, contact the San Juan Unified School District Board of Education at 3738 Walnut Avenue, Carmichael, CA 95608, or call (916) 971-7111.



DECLARATION OF PUBLICATION (C.C.P.2015.5)

I am a citizen of the United States and a resident of the County aforesaid; I am over the age of eighteen years. and not a party to or interested in the above entitled matter. I am the printer and principal clerk of the publisher of The Sacramento Bee, printed and published in the City of Sacramento, County of Sacramento, State of California, daily, for which said newspaper has been adjudged a newspaper of general circulation by the Superior Court of the County of Sacramento, State of California, under the date of September 26, 1994, Action No. 379071: that the notice of which the annexed is a printed copy. has been published in each issue thereof and not in any supplement thereof on the following dates, to wit:



Insertions

Published On: March 06, 2020

Legals Clerk

COUNTY OF DALLAS STATE OF TEXAS

I certify (or declare) under penalty of perjury that the foregoing is true and correct and that this declaration was executed at Dallas, Texas,

on March 6, 2020.

Notary Public

Extra charge for lost or duplicate affidavits. Legal document please do not destroy!

THE SACRAMENTO BEE

Stay Connected » sacbee.com

ANYWHERE, ANYTIME, ANY DEVICE.



AFFIDAVIT OF PUBLICATION

Account #	Ad Number	Identification	PO	Amount	Cols	Depth
340362	0004583454	AVISO DE AUDIENCIA PÚBLICA La Mesa Direct	Legal Notice	\$733.50	2	4.14 In

Attention: Stephanie Cunningham

SAN JUAN UNIFIED SCHL DIST 3738 WALNUT AVE CARMICHAEL, CA 95608

AVISO DE AUDIENCIA PÚBLICA

La Mesa Directiva del Distrito Escolar de San Juan llevarà a cabo una audiencia pública para considerar presentar una exención a la Mesa Directiva del Estado permitiendo implementación de elecciones por àrea sin requisito de una elección. A la conclusión de la audiencia pública, esperan que la mesa directiva tome acción para procurar la exención de la Mesa Directiva del Estado.

La audiencia pública está citada para:

FECHA HORA LUGAR

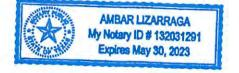
martes, 10 de marzo 2020	6:30 p.m. o desoués	San Juan Unified School District. Board Room
	despues	3738 Walnut Avenue, Carmichael,

En la junta del martes. 10 de marzo la Mesa Directiva considerará adoptar un resolución para iniciar la transición de elección general de miembros de la mesa directiva, en que cada miembro es elegido por todos los votantes del Distrito a elección por área donde cada miembro de la mesa directiva cebo vivir dentro del límite designado y es elegido solo por votantes en esa área. Un distrito escolar deseando cambiar al sistema de elección por área designada debe presentar una solicitud al comité local "County Committee on School District Reorganization" ("County Committee") para aprobación.

Si el Comité del Condado aprueba la solicitud del distrito escolar, el Código de Educación de California sección 5020 requiere una elección para aprobar el cambio a elección por área designada "bytrustee". Para evitar el costo asociado con una elección y asegurar implementación oportuna, la Mesa Directiva del Estado, así como ciertas otras secciones del Codigo de Educación relacionadas a los requisitos de elección, Si consiguen la exención de la Mesa Directiva del Estado, así como ciertas otras secciones del Codigo de Educación relacionadas a los requisitos de elección, Si consiguen la exención de la Mesa Directiva del Estado, así no habrá elección para aprobar el cambio y la decisión del Comité del Condado sobre la solicitud del Distrito será final.

Pedirán que individuos deseando hablar ante la mesa directiva llenen una tarjeta que estará disponible en el salón/board room. Deben presentar las tarjetas llenadas al representante de relaciones comunitarias: llamarán a los que van a hablar en el orden que recibieron las tarjetas. Cada individuo tendrà un máximo de dos minutos para hablar para asegurar que escuchen a todes quienes deseen dirigirse a la mesa directiva sobre este asunto.

Materiales sujetos a la audiencia pública estarán disponibles en la audiencia pública. Si desea copia de materiales antemano, contacte al Distrito Escolar de San Juan Mesa Directiva al 3738 Walnut Avenue, Carmichael, CA 95608, o llame al (916) 971-7111.



DECLARATION OF PUBLICATION (C.C.P.2015.5)

I am a citizen of the United States and a resident of the County aforesaid; I am over the age of eighteen years. and not a party to or interested in the above entitled matter. I am the printer and principal clerk of the publisher of The Sacramento Bee, printed and published in the City of Sacramento, County of Sacramento, State of California, daily, for which said newspaper has been adjudged a newspaper of general circulation by the Superior Court of the County of Sacramento, State of California, under the date of September 26, 1994, Action No. 379071; that the notice of which the annexed is a printed copy, has been published in each issue thereof and not in any supplement thereof on the following dates, to wit:

1

Insertions

Published On: March 06, 2020

egals Clerk

Legals Clerk

COUNTY OF DALLAS STATE OF TEXAS

I certify (or declare) under penalty of perjury that the foregoing is true and correct and that this declaration was executed at Dallas, Texas,

on March 6, 2020.

Notary Public

Extra charge for lost or duplicate affidavits. Legal document please do not destroy!

ATTACHMENT 2

July 27, 2021 San Juan USD Special Board Meeting Board Election Issues Presentation



San Juan Unified School District

July 27, 2021 Special Board Meeting

Board Election Issues

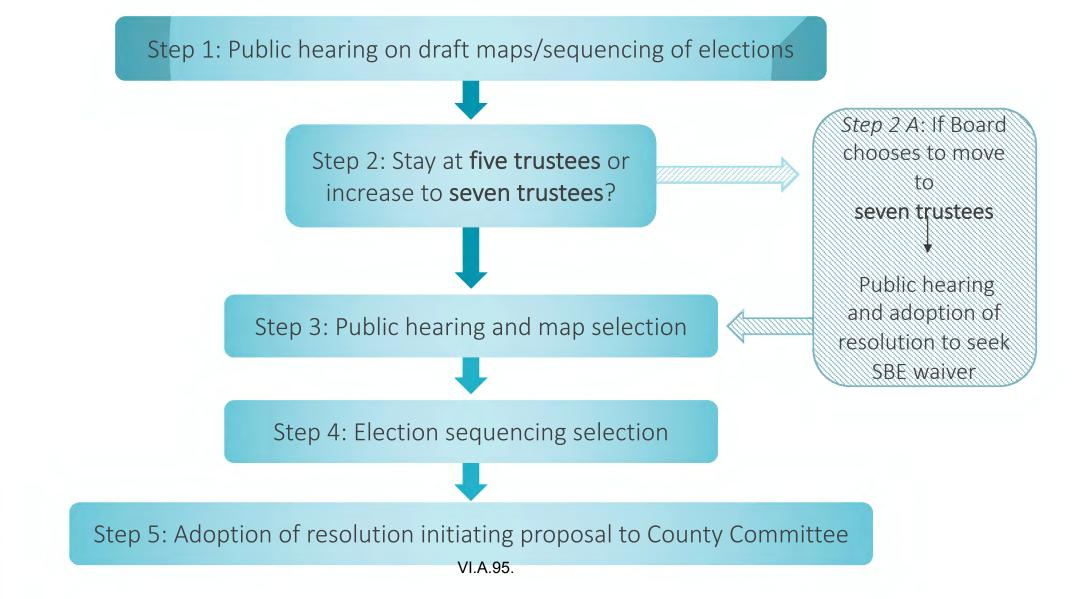
VI.A.93.

Big Picture Goals of Today

- Hold all required public hearings to gather additional community input.
- Increase board membership to seven members, or remain at five members?
- Select a trustee area map and election sequencing schedule.
- Initiate a proposal to the Sacramento County Committee on School District Organization.



Roadmap For Today's Board Meeting

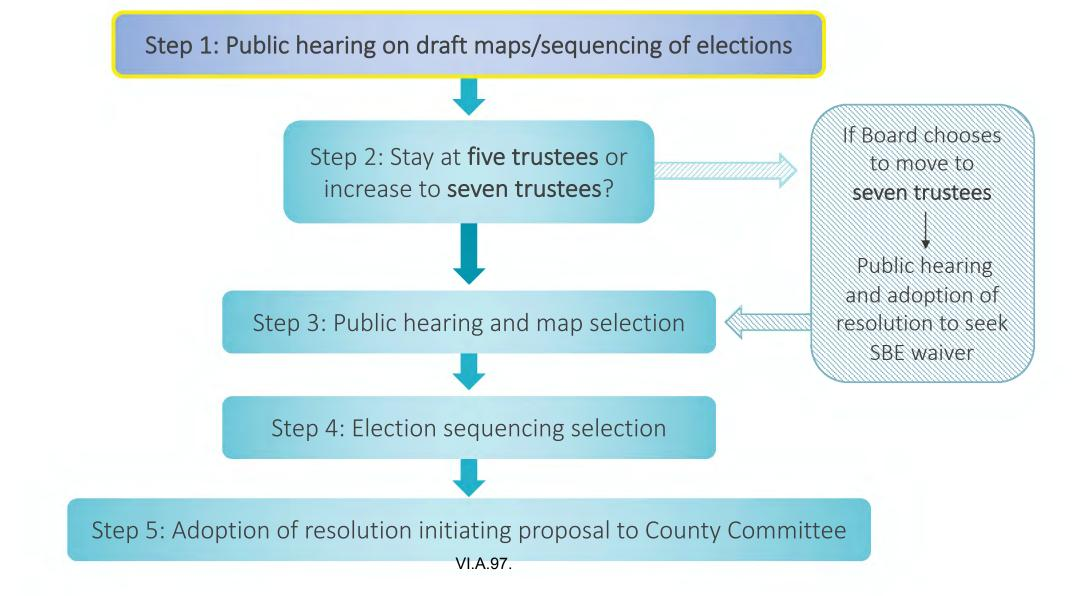


Agenda Item F.1.

Map Review Public Hearing No. 2

[Public hearing/discussion]

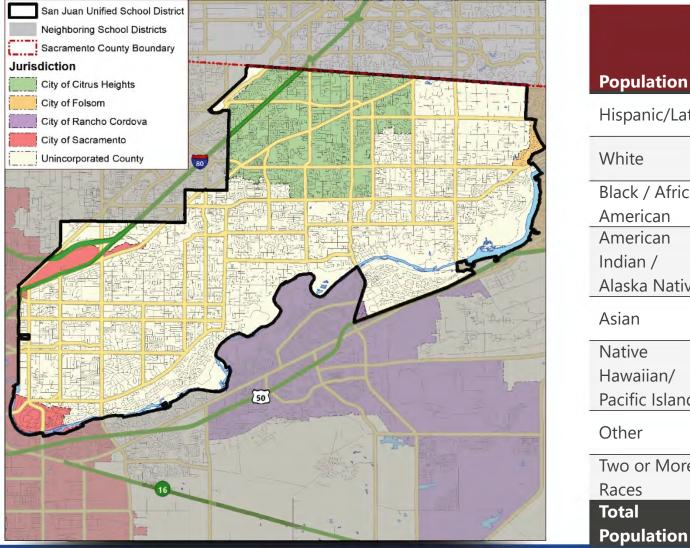
Roadmap For Today's Board Meeting



OVERVIEW OF DISTRICT'S PUBLIC OUTREACH



DISTRICT DEMOGRAPHICS 2010 CENSUS DATA



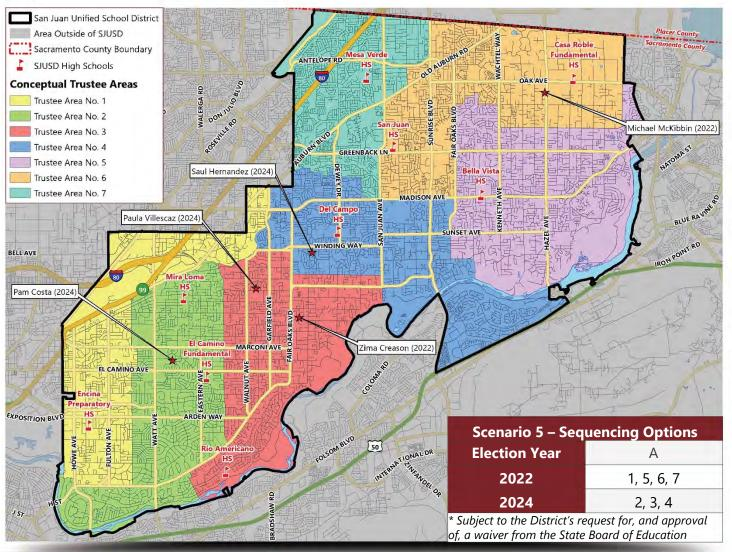
	Total Population		
Population	Total	%	
Hispanic/Latino	45,932	14.30%	
White	230,286	71.68%	
Black / African American	14,607	4.55%	
American Indian / Alaska Native	1,963	0.61%	
Asian	14,709	4.58%	
Native Hawaiian/ Pacific Islander	1,256	0.39%	
Other	607	0.19%	
Two or More Races	11,899	3.70%	
Total Population	321,259	100.00%	



ADDITIONAL TRUSTEE AREA SCENARIO

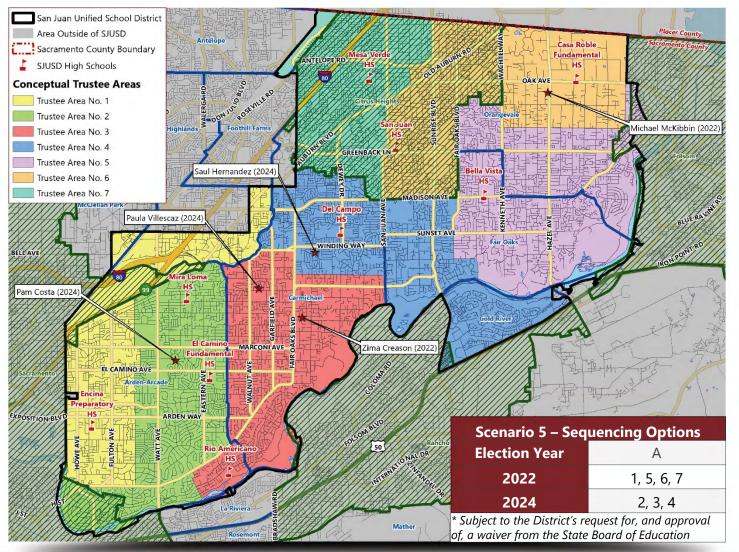
VI.A.100.

CONCEPTUAL TRUSTEE AREAS SCENARIO 5 – SEVEN TRUSTEE AREAS





CONCEPTUAL TRUSTEE AREAS SCENARIO 5 – SEVEN TRUSTEE AREAS





D E M O G R A P H I C S SCENARIO 5

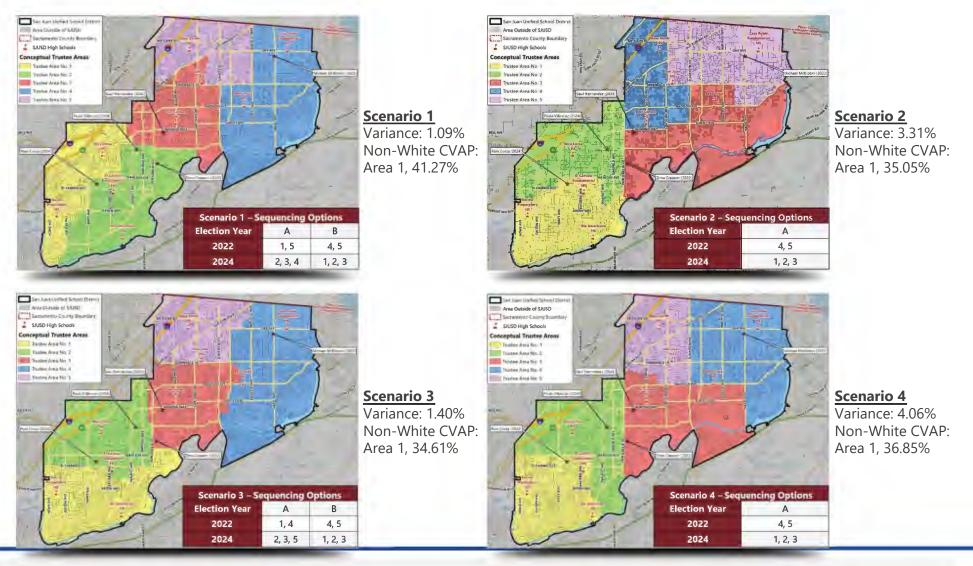
TRUSTEE AREA	Trustee	Area 1	Trustee	Area 2	Trustee	Area 3	Trustee	Area 4	Trustee	Area 5	Trustee	Area 6	Trustee	Area 7
TP* vs. CVAP**	ТР	CVAP												
Population	44,890	32,616	46,263	35,260	45,708	35,168	46,501	36,948	45,568	36,077	45,474	34,822	46,855	36,546
Population	-1,004	-2,732	369	-88	-186	-180	607	1,600	-326	729	-420	-526	961	1,198
Variance	-2.19%	-7.73%	0.80%	-0.25%	-0.41%	-0.51%	1.32%	4.53%	-0.71%	2.06%	-0.92%	-1.49%	2.09%	3.39%
Hispanis /Latino	11,103	6,365	5,888	4,735	4,974	2,964	4,870	4,022	4,587	3,930	7,034	4,005	7,476	5,244
Hispanic/Latino	24.73%	19.51%	12.73%	13.43%	10.88%	8.43%	10.47%	10.89%	10.07%	10.89%	15.47%	11.50%	15.96%	14.35%
\A/b:to	22,702	17,773	33,746	25,170	34,091	26,639	35,024	27,967	36,794	28,322	33,851	26,642	34,078	27,719
White	50.57%	54.49%	72.94%	71.38%	74.58%	75.75%	75.32%	75.69%	80.75%	78.50%	74.44%	76.51%	72.73%	75.85%
Black/African	5,627	4,806	1,944	1,985	2,190	2,192	1,539	920	712	784	1,147	1,508	1,448	1,080
American	12.54%	14.74%	4.20%	5.63%	4.79%	6.23%	3.31%	2.49%	1.56%	2.17%	2.52%	4.33%	3.09%	2.96%
American Indian/	320	183	266	195	255	68	294	74	260	131	277	275	291	125
Alaska Native	0.71%	0.56%	0.57%	0.55%	0.56%	0.19%	0.63%	0.20%	0.57%	0.36%	0.61%	0.79%	0.62%	0.34%
Asian	2,610	2,059	2,579	2,193	2,218	1,837	2,787	2,558	1,636	1,266	1,354	1,124	1,525	1,245
Asian	5.81%	6.31%	5.57%	6.22%	4.85%	5.22%	5.99%	6.92%	3.59%	3.51%	2.98%	3.23%	3.25%	3.41%
Native	325	50	185	130	153	138	152	60	81	25	165	35	195	48
Hawaiian/Other Pacific Islander	0.72%	0.15%	0.40%	0.37%	0.33%	0.39%	0.33%	0.16%	0.18%	0.07%	0.36%	0.10%	0.42%	0.13%
Other	93	0	117	0	76	0	103	0	75	0	89	1	54	2
Other	0.21%	0.00%	0.25%	0.00%	0.17%	0.00%	0.22%	0.00%	0.16%	0.00%	0.20%	0.00%	0.12%	0.01%
T M D	2,110	1,380	1,538	852	1,751	1,330	1,732	1,347	1,423	1,619	1,557	1,233	1,788	1,085
Two or More Races	4.70%	4.23%	3.32%	2.42%	3.83%	3.78%	3.72%	3.65%	3.12%	4.49%	3.42%	3.54%	3.82%	2.97%





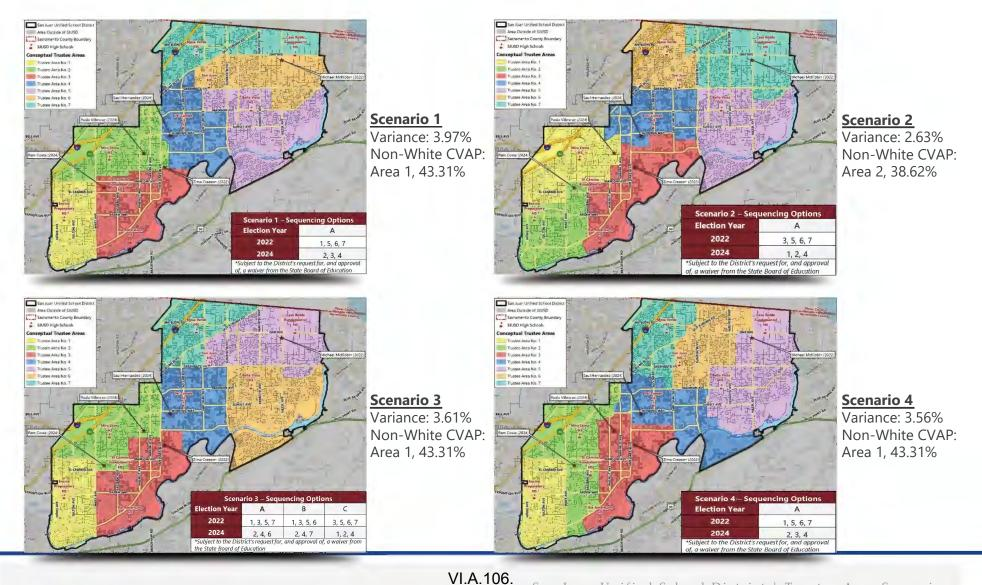


CONCEPTUAL TRUSTEE AREAS FIVE TRUSTEE AREAS





CONCEPTUAL TRUSTEE AREAS Seven trustee areas





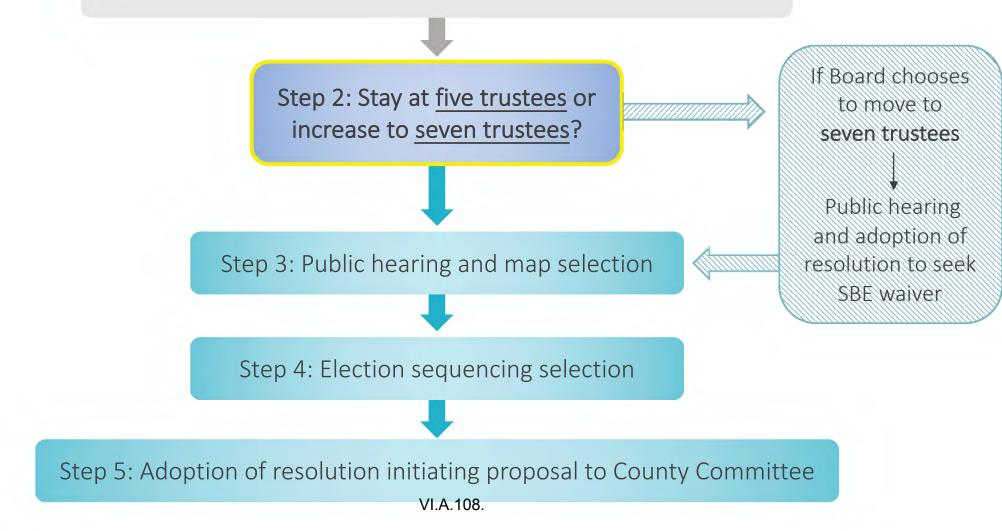
Agenda Item F.2.

Potential Increase from Five Board Members to Seven Board Members

[Discussion/action]

Roadmap For Today's Board Meeting

Step 1: Public hearing on draft maps/sequencing of elections



Timing – If the Board Chooses to Seek an Increase to Seven Members

- The board will consider seeking a waiver from the State Board of Education, to allow the board increase to occur at the November 2022 election.
- The SBE will likely hear the board's waiver request, if sought, in late 2021.
- If waiver approved, the two seats on the board will be elected at the regularly scheduled board meeting in November 2022.
- If waiver approved, the Board would remain a 5-member board until the new board members are seated, at which time the board will become a 7-member board (December 2022).



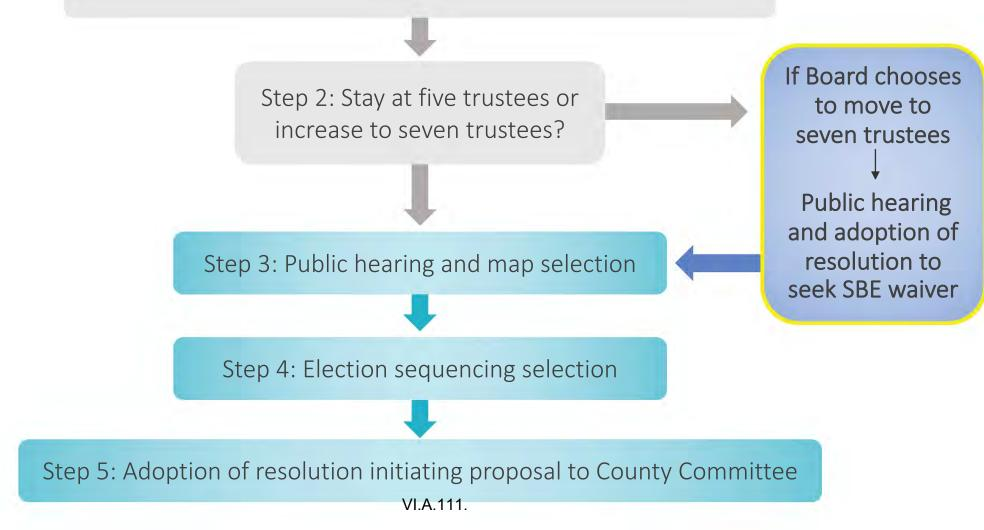
Agenda Item F.3.

Public Hearing and Adoption of Resolution Directing Superintendent to Seek a Waiver from the State Board of Education related to increasing board membership to seven

[Public hearing/discussion/action]

Roadmap For Today's Board Meeting

Step 1: Public hearing on draft maps/sequencing of elections



SBE Waiver – Voter Approval Requirement

- County Committee can approve an increase in board membership from five to seven.
- If the County Committee approves, the law requires an election for the voters to approve the increase in Board membership.
- To avoid the costs associated with an election and to ensure implementation during the November 2022 regularly scheduled board election, the board will consider seeking a waiver from the State Board of Education of this election requirement.



SBE Waiver – Legal Requirements

Upon an increase to seven (7) board members, Education Code section 5022 requires the board to:

- Appoint the two new members;
- With the term of one appointee to expire on the first Friday in December next succeeding the next odd-numbered year; and
- The term of the second appointee to expire on the first Friday in December of the second succeeding odd-numbered year.



SBE Waiver – Implementation Problems

Section 5022 is problematic because:

- The district's elections are held in even-numbered years, <u>not</u> odd years; and
- Education Code section 5022 incorrectly states that board member terms expire on the *first* Friday in December even though Education Code section 5017 was recently updated so that terms for school board members expire on the *second* Friday in December.

As a result, the board will consider seeking a waiver of this requirement, to allow the two new board members to be <u>elected</u> (rather than appointed) during the November 2022 election.



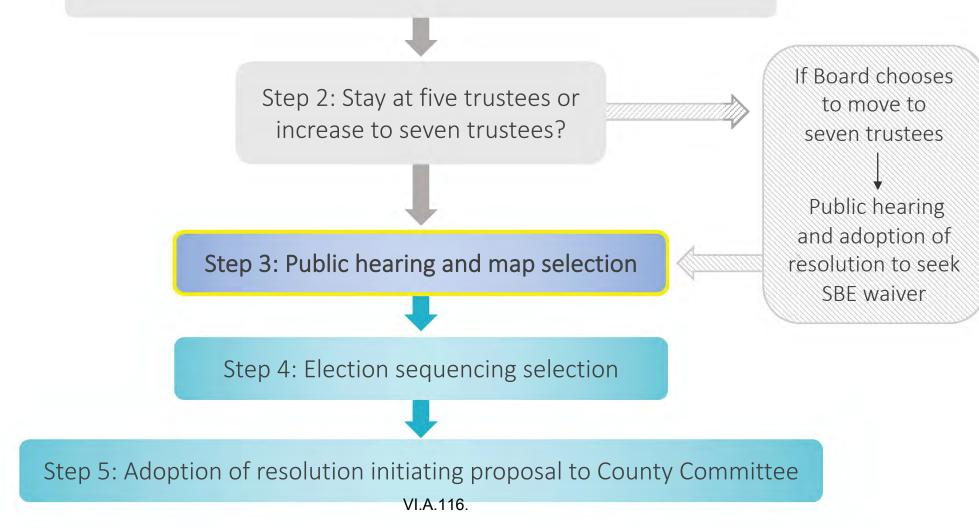
Agenda Item F.4.

Public Hearing and Selection of Preferred Trustee Area Map

[Public hearing/discussion/action]

Roadmap For Today's Board Meeting

Step 1: Public hearing on draft maps/sequencing of elections



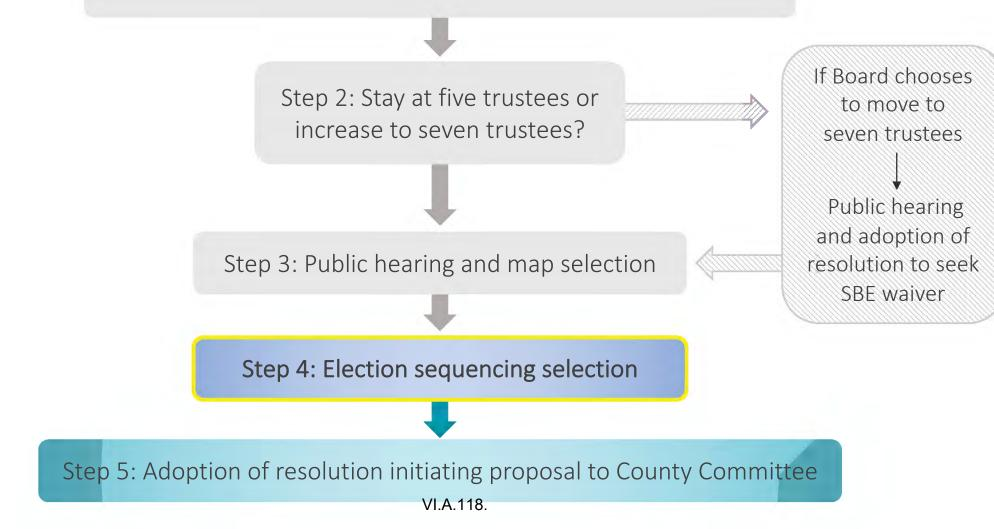
Agenda Item F.5.

Selection of Preferred Election Sequencing Schedule

[Discussion/action]

Roadmap For Today's Board Meeting

Step 1: Public hearing on draft maps/sequencing of elections



Election Sequencing Selection – General Considerations

- When a school board transitions to trustee area elections, each incumbent is afforded the right to serve out their four-year term, regardless of how the elections are sequenced. (Ed. Code, § 5021.)
- When there are multiple vacant trustee areas, the Sacramento County Committee on School District Organization must determine, "by lot" how those vacant trustee area elections will be sequenced. (Ed. Code, § 5021.)



Sequencing on a Five Member Board

- Current elections are staggered so that two seats on the board are scheduled for election in 2022, and three seats are scheduled for election in 2024.
- To maintain the current election sequencing schedules:
 - two trustee areas up for election in 2022
 - three trustee areas up for election in 2024



Sequencing on a Seven Member Board

- Current elections are staggered so that two seats on the board are scheduled for election in 2022, and three seats are scheduled for election in 2024.
- To ensure implementation of increase to seven board members during the 2022 regularly scheduled board elections:
 - four trustee areas up for election in 2022
 - three trustee areas up for election in 2024



Area 1	Area 2	Area 3	Area 4	Area 5
	Creason (2022)	Hernandez (2024)	McKibbin (2022)	
	Villescaz (2024)			
	Costa (2024)			

Option	2022 Election	2024 Election
A	 Area 4 <i>Either area 1 or 5 (by lots)</i> 	 Area 2 Area 3 <i>Either area 1 or 5 (by lots)</i>
В	 Area 2 <i>Either area 1 or 5 (by lots)</i> 	 Area 3 Area 4 <i>Either area 1 or 5 (by lots)</i>



The sequencing schedules provided throughout this presentation do not include every possible scenario.

Area 1	Area 2	Area 3	Area 4	Area 5
Costo (2024)	Villescaz	Hernandez		McKibbin
Costa (2024)	(2024)	(2024)		(2022)
		Creason (2022)		

Option		2022 Election	2024 Election
A	Area 4Area 5		Area 1Area 2Area 3
В	Area 3Area 5		Area 1Area 2Area 4
С	Area 3Area 4		Area 1Area 2Area 5



Area 1	Area 2	Area 3	Area 4	Area 5
	Villescaz (2024)	Hernandez	McKibbin	
	Villescaz (2024)	(2024)	(2022)	
	Costa (2024)	Creason (2022)		

Option	2022 Election	2024 Election
A	 Area 4 <i>Either area 1 or 5 (by lots)</i> 	 Area 2 Area 3 <i>Either area 1 or 5 (by lots)</i>
В	 Area 3 <i>Either area 1 or 5 (by lots)</i> 	 Area 2 Area 4 <i>Either area 1 or 5 (by lots)</i>



Area 1	Area 2	Area 3	Area 4	Area 5
Costo (2024)	Villescaz	Hernandez	McKibbin	
Costa (2024)	(2024)	(2024)	(2022)	
		Creason (2022)		

Option		2022 Election	2024 Election
A	Area 4Area 5		Area 1Area 2Area 3
В	Area 3Area 5		Area 1Area 2Area 4
С	Area 3Area 4		Area 1Area 2Area 5



Area 1	Area 2	Area 3	Area 4	Area 5	_	Area 6	Area 7
	Villescaz (2024)	Costa (2024)	Hernandez (2024)			McKibbin (2022)	
	Creason (2022)				-		
Option		2022 Elec	tion			2024 Elect	ion
A	 Area 2 Area 6 Two of area 	eas 1, 5, or 7 (by		AreaAreaOne		or 7 (by lots)	
В	 Area 3 Area 6 Two of area 					2 4 area of 1, 5, d	or 7 (by lots)
С	 Area 4 Area 6 Two of area 					2 3 of areas 1, 5,	or 7 (by lots)



Area 1	Area 2	Area 3	Area 4	Area 5	Area 6	Area 7
Villescaz (2024)	Costa (2024)	Creason (2022)	Hernandez (2024)			McKibbin (2022)
Option		2022 E	lection		2024	Election
A	 Area 1 Area 3 Area 7 <i>Either</i> 6 	area 5 or 6 (by l	lots)	٠	Area 2 Area 4 <i>Either area 5</i>	5 or 6 (by lots)
В	 Area 2 Area 3 Area 7 <i>Either a</i> 	area 5 or 6 (by l	lots)	٠	Area 1 Area 4 <i>Either area 5</i>	5 or 6 (by lots)
С	 Area 3 Area 4 Area 7 <i>Either</i> 	area 5 or 6 (by l	ots) VI.A.127.	٠	Area 1 Area 2 <i>Either area 5</i>	5 or 6 (by lots)

Area 1	Area 2	Area 3	Area 4	Area 5	Area 6	Area 7
	Villescaz (2024)	Creason (2022)	Hernandez (2024)	McKibbin (2022)		
	Costa (2024)					

Option	2022 Election	2024 Election
A	 Area 3 Area 5 <i>Two of areas 1, 6, or 7 (by lots)</i> 	 Area 2 Area 4 One of area 1, 6, or 7 (by lots)



Area 1	Area 2	Area 3	Area 4	Area 5	Area 6	Area 7
	Costa (2024)	Villescaz (2024)	Hernandez (2024)	McKibbin (2022)		
		Creason (2022)				

Option	2022 Election	2024 Election
A	 Area 3 Area 5 <i>Two of areas 1, 6, or 7 (by lots)</i> 	 Area 2 Area 4 One of area of 1, 6, or 7 (by lots)
В	 Area 2 Area 5 <i>Two of areas 1, 6, or 7 (by lots)</i> 	 Area 3 Area 4 One of area 1, 6, or 7 (by lots)
С	 Area 4 Area 5 <i>Two of areas 1, 6, or 7 (by lots)</i> 	 Area 2 Area 3 One of area 1, 6, or 7 (by lots)



Area 1	Area 2	Area 3	Area 4	Area 5	Area 6	Area 7
	Costa (2024)	Villescaz (2024)	Hernandez (2024)		McKibbin (2022)	
	1	Creason (2022)				

Option	2022 Election	2024 Election
A	 Area 3 Area 6 <i>Two of areas 1, 5, or 7 (by lots)</i> 	 Area 2 Area 4 One of area of 1, 5, or 7 (by lots)
В	 Area 2 Area 6 <i>Two of areas 1, 5, or 7 (by lots)</i> 	 Area 3 Area 4 One of area 1, 5, or 7 (by lots)
С	 Area 4 Area 6 <i>Two of areas 1, 5, or 7 (by lots)</i> 	 Area 2 Area 3 One of area 1, 5, or 7 (by lots)



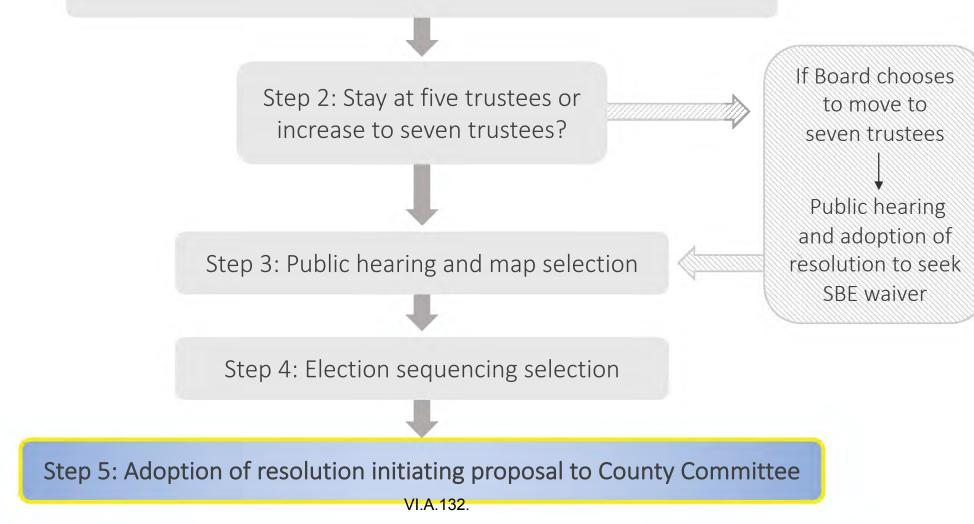
Agenda Item F.6.

Adoption of Resolution Initiating a Proposal to the Sacramento County Committee on School District Organization

[Discussion/action]

Roadmap For Today's Board Meeting


Step 1: Public hearing on draft maps/sequencing of elections



What Does This Resolution Do?

- The Education Code authorizes the County Committee, upon application from the district board, to change the district's method of election to bytrustee area elections.
- The board will consider adopting a resolution initiating a proposal to the County Committee to adopt by-trustee area elections, and implement the selected map and election sequencing schedule.
- If during the July 27, 2021 meeting the board votes to seek an increase in membership to seven members, the resolution will also request that County Committee approve the increase in board membership.





@LozanoSmith

Disclaimer: These materials and all discussions of these materials are for instructional purposes only and do not constitute legal advice. If you need legal advice, you should contact your local counsel or an attorney at Lozano Smith. If you are interested in having other in-service programs presented, please contact clientservices@lozanosmith.com or call (559) 431-5600.

Copyright © 2021 Lozano Smith

All rights reserved. No portion of this work may be copied, distributed, sold or used for any commercial advantage or private gain, nor any derivative work prepared therefrom, nor shall any sub-license be granted, without the express prior written permission of Lozano Smith through its Managing Partner. The Managing Partner of Lozano Smith hereby grants permission to any client of Lozano Smith to whom Lozano Smith provides a copy to use such copy intact and solely for the internal purposes of such client. By accepting this product, recipient agrees it shall not use the work except consistent with the terms of this limited license.

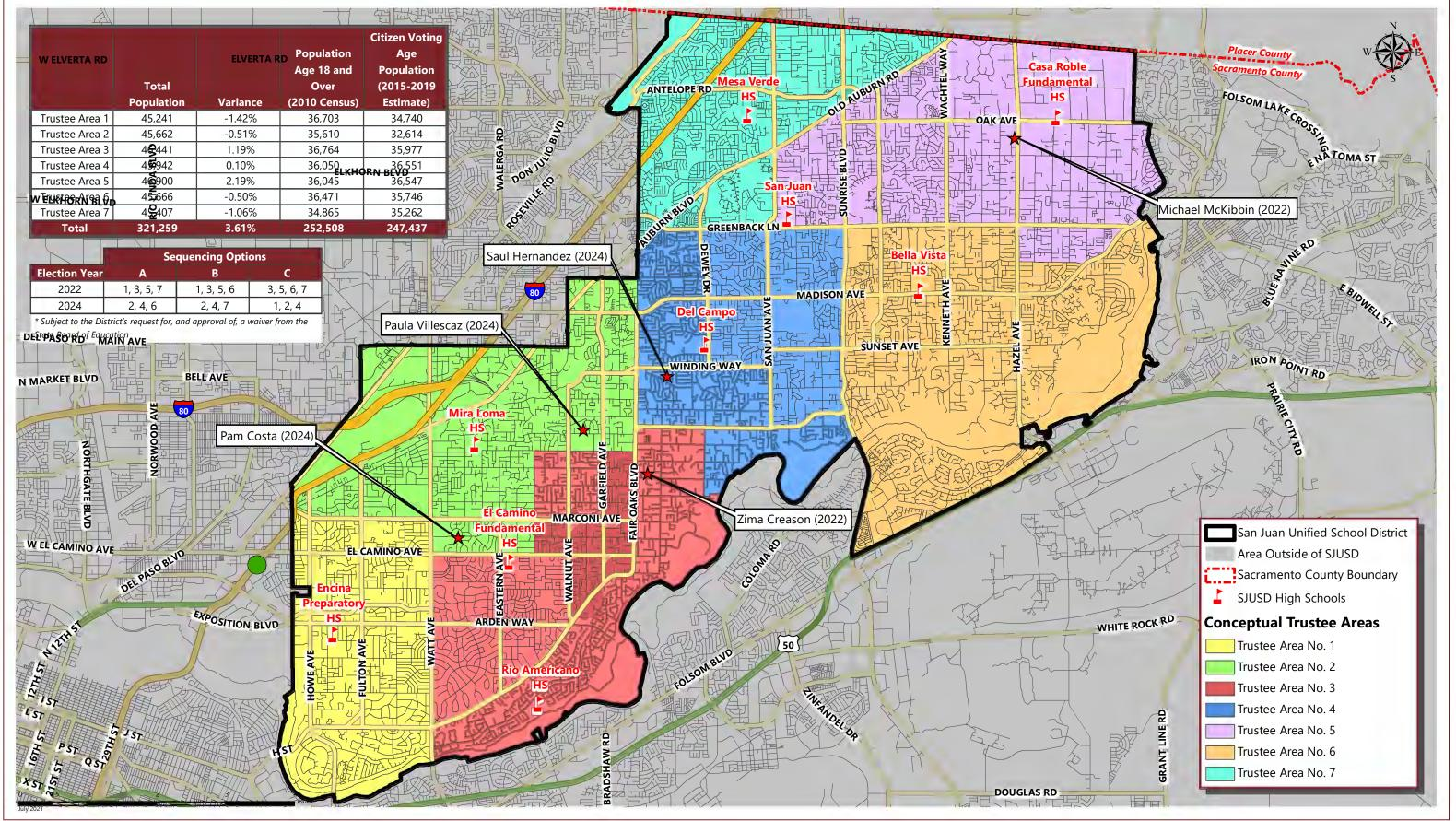


ATTACHMENT 3

San Juan USD Adopted Trustee Area Map (Seven Trustee Areas - Conceptual Scenario 3) and Election Sequencing Schedule

SAN JUAN UNIFIED SCHOOL DISTRICT

SEVEN TRUSTEE AREAS - CONCEPTUAL SCENARIO 3





SAN JUAN UNIFIED SCHOOL DISTRICT

SEVEN TRUSTEE AREAS - CONCEPTUAL SCENARIO 3

-			Total Popul	ation (2010 Cens	us)			
	Trustee Area 1	Trustee Area 2	Trustee Area 3	Trustee Area 4	Trustee Area 5	Trustee Area 6	Trustee Area 7	Variance
Population	45,241	45,662	46,441	45,942	46,900	45,666	45,407	_
Deputation Variance	-653	-232	547	48	1,006	-228	-487	
Population Variance	-1.42%	-0.51%	1.19%	0.10%	2.19%	-0.50%	-1.06%	3.61%
Llicpopie / stipo	10,107	7,292	4,873	5,670	6,421	4,585	6,984	_
Hispanic/Latino	22.34%	15.97%	10.49%	12.34%	13.69%	10.04%	15.38%	
White	24,588	30,521	35,329	34,839	35,925	35,585	33,499	
vvnite	54.35%	66.84%	76.07%	75.83%	76.60%	77.92%	73.77%	
Black/	4,723	3,278	1,869	1,562	1,047	849	1,279	
African American	10.44%	7.18%	4.02%	3.40%	2.23%	1.86%	2.82%	
American Indian/	264	337	260	299	294	240	269	
Alaska Native	0.58%	0.74%	0.56%	0.65%	0.63%	0.53%	0.59%	
A sien	3,168	2,050	2,301	1,529	1,458	2,734	1,469	
Asian	7.00%	4.49%	4.95%	3.33%	3.11%	5.99%	3.24%	
Native Hawaiian/	275	265	127	160	159	89	181	
Other Pacific Islander	0.61%	0.58%	0.27%	0.35%	0.34%	0.19%	0.40%	
Other	108	104	91	104	68	80	52	
Other	0.24%	0.23%	0.20%	0.23%	0.14%	0.18%	0.11%	
Two on More Decar	2,008	1,815	1,591	1,779	1,528	1,504	1,674	
Two or More Races	4.44%	3.97%	3.43%	3.87%	3.26%	3.29%	3.69%	

			Total Population	(2020 Geolytics E	stimate)		_	
	Trustee Area 1	Trustee Area 2	Trustee Area 3	Trustee Area 4	Trustee Area 5	Trustee Area 6	Trustee Area 7	Variance
Population	49,296	47,214	46,230	46,829	49,618	45,716	46,923	-
Population Variance	1,892	-190	-1,174	-575	2,214	-1,688	-481	
Population variance	3.99%	-0.40%	-2.48%	-1.21%	4.67%	-3.56%	-1.01%	8.23%

			Population 18	a <mark>nd Over</mark> (2010 C	ensus)		
	Trustee Area 1	Trustee Area 2	Trustee Area 3	Trustee Area 4	Trustee Area 5	Trustee Area 6	Trustee Area 7
Population	36,703	35,610	36,764	36,050	36,045	36,471	34,865
Population Variance	630	-463	691	-23	-28	398	-1,208
opulation variance	1.75%	-1.28%	1.92%	-0.06%	-0.08%	1.10%	-3.35%
Hispanis/Lating	6,878	4,681	3,157	3,638	4,112	3,043	4,444
Hispanic/Latino	18.74%	13.15%	8.59%	10.09%	11.41%	8.34%	12.75%
White	21,731	25,311	29,129	28,585	28,651	29,386	26,889
winte	59.21%	71.08%	79.23%	79.29%	79.49%	80.57%	77.12%
Black/	3,558	2,371	1,381	1,135	741	676	973
African American	9.69%	6.66%	3.76%	3.15%	2.06%	1.85%	2.79%
American Indian/	214	278	196	233	237	194	215
Alaska Native	0.58%	0.78%	0.53%	0.65%	0.66%	0.53%	0.62%
Asian	2,772	1,654	1,852	1,289	1,254	2,162	1,198
Asian	7.55%	4.64%	5.04%	3.58%	3.48%	5.93%	3.44%
Native Hawaiian/	214	197	98	125	120	73	150
Other Pacific Islander	0.58%	0.55%	0.27%	0.35%	0.33%	0.20%	0.43%
Other	81	73	73	75	40	55	31
Other	0.22%	0.20%	0.20%	0.21%	0.11%	0.15%	0.09%
			070	070	890	882	965
	1,255	1,045	878	970	890	002	505
Two or More Races	1,255 3.42%	2.93%	2.39%	2.69%	2.47%	2.42%	2.77%
Two or More Races		2.93% Citizen:	2.39% s by Voting Age I		2.47% ate (2015-2019)		
	3.42%	2.93% Citizen:	2.39% s by Voting Age I	2.69% Population Estima	2.47% ate (2015-2019)	2.42%	2.77%
Population	3.42% Trustee Area 1	2.93% Citizen: Trustee Area 2	2.39% s by Voting Age I Trustee Area 3	2.69% Population Estima Trustee Area 4	2.47% ate (2015-2019) Trustee Area 5	2.42% Trustee Area 6	2.77% Trustee Area 7
Population	3.42% Trustee Area 1 34,740	2.93% Citizens Trustee Area 2 32,614	2.39% s by Voting Age I Trustee Area 3 35,977	2.69% Population Estima Trustee Area 4 36,551	2.47% ate (2015-2019) Trustee Area 5 36,547	2.42% Trustee Area 6 35,746	2.77% Trustee Area 7 35,262
Population opulation Variance	3.42% Trustee Area 1 34,740 -608	2.93% Citizen: Trustee Area 2 32,614 -2,734	2.39% s by Voting Age I Trustee Area 3 35,977 629	2.69% Population Estima Trustee Area 4 36,551 1,203	2.47% ate (2015-2019) Trustee Area 5 36,547 1,199	2.42% Trustee Area 6 35,746 398	2.77% Trustee Area 7 35,262 -86
Population	3.42% Trustee Area 1 34,740 -608 -1.72%	2.93% Citizens Trustee Area 2 32,614 -2,734 -7.73%	2.39% s by Voting Age I Trustee Area 3 35,977 629 1.78%	2.69% Population Estima Trustee Area 4 36,551 1,203 3.40%	2.47% ate (2015-2019) Trustee Area 5 36,547 1,199 3.39%	2.42% Trustee Area 6 35,746 398 1.13%	2.77% Trustee Area 7 35,262 -86 -0.24%
Population Population Variance Hispanic/Latino	3.42% Trustee Area 1 34,740 -608 -1.72% 6,416	2.93% Citizen: Trustee Area 2 32,614 -2,734 -7.73% 4,471	2.39% s by Voting Age I Trustee Area 3 35,977 629 1.78% 3,536	2.69% Population Estima Trustee Area 4 36,551 1,203 3.40% 4,242	2.47% ate (2015-2019) Trustee Area 5 36,547 1,199 3.39% 4,513	2.42% Trustee Area 6 35,746 398 1.13% 3,332	2.77% Trustee Area 7 35,262 -86 -0.24% 4,755
Population Population Variance	3.42% Trustee Area 1 34,740 -608 -1.72% 6,416 18.47%	2.93% Citizens Trustee Area 2 32,614 -2,734 -7.73% 4,471 13.71%	2.39% s by Voting Age I Trustee Area 3 35,977 629 1.78% 3,536 9.83%	2.69% Population Estima Trustee Area 4 36,551 1,203 3.40% 4,242 11.61%	2.47% ate (2015-2019) Trustee Area 5 36,547 1,199 3.39% 4,513 12.35%	2.42% Trustee Area 6 35,746 398 1.13% 3,332 9.32%	2.77% Trustee Area 7 35,262 -86 -0.24% 4,755 13.48%
Population opulation Variance Hispanic/Latino	3.42% Trustee Area 1 34,740 -608 -1.72% 6,416 18.47% 19,695	2.93% Citizen: Trustee Area 2 32,614 -2,734 -7.73% 4,471 13.71% 22,205	2.39% s by Voting Age I Trustee Area 3 35,977 629 1.78% 3,536 9.83% 27,252	2.69% Population Estima Trustee Area 4 36,551 1,203 3.40% 4,242 11.61% 28,328	2.47% ate (2015-2019) Trustee Area 5 36,547 1,199 3.39% 4,513 12.35% 27,656	2.42% Trustee Area 6 35,746 398 1.13% 3,332 9.32% 27,868	2.77% Trustee Area 7 35,262 -86 -0.24% 4,755 13.48% 27,228
Population Population Variance Hispanic/Latino White	3.42% Trustee Area 1 34,740 -608 -1.72% 6,416 18.47% 19,695 56.69%	2.93% Citizens Trustee Area 2 32,614 -2,734 -7.73% 4,471 13.71% 22,205 68.08%	2.39% s by Voting Age I Trustee Area 3 35,977 629 1.78% 3,536 9.83% 27,252 75.75%	2.69% Population Estima Trustee Area 4 36,551 1,203 3.40% 4,242 11.61% 28,328 77.50%	2.47% ate (2015-2019) Trustee Area 5 36,547 1,199 3.39% 4,513 12.35% 27,656 75.67%	2.42% Trustee Area 6 35,746 398 1.13% 3,332 9.32% 27,868 77.96%	2.77% Trustee Area 7 35,262 -86 -0.24% 4,755 13.48% 27,228 77.22%
Population Population Variance Hispanic/Latino White Black/	3.42% Trustee Area 1 34,740 -608 -1.72% 6,416 18.47% 19,695 56.69% 4,418	2.93% Citizen: Trustee Area 2 32,614 -2,734 -7.73% 4,471 13.71% 22,205 68.08% 2,708	2.39% s by Voting Age I Trustee Area 3 35,977 629 1.78% 3,536 9.83% 27,252 75.75% 1,910	2.69% Population Estima Trustee Area 4 36,551 1,203 3.40% 4,242 11.61% 28,328 77.50% 1,183	2.47% ate (2015-2019) Trustee Area 5 36,547 1,199 3.39% 4,513 12.35% 27,656 75.67% 1,278	2.42% Trustee Area 6 35,746 398 1.13% 3,332 9.32% 27,868 77.96% 953	2.77% Trustee Area 7 35,262 -86 -0.24% 4,755 13.48% 27,228 77.22% 825
Population Population Variance Hispanic/Latino White Black/ African American	3.42% Trustee Area 1 34,740 -608 -1.72% 6,416 18.47% 19,695 56.69% 4,418 12.72%	2.93% Citizen: Trustee Area 2 32,614 -2,734 -7.73% 4,471 13.71% 22,205 68.08% 2,708 8.30%	2.39% s by Voting Age I Trustee Area 3 35,977 629 1.78% 3,536 9.83% 27,252 75.75% 1,910 5.31%	2.69% Population Estima Trustee Area 4 36,551 1,203 3.40% 4,242 11.61% 28,328 77.50% 1,183 3.24%	2.47% ate (2015-2019) Trustee Area 5 36,547 1,199 3.39% 4,513 12.35% 27,656 75.67% 1,278 3.50%	2.42% Trustee Area 6 35,746 398 1.13% 3,332 9.32% 27,868 77.96% 953 2.67%	2.77% Trustee Area 7 35,262 -86 -0.24% 4,755 13.48% 27,228 77.22% 825 2.34%
Population Population Variance Hispanic/Latino White Black/ African American American Indian/ Alaska Native	3.42% Trustee Area 1 34,740 -608 -1.72% 6,416 18.47% 19,695 56.69% 4,418 12.72% 117	2.93% Citizen: Trustee Area 2 32,614 -2,734 -7.73% 4,471 13.71% 22,205 68.08% 2,708 8.30% 258	2.39% s by Voting Age I Trustee Area 3 35,977 629 1.78% 3,536 9.83% 27,252 75.75% 1,910 5.31% 93	2.69% Population Estima Trustee Area 4 36,551 1,203 3.40% 4,242 11.61% 28,328 77.50% 1,183 3.24% 43	2.47% ate (2015-2019) Trustee Area 5 36,547 1,199 3.39% 4,513 12.35% 27,656 75.67% 1,278 3.50% 253	2.42% Trustee Area 6 35,746 398 1.13% 3,332 9.32% 27,868 77.96% 953 2.67% 142	2.77% Trustee Area 7 35,262 -86 -0.24% 4,755 13.48% 27,228 77.22% 825 2.34% 145
Population Population Variance Hispanic/Latino White Black/ African American American Indian/	3.42% Trustee Area 1 34,740 -608 -1.72% 6,416 18.47% 19,695 56.69% 4,418 12.72% 117 0.34%	2.93% Citizen: Trustee Area 2 32,614 -2,734 -7.73% 4,471 13.71% 22,205 68.08% 2,708 8.30% 258 0.79%	2.39% s by Voting Age I Trustee Area 3 35,977 629 1.78% 3,536 9.83% 27,252 75.75% 1,910 5.31% 93 0.26%	2.69% Population Estima Trustee Area 4 36,551 1,203 3.40% 4,242 11.61% 28,328 77.50% 1,183 3.24% 43 0.12%	2.47% ate (2015-2019) Trustee Area 5 36,547 1,199 3.39% 4,513 12.35% 27,656 75.67% 1,278 3.50% 253 0.69%	2.42% Trustee Area 6 35,746 398 1.13% 3,332 9.32% 27,868 77.96% 953 2.67% 142 0.40%	2.77% Trustee Area 7 35,262 -86 -0.24% 4,755 13.48% 27,228 77.22% 825 2.34% 145 0.41%
Population Variance Hispanic/Latino White Black/ African American American Indian/ Alaska Native	3.42% Trustee Area 1 34,740 -608 -1.72% 6,416 18.47% 19,695 56.69% 4,418 12.72% 117 0.34% 2,768	2.93% Citizens Trustee Area 2 32,614 -2,734 -7.73% 4,471 13.71% 22,205 68.08% 2,708 8.30% 258 0.79% 1,718	2.39% by Voting Age I Trustee Area 3 35,977 629 1.78% 3,536 9.83% 27,252 75.75% 1,910 5.31% 93 0.26% 1,850	2.69% Population Estima Trustee Area 4 36,551 1,203 3.40% 4,242 11.61% 28,328 77.50% 1,183 3.24% 43 0.12% 1,472	2.47% ate (2015-2019) Trustee Area 5 36,547 1,199 3.39% 4,513 12.35% 27,656 75.67% 1,278 3.50% 253 0.69% 1,189	2.42% Trustee Area 6 35,746 398 1.13% 3,332 9.32% 27,868 77.96% 953 2.67% 142 0.40% 2,059	2.77% Trustee Area 7 35,262 -86 -0.24% 4,755 13.48% 27,228 77.22% 825 2.34% 145 0.41% 1,226
Population Population Variance Hispanic/Latino White Black/ African American American Indian/ Alaska Native Asian	3.42% Trustee Area 1 34,740 -608 -1.72% 6,416 18.47% 19,695 56.69% 4,418 12.72% 117 0.34% 2,768 7.97%	2.93% Citizen: Trustee Area 2 32,614 -2,734 -7.73% 4,471 13.71% 22,205 68.08% 2,708 8.30% 258 0.79% 1,718 5.27%	2.39% by Voting Age I Trustee Area 3 35,977 629 1.78% 3,536 9.83% 27,252 75.75% 1,910 5.31% 93 0.26% 1,850 5.14%	2.69% Population Estima Trustee Area 4 36,551 1,203 3.40% 4,242 11.61% 28,328 77.50% 1,183 3.24% 43 0.12% 1,472 4.03%	2.47% ate (2015-2019) Trustee Area 5 36,547 1,199 3.39% 4,513 12.35% 27,656 75.67% 1,278 3.50% 253 0.69% 1,189 3.25%	2.42% Trustee Area 6 35,746 398 1.13% 3,332 9.32% 27,868 77.96% 953 2.67% 142 0.40% 2,059 5.76%	2.77% Trustee Area 7 35,262 -86 -0.24% 4,755 13.48% 27,228 77.22% 825 2.34% 145 0.41% 1,226 3.48%
Population Population Variance Hispanic/Latino White Black/ African American American Indian/ Alaska Native Asian Native Hawaiian/ Dther Pacific Islander	3.42% Trustee Area 1 34,740 -608 -1.72% 6,416 18.47% 19,695 56.69% 4,418 12.72% 117 0.34% 2,768 7.97% 50	2.93% Citizens Trustee Area 2 32,614 -2,734 -7.73% 4,471 13.71% 22,205 68.08% 2,708 8.30% 258 0.79% 1,718 5.27% 85	2.39% by Voting Age I Trustee Area 3 35,977 629 1.78% 3,536 9.83% 27,252 75.75% 1,910 5.31% 93 0.26% 1,850 5.14% 183	2.69% Population Estima Trustee Area 4 36,551 1,203 3.40% 4,242 11.61% 28,328 77.50% 1,183 3.24% 43 0.12% 1,472 4.03% 35	2.47% ate (2015-2019) Trustee Area 5 36,547 1,199 3.39% 4,513 12.35% 27,656 75.67% 1,278 3.50% 253 0.69% 1,189 3.25% 25	2.42% Trustee Area 6 35,746 398 1.13% 3,332 9.32% 27,868 77.96% 953 2.67% 142 0.40% 2,059 5.76% 35	2.77% Trustee Area 7 35,262 -86 -0.24% 4,755 13.48% 27,228 77.22% 825 2.34% 145 0.41% 1,226 3.48% 73
Population Population Variance Hispanic/Latino White Black/ African American American Indian/ Alaska Native Asian Native Hawaiian/	3.42% Trustee Area 1 34,740 -608 -1.72% 6,416 18.47% 19,695 56.69% 4,418 12.72% 117 0.34% 2,768 7.97% 50 0.14%	2.93% Citizen: Trustee Area 2 32,614 -2,734 -7.73% 4,471 13.71% 22,205 68.08% 2,708 8.30% 258 0.79% 1,718 5.27% 85 0.26%	2.39% s by Voting Age I Trustee Area 3 35,977 629 1.78% 3,536 9.83% 27,252 75.75% 1,910 5.31% 93 0.26% 1,850 5.14% 183 0.51%	2.69% Population Estima Trustee Area 4 36,551 1,203 3.40% 4,242 11.61% 28,328 77.50% 1,183 3.24% 43 0.12% 1,472 4.03% 35 0.10%	2.47% ate (2015-2019) Trustee Area 5 36,547 1,199 3.39% 4,513 12.35% 27,656 75.67% 1,278 3.50% 253 0.69% 1,189 3.25% 25 0.07%	2.42% Trustee Area 6 35,746 398 1.13% 3,332 9.32% 27,868 77.96% 953 2.67% 142 0.40% 2,059 5.76% 35	2.77% Trustee Area 7 35,262 -86 -0.24% 4,755 13.48% 27,228 77.22% 825 2.34% 145 0.41% 1,226 3.48% 73 0.21%
Population Population Variance Hispanic/Latino White Black/ African American American Indian/ Alaska Native Asian Native Hawaiian/ Dther Pacific Islander	3.42% Trustee Area 1 34,740 -608 -1.72% 6,416 18.47% 19,695 56.69% 4,418 12.72% 117 0.34% 2,768 7.97% 50 0.14% 0	2.93% Citizens Trustee Area 2 32,614 -2,734 -7.73% 4,471 13.71% 22,205 68.08% 2,708 8.30% 258 0.79% 1,718 5.27% 85 0.26% 0	2.39% by Voting Age I Trustee Area 3 35,977 629 1.78% 3,536 9.83% 27,252 75.75% 1,910 5.31% 93 0.26% 1,850 5.14% 183 0.51% 0	2.69% Population Estima Trustee Area 4 36,551 1,203 3.40% 4,242 11.61% 28,328 77.50% 1,183 3.24% 43 0.12% 1,472 4.03% 35 0.10% 0	2.47% ate (2015-2019) Trustee Area 5 36,547 1,199 3.39% 4,513 12.35% 27,656 75.67% 1,278 3.50% 253 0.69% 1,189 3.25% 25 0.07% 0	2.42% Trustee Area 6 35,746 398 1.13% 3,332 9.32% 27,868 77.96% 953 2.67% 142 0.40% 2,059 5.76% 35 0.10% 1	2.77% Trustee Area 7 35,262 -86 -0.24% 4,755 13.48% 27,228 77.22% 825 2.34% 145 0.41% 1,226 3.48% 73 0.21% 2

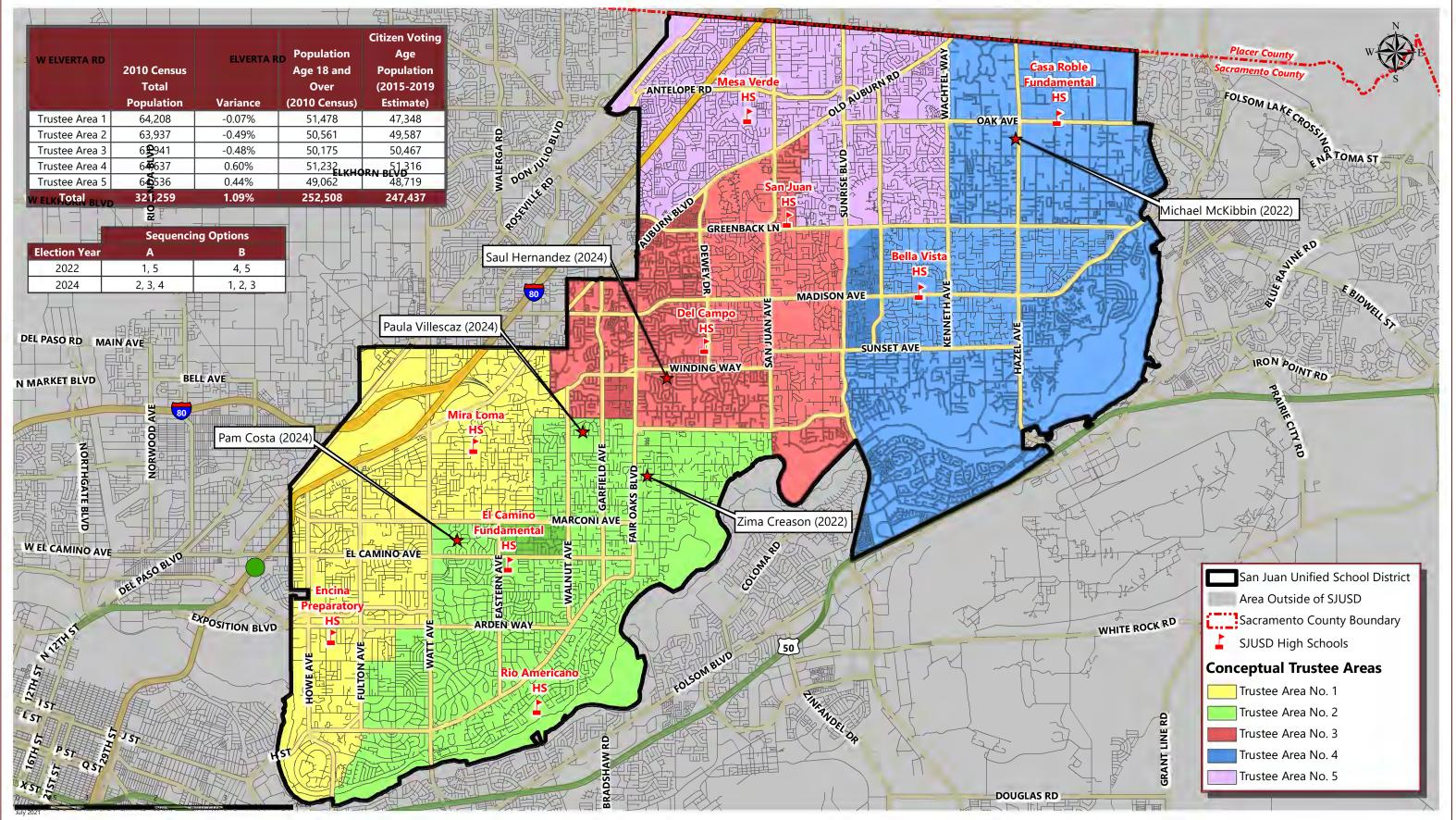
POTENTIAL ELECTION SEQUENCING SCHEDULES

FIVE AND SEVEN TRUSTEE AREA MAPS

Seven Trustee Areas Conceptual Scenario	А.	 2022 election Area 3, Area 5, Two of areas 1, 6, or 7 (by lots) 2024 election
# <u>J</u>		 Area 2, Area 4, One of area 1, 6, or 7 (by lots)

ATTACHMENT 4

Trustee Area Boundary Maps Considered by San Juan USD

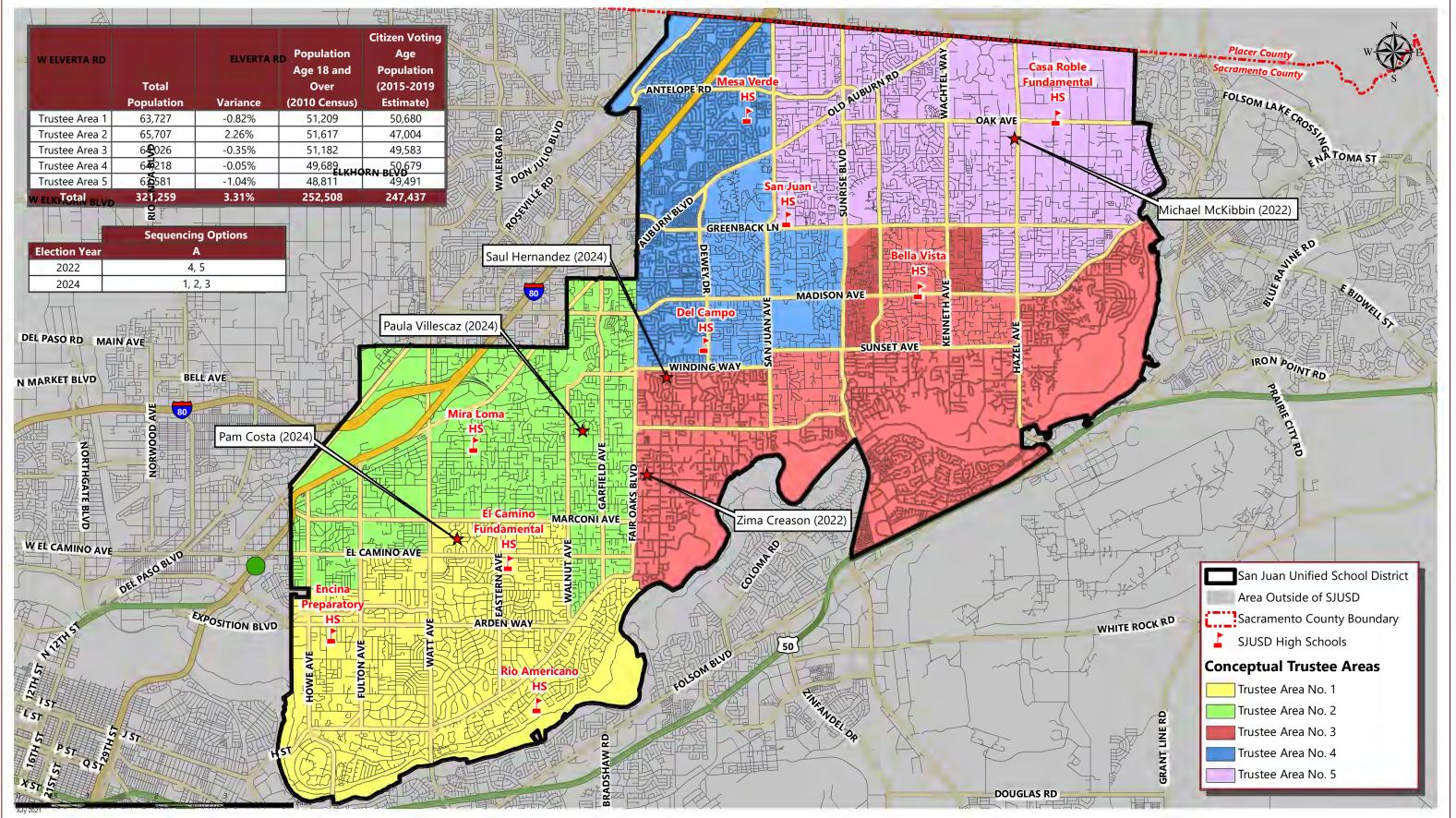




_		Total Popul	ation (2010 Cens	us)		
	Trustee Area 1	Trustee Area 2	Trustee Area 3	Trustee Area 4	Trustee Area 5	Variance
Population	64,208	63,937	63,941	64,637	64,536	
Dopulation Variance	-44	-315	-311	385	284	
Population Variance	-0.07%	-0.49%	-0.48%	0.60%	0.44%	1.09%
Llispanis/Latina	13,866	7,105	7,998	6,441	10,522	
Hispanic/Latino	21.60%	11.11%	12.51%	9.96%	16.30%	
White	36,235	47,997	47,732	50,999	47,323	
white	56.43%	75.07%	74.65%	78.90%	73.33%	
Black/	6,447	2,774	2,532	1,112	1,742	
African American	10.04%	4.34%	3.96%	1.72%	2.70%	
American Indian/	415	360	421	371	396	
Alaska Native	0.65%	0.56%	0.66%	0.57%	0.61%	
Acien	3,924	3,130	2,304	3,360	1,991	
Asian	6.11%	4.90%	3.60%	5.20%	3.09%	
Native Hawaiian/	428	190	266	138	234	
Other Pacific Islander	0.67%	0.30%	0.42%	0.21%	0.36%	
Other	147	125	145	116	74	
Other	0.23%	0.20%	0.23%	0.18%	0.11%	
Two or More Deces	2,746	2,256	2,543	2,100	2,254	
Two or More Races	4.28%	3.53%	3.98%	3.25%	3.49%	

	Trustee Area 1	Trustee Area 2	Trustee Area 3	Trustee Area 4	Trustee Area 5	
Population	69,519	63,654	65,111	65,170	68,372	_
Dopulation Variance	3,154	-2,711	-1,254	-1,195	2,007	
Population Variance	4.75%	-4.09%	-1.89%	-1.80%	3.02%	8.84%

			and Over (2010 C		
	Trustee Area 1	Trustee Area 2	Trustee Area 3	Trustee Area 4	Trustee Area 5
Population	51,478	50,561	50,175	51,232	49,062
ulation Variance	976	59	-327	730	-1,440
diation variance	1.93%	0.12%	-0.65%	1.45%	-2.85%
ispanic/Latino	9,284	4,591	5,137	4,272	6,669
iispanic/ Latino	18.03%	9.08%	10.24%	8.34%	13.59%
White	31,477	39,679	39,224	41,702	37,600
vvriite	61.15%	78.48%	78.17%	81.40%	76.64%
Black/	4,843	2,004	1,846	840	1,302
frican American	9.41%	3.96%	3.68%	1.64%	2.65%
merican Indian/	340	279	332	296	320
Alaska Native	0.66%	0.55%	0.66%	0.58%	0.65%
Asian	3,388	2,516	1,920	2,689	1,668
Asian	6.58%	4.98%	3.83%	5.25%	3.40%
Native Hawaiian/	326	143	209	114	185
her Pacific Islander	0.63%	0.28%	0.42%	0.22%	0.38%
	110	98	100	78	42
Other	0.21%	0.19%	0.20%	0.15%	0.09%
	1,710	1,251	1,407	1,241	1,276
o or More Races	3.32%	2.47%	2.80%	2.42%	2.60%
or More Races	1	2.47% s by Voting Age I Trustee Area 2			2.60% Trustee Area 5
o or More Races Population	Citizen	s by Voting Age I	Population Estima	ate (2015-2019)	
Population	Citizen Trustee Area 1	s by Voting Age I Trustee Area 2	Population Estima Trustee Area 3	ate (2015-2019) Trustee Area 4	Trustee Area 5
Population	Citizen Trustee Area 1 47,348	s by Voting Age I Trustee Area 2 49,587	Population Estima Trustee Area 3 50,467	ate (2015-2019) Trustee Area 4 51,316	Trustee Area 5 48,719
Population oulation Variance	Citizen Trustee Area 1 47,348 -2,139	s by Voting Age F Trustee Area 2 49,587 100	Population Estima Trustee Area 3 50,467 980	ate (2015-2019) Trustee Area 4 51,316 1,829	Trustee Area 5 48,719 -768
Population pulation Variance	Citizen Trustee Area 1 47,348 -2,139 -4.32%	s by Voting Age F Trustee Area 2 49,587 100 0.20%	Population Estima Trustee Area 3 50,467 980 1.98%	ate (2015-2019) Trustee Area 4 51,316 1,829 3.70%	Trustee Area 5 48,719 -768 -1.55%
Population pulation Variance lispanic/Latino	Citizen Trustee Area 1 47,348 -2,139 -4.32% 8,322	s by Voting Age F Trustee Area 2 49,587 100 0.20% 5,224	Population Estima Trustee Area 3 50,467 980 1.98% 6,033	ate (2015-2019) Trustee Area 4 51,316 1,829 3.70% 5,026	Trustee Area 5 48,719 -768 -1.55% 6,660
Population pulation Variance	Citizen Trustee Area 1 47,348 -2,139 -4.32% 8,322 17.58%	s by Voting Age F Trustee Area 2 49,587 100 0.20% 5,224 10.54%	Population Estima Trustee Area 3 50,467 980 1.98% 6,033 11.95%	ate (2015-2019) Trustee Area 4 51,316 1,829 3.70% 5,026 9.79%	Trustee Area 5 48,719 -768 -1.55% 6,660 13.67%
Population pulation Variance Hispanic/Latino	Citizen Trustee Area 1 47,348 -2,139 -4.32% 8,322 17.58% 27,806	s by Voting Age F Trustee Area 2 49,587 100 0.20% 5,224 10.54% 37,116	Population Estima Trustee Area 3 50,467 980 1.98% 6,033 11.95% 38,374	ate (2015-2019) Trustee Area 4 51,316 1,829 3.70% 5,026 9.79% 40,213	Trustee Area 5 48,719 -768 -1.55% 6,660 13.67% 36,723
Population ulation Variance ispanic/Latino White Black/	Citizen Trustee Area 1 47,348 -2,139 -4.32% 8,322 17.58% 27,806 58.73%	s by Voting Age F Trustee Area 2 49,587 100 0.20% 5,224 10.54% 37,116 74.85%	Population Estima Trustee Area 3 50,467 980 1.98% 6,033 11.95% 38,374 76.04%	ate (2015-2019) Trustee Area 4 51,316 1,829 3.70% 5,026 9.79% 40,213 78.36%	Trustee Area 5 48,719 -768 -1.55% 6,660 13.67% 36,723 75.38%
Population pulation Variance lispanic/Latino White Black/ rrican American	Citizen Trustee Area 1 47,348 -2,139 -4.32% 8,322 17.58% 27,806 58.73% 6,032	s by Voting Age F Trustee Area 2 49,587 100 0.20% 5,224 10.54% 37,116 74.85% 2,510	Population Estima Trustee Area 3 50,467 980 1.98% 6,033 11.95% 38,374 76.04% 1,837	ate (2015-2019) Trustee Area 4 51,316 1,829 3.70% 5,026 9.79% 40,213 78.36% 1,197	Trustee Area 5 48,719 -768 -1.55% 6,660 13.67% 36,723 75.38% 1,699
Population pulation Variance dispanic/Latino White Black/ frican American merican Indian/	Citizen Trustee Area 1 47,348 -2,139 -4.32% 8,322 17.58% 27,806 58.73% 6,032 12.74%	s by Voting Age F Trustee Area 2 49,587 100 0.20% 5,224 10.54% 37,116 74.85% 2,510 5.06%	Population Estima Trustee Area 3 50,467 980 1.98% 6,033 11.95% 38,374 76.04% 1,837 3.64%	ate (2015-2019) Trustee Area 4 51,316 1,829 3.70% 5,026 9.79% 40,213 78.36% 1,197 2.33%	Trustee Area 5 48,719 -768 -1.55% 6,660 13.67% 36,723 75.38% 1,699 3.49%
Population pulation Variance Hispanic/Latino White Black/ frican American merican Indian/ Alaska Native	Citizen Trustee Area 1 47,348 -2,139 -4.32% 8,322 17.58% 27,806 58.73% 6,032 12.74% 238	s by Voting Age F Trustee Area 2 49,587 100 0.20% 5,224 10.54% 37,116 74.85% 2,510 5.06% 183	Population Estimation Trustee Area 3 50,467 980 1.98% 6,033 11.95% 38,374 76.04% 1,837 3.64% 105	ate (2015-2019) Trustee Area 4 51,316 1,829 3.70% 5,026 9.79% 40,213 78.36% 1,197 2.33% 226	Trustee Area 5 48,719 -768 -1.55% 6,660 13.67% 36,723 75.38% 1,699 3.49% 299
Population pulation Variance ispanic/Latino White Black/ rican American merican Indian/	Citizen Trustee Area 1 47,348 -2,139 -4.32% 8,322 17.58% 27,806 58.73% 6,032 12.74% 238 0.50%	s by Voting Age F Trustee Area 2 49,587 100 0.20% 5,224 10.54% 37,116 74.85% 2,510 5.06% 183 0.37%	Population Estima Trustee Area 3 50,467 980 1.98% 6,033 11.95% 38,374 76.04% 1,837 3.64% 105 0.21%	Ite (2015-2019) Trustee Area 4 51,316 1,829 3.70% 5,026 9.79% 40,213 78.36% 1,197 2.33% 226 0.44%	Trustee Area 5 48,719 -768 -1.55% 6,660 13.67% 36,723 75.38% 1,699 3.49% 299 0.61%
Population ulation Variance ispanic/Latino White Black/ rican American nerican Indian/ Alaska Native Asian	Citizen Trustee Area 1 47,348 -2,139 -4.32% 8,322 17.58% 27,806 58.73% 6,032 12.74% 238 0.50% 3,166	s by Voting Age F Trustee Area 2 49,587 100 0.20% 5,224 10.54% 37,116 74.85% 2,510 5.06% 183 0.37% 2,668	Population Estima Trustee Area 3 50,467 980 1.98% 6,033 11.95% 38,374 76.04% 1,837 3.64% 105 0.21% 2,335	Ate (2015-2019) Trustee Area 4 51,316 1,829 3.70% 5,026 9.79% 40,213 78.36% 1,197 2.33% 226 0.44% 2,493	Trustee Area 5 48,719 -768 -1.55% 6,660 13.67% 36,723 75.38% 1,699 3.49% 299 0.61% 1,620
Population pulation Variance Hispanic/Latino White Black/ frican American merican Indian/ Alaska Native Asian ative Hawaiian/	Citizen Trustee Area 1 47,348 -2,139 -4.32% 8,322 17.58% 27,806 58.73% 6,032 12.74% 238 0.50% 3,166 6.69%	s by Voting Age F Trustee Area 2 49,587 100 0.20% 5,224 10.54% 37,116 74.85% 2,510 5.06% 183 0.37% 2,668 5.38%	Population Estimation Trustee Area 3 50,467 980 1.98% 6,033 11.95% 38,374 76.04% 1,837 3.64% 105 0.21% 2,335 4.63%	Ite (2015-2019) Trustee Area 4 51,316 1,829 3.70% 5,026 9.79% 40,213 78.36% 1,197 2.33% 226 0.44% 2,493 4.86%	Trustee Area 5 48,719 -768 -1.55% 6,660 13.67% 36,723 75.38% 1,699 3.49% 299 0.61% 1,620 3.33%
Population oulation Variance dispanic/Latino White Black/ frican American merican Indian/ Alaska Native Asian ative Hawaiian/ er Pacific Islander	Citizen Trustee Area 1 47,348 -2,139 -4.32% 8,322 17.58% 27,806 58.73% 6,032 12.74% 238 0.50% 3,166 6.69% 50	s by Voting Age F Trustee Area 2 49,587 100 0.20% 5,224 10.54% 37,116 74.85% 2,510 5.06% 183 0.37% 2,668 5.38% 268	Population Estima Trustee Area 3 50,467 980 1.98% 6,033 11.95% 38,374 76.04% 1,837 3.64% 105 0.21% 2,335 4.63% 64	Ate (2015-2019) Trustee Area 4 51,316 1,829 3.70% 5,026 9.79% 40,213 78.36% 1,197 2.33% 226 0.44% 2,493 4.86% 53	Trustee Area 5 48,719 -768 -1.55% 6,660 13.67% 36,723 75.38% 1,699 3.49% 299 0.61% 1,620 3.33% 51
pulation Variance Hispanic/Latino White Black/ African American American Indian/ Alaska Native	Citizen Trustee Area 1 47,348 -2,139 -4.32% 8,322 17.58% 27,806 58.73% 6,032 12.74% 238 0.50% 3,166 6.69% 50 0.11%	s by Voting Age F Trustee Area 2 49,587 100 0.20% 5,224 10.54% 37,116 74.85% 2,510 5.06% 183 0.37% 2,668 5.38% 268 0.54%	Population Estimation Trustee Area 3 50,467 980 1.98% 6,033 11.95% 38,374 76.04% 1,837 3.64% 105 0.21% 2,335 4.63% 64 0.13%	Ite (2015-2019) Trustee Area 4 51,316 1,829 3.70% 5,026 9.79% 40,213 78.36% 1,197 2.33% 226 0.44% 2,493 4.86% 53 0.10%	Trustee Area 5 48,719 - -768 - -1.55% 6,660 13.67% 36,723 75.38% 1,699 3.49% 299 0.61% 1,620 3.33% 51 0.10% 0.10%
Population opulation Variance Hispanic/Latino White Black/ African American American Indian/ Alaska Native Asian Native Hawaiian/ her Pacific Islander	Citizen Trustee Area 1 47,348 -2,139 -4.32% 8,322 17.58% 27,806 58.73% 6,032 12.74% 238 0.50% 3,166 6.69% 50 0.11% 0	s by Voting Age F Trustee Area 2 49,587 100 0.20% 5,224 10.54% 37,116 74.85% 2,510 5.06% 183 0.37% 2,668 5.38% 268 0.54% 0	Population Estima Trustee Area 3 50,467 980 1.98% 6,033 11.95% 38,374 76.04% 1,837 3.64% 105 0.21% 2,335 4.63% 64 0.13%	Ite (2015-2019) Trustee Area 4 51,316 1,829 3.70% 5,026 9.79% 40,213 78.36% 1,197 2.33% 226 0.44% 2,493 4.86% 53 0.10% 0	Trustee Area 5 48,719 -768 -1.55% 6,660 13.67% 36,723 75.38% 1,699 3.49% 299 0.61% 1,620 3.33% 51 0.10% 0



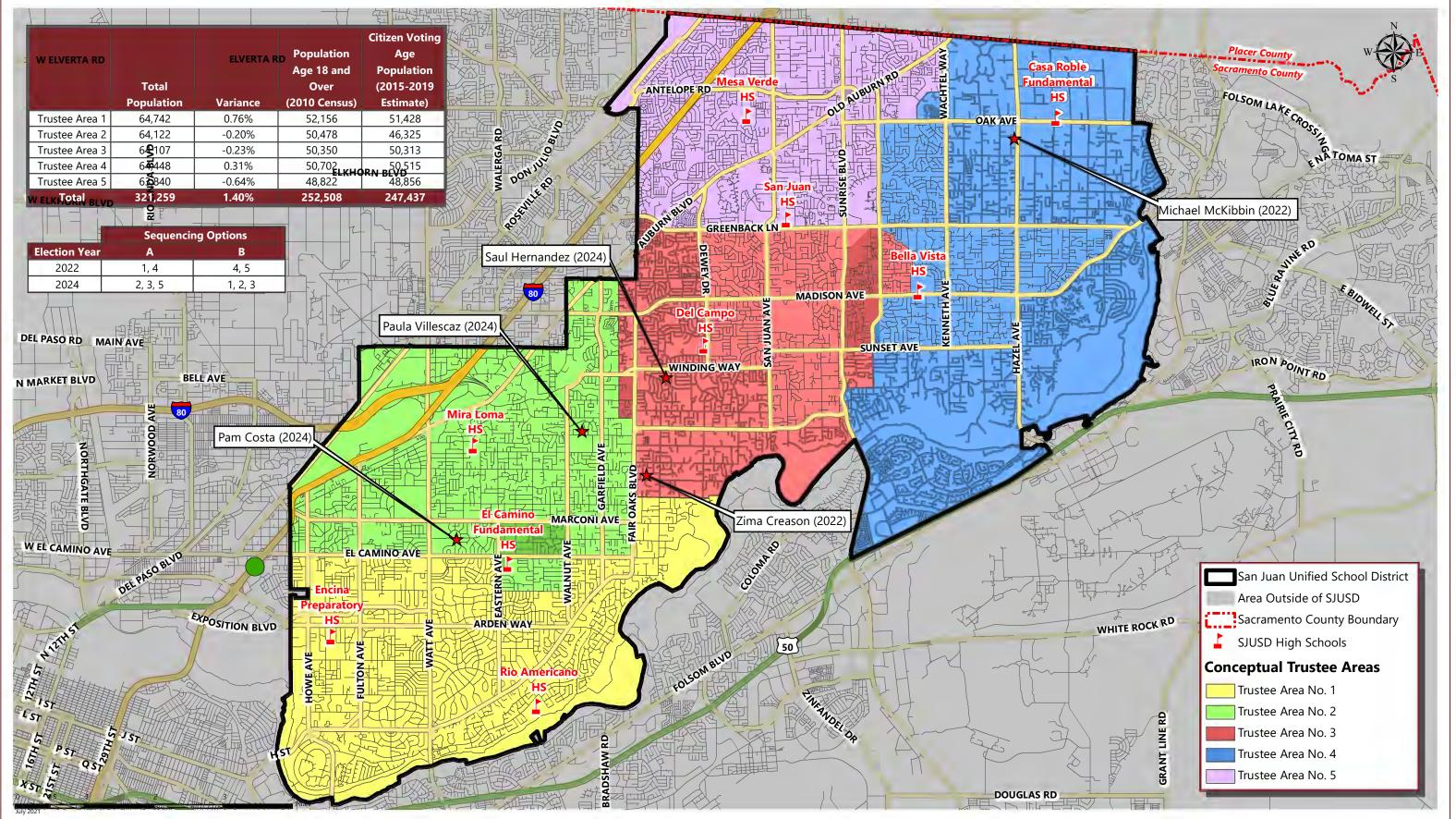


FIVE TRUSTEE AREAS - CONCEPTUAL SCENARIO 2

		Total Popul	ation (2010 Cens	us)		
	Trustee Area 1	Trustee Area 2	Trustee Area 3	Trustee Area 4	Trustee Area 5	Variance
Population	63,727	65,707	64,026	64,218	63,581	
Deputation Variance	-525	1,455	-226	-34	-671	
Population Variance	-0.82%	2.26%	-0.35%	-0.05%	-1.04%	3.31%
Hispanis/Lating	10,217	11,109	6,429	9,394	8,783	
Hispanic/Latino	16.03%	16.91%	10.04%	14.63%	13.81%	
White	41,408	43,119	49,551	47,412	48,796	
write	64.98%	65.62%	77.39%	73.83%	76.75%	
Black/	4,688	4,791	1,703	2,023	1,402	
African American	7.36%	7.29%	2.66%	3.15%	2.21%	
American Indian/	366	450	335	414	398	
Alaska Native	0.57%	0.68%	0.52%	0.64%	0.63%	
Acion	4,090	3,162	3,494	2,113	1,850	
Asian	6.42%	4.81%	5.46%	3.29%	2.91%	
Native Hawaiian/	312	328	150	274	192	
Other Pacific Islander	0.49%	0.50%	0.23%	0.43%	0.30%	
Other	152	142	122	107	84	
Other	0.24%	0.22%	0.19%	0.17%	0.13%	
Two or More Races	2,494	2,606	2,242	2,481	2,076	
Two of more kaces	3.91%	3.97%	3.50%	3.86%	3.27%	

P	_	Total Population (2020 Geolytics Estimate)						
	Trustee Area 1	Trustee Area 2	Trustee Area 3	Trustee Area 4	Trustee Area 5			
Population	66,209	68,190	64,424	65,871	67,132			
Dopulation Variance	-156	1,825	-1,941	-494	767			
Population Variance	-0.24%	2.75%	-2.93%	-0.74%	1.16%	5.67%		

		Population 18	and Over (2010 C	ensus)	
	Trustee Area 1	Trustee Area 2	Trustee Area 3	Trustee Area 4	Trustee Area 5
Population	51,209	51,617	51,182	49,689	48,811
· · · · · · · · · · · · · · · · · · ·	707	1,115	680	-813	-1,691
opulation Variance	1.40%	2.21%	1.35%	-1.61%	-3.35%
Llien en is (Letie e	6,990	7,127	4,229	5,987	5,620
Hispanic/Latino	13.65%	13.81%	8.26%	12.05%	11.51%
	35,087	36,172	41,114	38,412	38,897
White	68.52%	70.08%	80.33%	77.30%	79.69%
Black/	3,515	3,510	1,292	1,500	1,018
African American	6.86%	6.80%	2.52%	3.02%	2.09%
American Indian/	281	369	276	326	315
Alaska Native	0.55%	0.71%	0.54%	0.66%	0.65%
	3,491	2,572	2,801	1,742	1,575
Asian	6.82%	4.98%	5.47%	3.51%	3.23%
Native Hawaiian/	240	249	118	222	148
)ther Pacific Islander	0.47%	0.48%	0.23%	0.45%	0.30%
	121	97	88	71	51
Other	0.24%	0.19%	0.17%	0.14%	0.10%
	1,484	1,521	1,264	1,429	1,187
wo or More Races	2.90%	2.95%	2.47%	2.88%	2.43%
	Citizen	s by Voting Age [Population Estima	ate (2015-2019)	_
_	Citizen Trustee Area 1	s by Voting Age F Trustee Area 2	Population Estima Trustee Area 3	ate (2015-2019) Trustee Area 4	Trustee Area 5
Population					Trustee Area 5 49,491
Population	Trustee Area 1	Trustee Area 2	Trustee Area 3	Trustee Area 4	
	Trustee Area 1 50,680	Trustee Area 2 47,004	Trustee Area 3 49,583	Trustee Area 4 50,679	49,491
opulation Variance	Trustee Area 1 50,680 1,193	Trustee Area 2 47,004 -2,483	Trustee Area 3 49,583 96	Trustee Area 4 50,679 1,192	49,491 4
	Trustee Area 1 50,680 1,193 2.41%	Trustee Area 2 47,004 -2,483 -5.02%	Trustee Area 3 49,583 96 0.19%	Trustee Area 4 50,679 1,192 2.41%	49,491 4 0.01%
opulation Variance Hispanic/Latino	Trustee Area 1 50,680 1,193 2.41% 7,563	Trustee Area 2 47,004 -2,483 -5.02% 6,493	Trustee Area 3 49,583 96 0.19% 4,633	Trustee Area 4 50,679 1,192 2.41% 6,508	49,491 4 0.01% 6,068
opulation Variance	Trustee Area 1 50,680 1,193 2.41% 7,563 14.92%	Trustee Area 2 47,004 -2,483 -5.02% 6,493 13.81%	Trustee Area 3 49,583 96 0.19% 4,633 9.34%	Trustee Area 4 50,679 1,192 2.41% 6,508 12.84%	49,491 4 0.01% 6,068 12.26%
opulation Variance Hispanic/Latino	Trustee Area 1 50,680 1,193 2.41% 7,563 14.92% 32,915	Trustee Area 2 47,004 -2,483 -5.02% 6,493 13.81% 31,755	Trustee Area 3 49,583 96 0.19% 4,633 9.34% 38,806	Trustee Area 450,6791,1922.41%6,50812.84%38,850	49,491 4 0.01% 6,068 12.26% 37,906
pulation Variance Hispanic/Latino White Black/	Trustee Area 1 50,680 1,193 2.41% 7,563 14.92% 32,915 64.95%	Trustee Area 2 47,004 -2,483 -5.02% 6,493 13.81% 31,755 67.56%	Trustee Area 3 49,583 96 0.19% 4,633 9.34% 38,806 78.26%	Trustee Area 4 50,679 1,192 2.41% 6,508 12.84% 38,850 76.66%	49,491 4 0.01% 6,068 12.26% 37,906 76.59%
opulation Variance Hispanic/Latino White Black/ African American	Trustee Area 1 50,680 1,193 2.41% 7,563 14.92% 32,915 64.95% 4,568	Trustee Area 2 47,004 -2,483 -5.02% 6,493 13.81% 31,755 67.56% 4,264	Trustee Area 3 49,583 96 0.19% 4,633 9.34% 38,806 78.26% 1,373	Trustee Area 450,6791,1922.41%6,50812.84%38,85076.66%1,542	49,491 4 0.01% 6,068 12.26% 37,906 76.59% 1,528
opulation Variance Hispanic/Latino White Black/ African American	Trustee Area 1 50,680 1,193 2.41% 7,563 14.92% 32,915 64.95% 4,568 9.01%	Trustee Area 2 47,004 -2,483 -5.02% 6,493 13.81% 31,755 67.56% 4,264 9.07%	Trustee Area 3 49,583 96 0.19% 4,633 9.34% 38,806 78.26% 1,373 2.77%	Trustee Area 450,6791,1922.41%6,50812.84%38,85076.66%1,5423.04%	49,491 4 0.01% 6,068 12.26% 37,906 76.59% 1,528 3.09%
opulation Variance Hispanic/Latino White Black/ African American American Indian/ Alaska Native	Trustee Area 1 50,680 1,193 2.41% 7,563 14.92% 32,915 64.95% 4,568 9.01% 220	Trustee Area 2 47,004 -2,483 -5.02% 6,493 13.81% 31,755 67.56% 4,264 9.07% 248	Trustee Area 349,583960.19%4,6339.34%38,80678.26%1,3732.77%123	Trustee Area 450,6791,1922.41%6,50812.84%38,85076.66%1,5423.04%108	49,491 4 0.01% 6,068 12.26% 37,906 76.59% 1,528 3.09% 352
pulation Variance Hispanic/Latino White Black/ African American American Indian/	Trustee Area 1 50,680 1,193 2.41% 7,563 14.92% 32,915 64.95% 4,568 9.01% 220 0.43%	Trustee Area 2 47,004 -2,483 -5.02% 6,493 13.81% 31,755 67.56% 4,264 9.07% 248 0.53%	Trustee Area 3 49,583 96 0.19% 4,633 9.34% 38,806 78.26% 1,373 2.77% 123 0.25%	Trustee Area 450,6791,1922.41%6,50812.84%38,85076.66%1,5423.04%1080.21%	49,491 4 0.01% 6,068 12.26% 37,906 76.59% 1,528 3.09% 352 0.71%
Dipulation Variance Hispanic/Latino White Black/ African American American Indian/ Alaska Native Asian	Trustee Area 1 50,680 1,193 2.41% 7,563 14.92% 32,915 64.95% 4,568 9.01% 220 0.43% 3,518	Trustee Area 2 47,004 -2,483 -5.02% 6,493 13.81% 31,755 67.56% 4,264 9.07% 248 0.53% 2,516	Trustee Area 349,583960.19%4,6339.34%38,80678.26%1,3732.77%1230.25%2,882	Trustee Area 450,6791,1922.41%6,50812.84%38,85076.66%1,5423.04%1080.21%1,877	49,491 4 0.01% 6,068 12.26% 37,906 76.59% 1,528 3.09% 352 0.71% 1,489
opulation Variance Hispanic/Latino White Black/ African American American Indian/ Alaska Native Asian Native Hawaiian/	Trustee Area 1 50,680 1,193 2.41% 7,563 14.92% 32,915 64.95% 4,568 9.01% 220 0.43% 3,518 6.94%	Trustee Area 2 47,004 -2,483 -5.02% 6,493 13.81% 31,755 67.56% 4,264 9.07% 248 0.53% 2,516 5.35%	Trustee Area 349,583960.19%4,6339.34%38,80678.26%1,3732.77%1230.25%2,8825.81%	Trustee Area 450,6791,1922.41%6,50812.84%38,85076.66%1,5423.04%1080.21%1,8773.70%	49,491 4 0.01% 6,068 12.26% 37,906 76.59% 1,528 3.09% 352 0.71% 1,489 3.01%
Population Variance Hispanic/Latino White Black/ African American American Indian/ Alaska Native Asian Native Hawaiian/ ther Pacific Islander	Trustee Area 1 50,680 1,193 2.41% 7,563 14.92% 32,915 64.95% 4,568 9.01% 220 0.43% 3,518 6.94% 215	Trustee Area 2 47,004 -2,483 -5.02% 6,493 13.81% 31,755 67.56% 4,264 9.07% 248 0.53% 2,516 5.35% 103	Trustee Area 3 49,583 96 0.19% 4,633 9.34% 38,806 78.26% 1,373 2.77% 123 0.25% 2,882 5.81% 35	Trustee Area 450,6791,1922.41%6,50812.84%38,85076.66%1,5423.04%1080.21%1,8773.70%68	49,491 4 0.01% 6,068 12.26% 37,906 76.59% 1,528 3.09% 352 0.71% 1,489 3.01% 65
Population Variance Hispanic/Latino White Black/ African American American Indian/ Alaska Native Asian	Trustee Area 1 50,680 1,193 2.41% 7,563 14.92% 32,915 64.95% 4,568 9.01% 220 0.43% 3,518 6.94% 215 0.42%	Trustee Area 2 47,004 -2,483 -5.02% 6,493 13.81% 31,755 67.56% 4,264 9.07% 248 0.53% 2,516 5.35% 103 0.22%	Trustee Area 3 49,583 96 0.19% 4,633 9.34% 38,806 78.26% 1,373 2.77% 123 0.25% 2,882 5.81% 35 0.07%	Trustee Area 450,6791,1922.41%6,50812.84%38,85076.66%1,5423.04%1080.21%1,8773.70%680.13%	49,491 4 0.01% 6,068 12.26% 37,906 76.59% 1,528 3.09% 352 0.71% 1,489 3.01% 65 0.13%
opulation Variance Hispanic/Latino White Black/ African American American Indian/ Alaska Native Asian Native Hawaiian/ ther Pacific Islander	Trustee Area 1 50,680 1,193 2.41% 7,563 14.92% 32,915 64.95% 4,568 9.01% 220 0.43% 3,518 6.94% 215 0.42% 0	Trustee Area 2 47,004 -2,483 -5.02% 6,493 13.81% 31,755 67.56% 4,264 9.07% 248 0.53% 2,516 5.35% 103 0.22% 0	Trustee Area 3 49,583 96 0.19% 4,633 9.34% 38,806 78.26% 1,373 2.77% 123 0.25% 2,882 5.81% 35 0.07% 0	Trustee Area 4 50,679 1,192 2.41% 6,508 12.84% 38,850 76.66% 1,542 3.04% 108 0.21% 1,877 3.70% 68 0.13% 0	49,491 4 0.01% 6,068 12.26% 37,906 76.59% 1,528 3.09% 352 0.71% 1,489 3.01% 65 0.13% 0



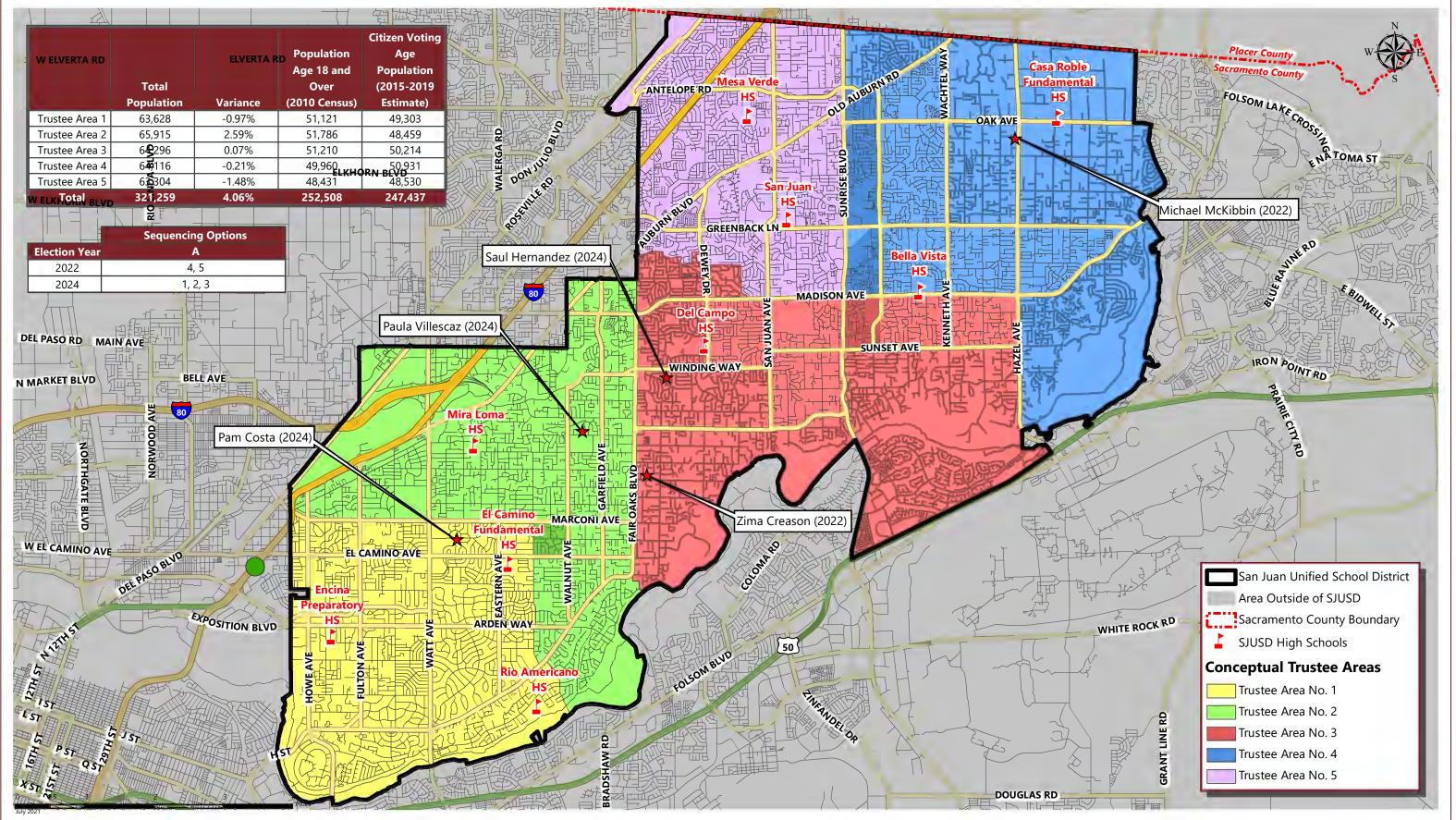


FIVE TRUSTEE AREAS - CONCEPTUAL SCENARIO 3

		Total Popul	ation (2010 Cens	us)		
	Trustee Area 1	Trustee Area 2	Trustee Area 3	Trustee Area 4	Trustee Area 5	Variance
Population	64,742	64,122	64,107	64,448	63,840	-
Deputation Variance	490	-130	-145	196	-412	
Population Variance	0.76%	-0.20%	-0.23%	0.31%	-0.64%	1.40%
Hispanis/Lating	10,853	10,228	8,382	5,954	10,515	
Hispanic/Latino	16.76%	15.95%	13.08%	9.24%	16.47%	
White	41,768	42,814	47,620	51,652	46,432	
white	64.51%	66.77%	74.28%	80.15%	72.73%	
Black/	4,637	4,687	2,420	966	1,897	
African American	7.16%	7.31%	3.77%	1.50%	2.97%	
American Indian/	334	463	447	343	376	
Alaska Native	0.52%	0.72%	0.70%	0.53%	0.59%	
A sien	4,194	2,965	2,254	3,283	2,013	
Asian	6.48%	4.62%	3.52%	5.09%	3.15%	
Native Hawaiian/	299	317	246	125	269	
Other Pacific Islander	0.46%	0.49%	0.38%	0.19%	0.42%	
Other	156	120	149	114	68	
Other	0.24%	0.19%	0.23%	0.18%	0.11%	
Two or More Races	2,501	2,528	2,589	2,011	2,270	
Two or more Races	3.86%	3.94%	4.04%	3.12%	3.56%	

	_	Total Population (2020 Geolytics Estimate)						
	Trustee Area 1	Trustee Area 2	Trustee Area 3	Trustee Area 4	Trustee Area 5			
Population	67,306	66,231	66,348	64,621	67,320			
Deputation Variance	941	-134	-17	-1,744	955			
Population Variance	1.42%	-0.20%	-0.03%	-2.63%	1.44%	4.07%		

		Population 18	and Over (2010 C	ensus)	
	Trustee Area 1	Trustee Area 2	Trustee Area 3	Trustee Area 4	Trustee Area 5
Population	52,156	50,478	50,350	50,702	48,822
	1,654	-24	-152	200	-1,680
opulation Variance	3.28%	-0.05%	-0.30%	0.40%	-3.33%
	7,339	6,641	5,359	3,970	6,644
Hispanic/Latino	14.07%	13.16%	10.64%	7.83%	13.61%
\ A (_ :+ _	35,646	35,770	39,256	41,789	37,221
White	68.34%	70.86%	77.97%	82.42%	76.24%
Black/	3,465	3,465	1,760	724	1,421
African American	6.64%	6.86%	3.50%	1.43%	2.91%
American Indian/	261	379	352	269	306
Alaska Native	0.50%	0.75%	0.70%	0.53%	0.63%
•	3,611	2,391	1,883	2,628	1,668
Asian	6.92%	4.74%	3.74%	5.18%	3.42%
Native Hawaiian/	235	238	191	102	211
ther Pacific Islander	0.45%	0.47%	0.38%	0.20%	0.43%
	119	91	107	72	39
Other	0.23%	0.18%	0.21%	0.14%	0.08%
	1,480	1,503	1,442	1,148	1,312
wo or More Races	2.84%	2.98%	2.86%	2.26%	2.69%
	Citizen	s by Voting Age [Population Estima	ate (2015-2019)	_
_	Citizen Trustee Area 1	s by Voting Age F Trustee Area 2	Population Estima Trustee Area 3	ate (2015-2019) Trustee Area 4	Trustee Area 5
Population					Trustee Area 5 48,856
Population	Trustee Area 1	Trustee Area 2	Trustee Area 3	Trustee Area 4	
	Trustee Area 1 51,428	Trustee Area 2 46,325	Trustee Area 3 50,313	Trustee Area 4 50,515	48,856
opulation Variance	Trustee Area 1 51,428 1,941	Trustee Area 2 46,325 -3,162	Trustee Area 3 50,313 826	Trustee Area 4 50,515 1,028	48,856 -631
	Trustee Area 1 51,428 1,941 3.92%	Trustee Area 2 46,325 -3,162 -6.39%	Trustee Area 3 50,313 826 1.67%	Trustee Area 4 50,515 1,028 2.08%	48,856 -631 -1.28%
opulation Variance Hispanic/Latino	Trustee Area 1 51,428 1,941 3.92% 7,925	Trustee Area 2 46,325 -3,162 -6.39% 5,999	Trustee Area 3 50,313 826 1.67% 5,734	Trustee Area 4 50,515 1,028 2.08% 4,987	48,856 -631 -1.28% 6,620
opulation Variance	Trustee Area 1 51,428 1,941 3.92% 7,925 15.41%	Trustee Area 2 46,325 -3,162 -6.39% 5,999 12.95%	Trustee Area 3 50,313 826 1.67% 5,734 11.40%	Trustee Area 4 50,515 1,028 2.08% 4,987 9.87%	48,856 -631 -1.28% 6,620 13.55%
opulation Variance Hispanic/Latino	Trustee Area 1 51,428 1,941 3.92% 7,925 15.41% 33,628	Trustee Area 2 46,325 -3,162 -6.39% 5,999 12.95% 31,372	Trustee Area 3 50,313 826 1.67% 5,734 11.40% 38,500	Trustee Area 4 50,515 1,028 2.08% 4,987 9.87% 39,564	48,856 -631 -1.28% 6,620 13.55% 37,168
pulation Variance Hispanic/Latino White Black/	Trustee Area 1 51,428 1,941 3.92% 7,925 15.41% 33,628 65.39%	Trustee Area 2 46,325 -3,162 -6.39% 5,999 12.95% 31,372 67.72%	Trustee Area 3 50,313 826 1.67% 5,734 11.40% 38,500 76.52% 38	Trustee Area 450,5151,0282.08%4,9879.87%39,56478.32%	48,856 -631 -1.28% 6,620 13.55% 37,168 76.08%
pulation Variance Hispanic/Latino White Black/ African American	Trustee Area 1 51,428 1,941 3.92% 7,925 15.41% 33,628 65.39% 4,287	Trustee Area 2 46,325 -3,162 -6.39% 5,999 12.95% 31,372 67.72% 4,450	Trustee Area 350,3138261.67%5,73411.40%38,50076.52%1,974	Trustee Area 450,5151,0282.08%4,9879.87%39,56478.32%1,048	48,856 -631 -1.28% 6,620 13.55% 37,168 76.08% 1,516
opulation Variance Hispanic/Latino White Black/ African American	Trustee Area 1 51,428 1,941 3.92% 7,925 15.41% 33,628 65.39% 4,287 8.34%	Trustee Area 2 46,325 -3,162 -6.39% 5,999 12.95% 31,372 67.72% 4,450 9.61%	Trustee Area 350,3138261.67%5,73411.40%38,50076.52%1,9743.92%	Trustee Area 450,5151,0282.08%4,9879.87%39,56478.32%1,0482.07%	48,856 -631 -1.28% 6,620 13.55% 37,168 76.08% 1,516 3.10%
Dpulation Variance Hispanic/Latino White Black/ African American American Indian/ Alaska Native	Trustee Area 1 51,428 1,941 3.92% 7,925 15.41% 33,628 65.39% 4,287 8.34% 150	Trustee Area 2 46,325 -3,162 -6.39% 5,999 12.95% 31,372 67.72% 4,450 9.61% 303	Trustee Area 350,3138261.67%5,73411.40%38,50076.52%1,9743.92%78	Trustee Area 450,5151,0282.08%4,9879.87%39,56478.32%1,0482.07%206	48,856 -631 -1.28% 6,620 13.55% 37,168 76.08% 1,516 3.10% 314
pulation Variance Hispanic/Latino White Black/ African American American Indian/	Trustee Area 1 51,428 1,941 3.92% 7,925 15.41% 33,628 65.39% 4,287 8.34% 150 0.29%	Trustee Area 2 46,325 -3,162 -6.39% 5,999 12.95% 31,372 67.72% 4,450 9.61% 303 0.65%	Trustee Area 3 50,313 826 1.67% 5,734 11.40% 38,500 76.52% 1,974 3.92% 78 0.16%	Trustee Area 450,5151,0282.08%4,9879.87%39,56478.32%1,0482.07%2060.41%	48,856 -631 -1.28% 6,620 13.55% 37,168 76.08% 1,516 3.10% 314 0.64%
pulation Variance Hispanic/Latino White Black/ African American American Indian/ Alaska Native Asian	Trustee Area 1 51,428 1,941 3.92% 7,925 15.41% 33,628 65.39% 4,287 8.34% 150 0.29% 3,669	Trustee Area 2 46,325 -3,162 -6.39% 5,999 12.95% 31,372 67.72% 4,450 9.61% 303 0.65% 2,312	Trustee Area 350,3138261.67%5,73411.40%38,50076.52%1,9743.92%780.16%2,160	Trustee Area 450,5151,0282.08%4,9879.87%39,56478.32%1,0482.07%2060.41%2,428	48,856 -631 -1.28% 6,620 13.55% 37,168 76.08% 1,516 3.10% 314 0.64% 1,713
opulation Variance Hispanic/Latino White Black/ African American American Indian/ Alaska Native Asian Native Hawaiian/	Trustee Area 151,4281,9413.92%7,92515.41%33,62865.39%4,2878.34%1500.29%3,6697.13%	Trustee Area 2 46,325 -3,162 -6.39% 5,999 12.95% 31,372 67.72% 4,450 9.61% 303 0.65% 2,312 4.99%	Trustee Area 350,3138261.67%5,73411.40%38,50076.52%1,9743.92%780.16%2,1604.29%	Trustee Area 450,5151,0282.08%4,9879.87%39,56478.32%1,0482.07%2060.41%2,4284.81%	48,856 -631 -1.28% 6,620 13.55% 37,168 76.08% 1,516 3.10% 314 0.64% 1,713 3.51%
Population Variance Hispanic/Latino White Black/ African American American Indian/ Alaska Native Asian Native Hawaiian/ ther Pacific Islander	Trustee Area 1 51,428 1,941 3.92% 7,925 15.41% 33,628 65.39% 4,287 8.34% 150 0.29% 3,669 7.13% 124	Trustee Area 2 46,325 -3,162 -6.39% 5,999 12.95% 31,372 67.72% 4,450 9.61% 303 0.65% 2,312 4.99% 194	Trustee Area 3 50,313 826 1.67% 5,734 11.40% 38,500 76.52% 1,974 3.92% 78 0.16% 2,160 4.29% 44	Trustee Area 4 50,515 1,028 2.08% 4,987 9.87% 39,564 78.32% 1,048 2.07% 206 0.41% 2,428 4.81% 60	48,856 -631 -1.28% 6,620 13.55% 37,168 76.08% 1,516 3.10% 314 0.64% 1,713 3.51% 64
Population Variance Hispanic/Latino White Black/ African American American Indian/ Alaska Native Asian	Trustee Area 1 51,428 1,941 3.92% 7,925 15.41% 33,628 65.39% 4,287 8.34% 150 0.29% 3,669 7.13% 124 0.24%	Trustee Area 2 46,325 -3,162 -6.39% 5,999 12.95% 31,372 67.72% 4,450 9.61% 303 0.65% 2,312 4.99% 194 0.42%	Trustee Area 3 50,313 826 1.67% 5,734 11.40% 38,500 76.52% 1,974 3.92% 78 0.16% 2,160 4.29% 44 0.09%	Trustee Area 4 50,515 1,028 2.08% 4,987 9.87% 39,564 78.32% 1,048 2.07% 206 0.41% 2,428 4.81% 60 0.12%	48,856 -631 -1.28% 6,620 13.55% 37,168 76.08% 1,516 3.10% 314 0.64% 1,713 3.51% 64 0.13%
Population Variance Hispanic/Latino White Black/ African American American Indian/ Alaska Native Asian Native Hawaiian/ ther Pacific Islander	Trustee Area 1 51,428 1,941 3.92% 7,925 15.41% 33,628 65.39% 4,287 8.34% 150 0.29% 3,669 7.13% 124 0.24% 0	Trustee Area 2 46,325 -3,162 -6.39% 5,999 12.95% 31,372 67.72% 4,450 9.61% 303 0.65% 2,312 4.99% 194 0.42% 0	Trustee Area 3 50,313 826 1.67% 5,734 11.40% 38,500 76.52% 1,974 3.92% 78 0.16% 2,160 4.29% 44 0.09% 0	Trustee Area 4 50,515 1,028 2.08% 4,987 9.87% 39,564 78.32% 1,048 2.07% 206 0.41% 2,428 4.81% 60 0.12% 0	48,856 -631 -1.28% 6,620 13.55% 37,168 76.08% 1,516 3.10% 314 0.64% 1,713 3.51% 64 0.13% 0



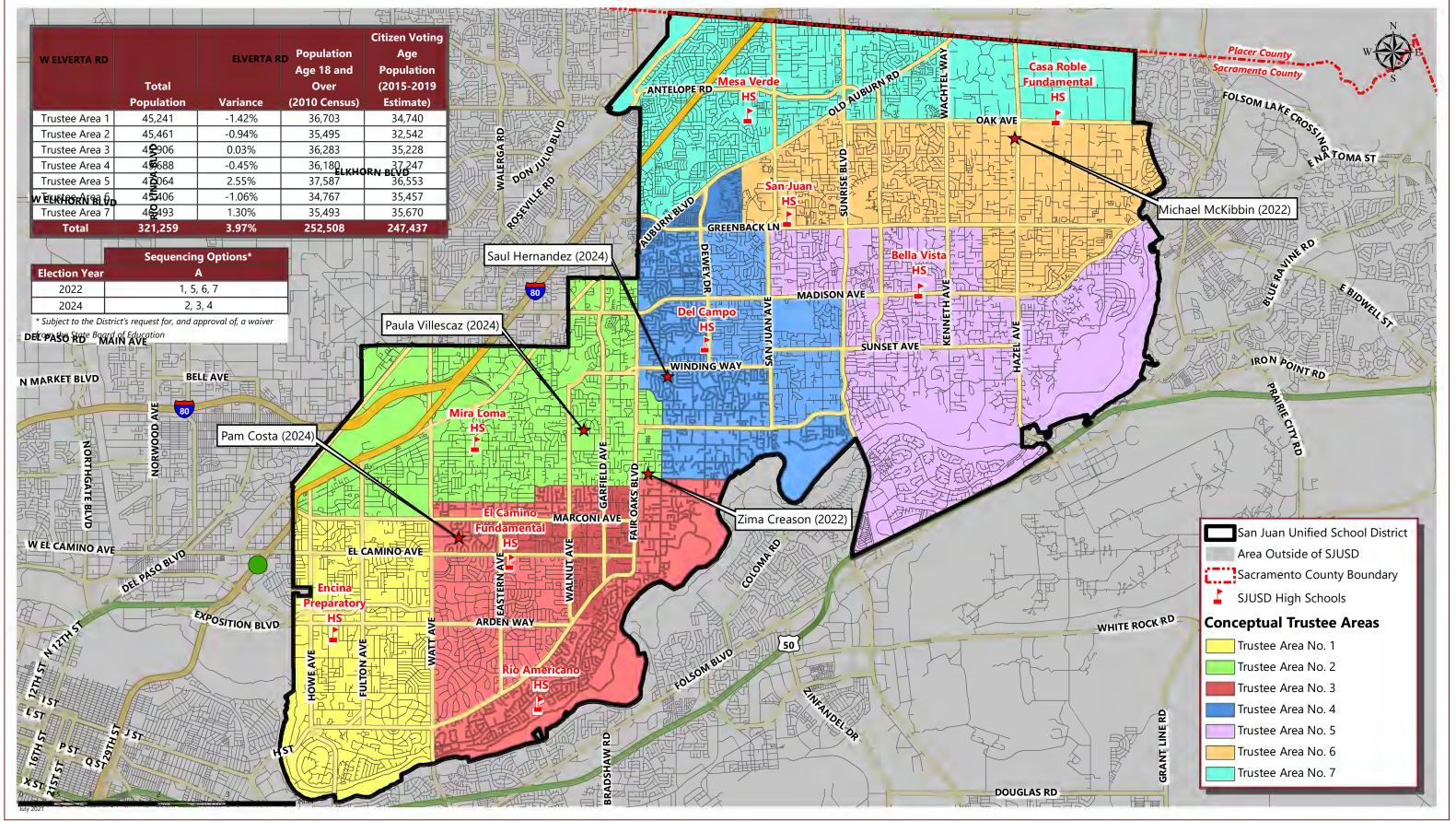


FIVE TRUSTEE AREAS - CONCEPTUAL SCENARIO 4

_		Total Popul	ation (2010 Cens	us)		
	Trustee Area 1	Trustee Area 2	Trustee Area 3	Trustee Area 4	Trustee Area 5	Variance
Population	63,628	65,915	64,296	64,116	63,304	
Deputation Variance	-624	1,663	44	-136	-948	
Population Variance	-0.97%	2.59%	0.07%	-0.21%	-1.48%	4.06%
Llisponis/Lating	11,759	9,583	6,351	7,361	10,878	
Hispanic/Latino	18.48%	14.54%	9.88%	11.48%	17.18%	
White	39,213	45,379	49,584	50,848	45,262	
white	61.63%	68.84%	77.12%	79.31%	71.50%	
Black/	5,119	4,370	1,985	1,056	2,077	
African American	8.05%	6.63%	3.09%	1.65%	3.28%	
American Indian/	372	444	364	396	387	
Alaska Native	0.58%	0.67%	0.57%	0.62%	0.61%	
Acien	4,135	3,118	3,348	2,097	2,011	
Asian	6.50%	4.73%	5.21%	3.27%	3.18%	
Native Hawaiian/	323	317	187	165	264	
Other Pacific Islander	0.51%	0.48%	0.29%	0.26%	0.42%	
Other	155	139	120	95	98	
Other	0.24%	0.21%	0.19%	0.15%	0.15%	
Two or More Deces	2,552	2,565	2,357	2,098	2,327	
Two or More Races	4.01%	3.89%	3.67%	3.27%	3.68%	

P						
	Trustee Area 1	Trustee Area 2	Trustee Area 3	Trustee Area 4	Trustee Area 5	
Population	67,025	67,492	64,169	66,070	67,070	
Deputation Variance	660	1,127	-2,196	-295	705	
Population Variance	0.99%	1.70%	-3.31%	-0.44%	1.06%	5.01%

Population 18 and Over (2010 Census)											
	Trustee Area 1	Trustee Area 2	Trustee Area 3	Trustee Area 4	Trustee Area 5						
Population	51,121	51,786	51,210	49,960	48,431						
	619	1,284	708	-542	-2,071						
pulation Variance	1.23%	2.54%	1.40%	-1.07%	-4.10%						
	7,974	6,153	4,151	4,824	6,851						
Hispanic/Latino	15.60%	11.88%	8.11%	9.66%	14.15%						
	33,570	37,744	41,138	40,837	36,393						
White	65.67%	72.88%	80.33%	81.74%	75.14%						
Black/	3,845	3,188	1,446	803	1,553						
African American	7.52%	6.16%	2.82%	1.61%	3.21%						
American Indian/	291	359	290	315	312						
Alaska Native	0.57%	0.69%	0.57%	0.63%	0.64%						
Acien	3,544	2,520	2,669	1,785	1,663						
Asian	6.93%	4.87%	5.21%	3.57%	3.43%						
Native Hawaiian/	251	238	147	133	208						
ther Pacific Islander	0.49%	0.46%	0.29%	0.27%	0.43%						
Other	116	102	84	65	61						
Other	0.23%	0.20%	0.16%	0.13%	0.13%						
	1,530	1,482	1,285	1,198	1,390						
vo or More Races	2.99%	2.86%	2.51%	2.40%	2.87%						
	Citizon	c by Voting Ago [Consulation Estima	ata (2015-2010)							
	Citizen Trustee Area 1	s by Voting Age F Trustee Area 2	Population Estima Trustee Area 3	ate (2015-2019) Trustee Area 4	Trustee Area 5						
Population					Trustee Area 5 48,530						
Population	Trustee Area 1	Trustee Area 2	Trustee Area 3	Trustee Area 4							
	Trustee Area 1 49,303	Trustee Area 2 48,459	Trustee Area 3 50,214	Trustee Area 4 50,931	48,530						
pulation Variance	Trustee Area 1 49,303 -184	Trustee Area 2 48,459 -1,028	Trustee Area 3 50,214 727	Trustee Area 4 50,931 1,444	48,530 -957						
	Trustee Area 1 49,303 -184 -0.37%	Trustee Area 2 48,459 -1,028 -2.08%	Trustee Area 3 50,214 727 1.47%	Trustee Area 4 50,931 1,444 2.92%	48,530 -957 -1.93%						
pulation Variance Hispanic/Latino	Trustee Area 1 49,303 -184 -0.37% 7,999	Trustee Area 2 48,459 -1,028 -2.08% 6,070	Trustee Area 3 50,214 727 1.47% 4,772	Trustee Area 4 50,931 1,444 2.92% 5,673	48,530 -957 -1.93% 6,751						
pulation Variance	Trustee Area 1 49,303 -184 -0.37% 7,999 16.22%	Trustee Area 2 48,459 -1,028 -2.08% 6,070 12.53%	Trustee Area 3 50,214 727 1.47% 4,772 9.50%	Trustee Area 4 50,931 1,444 2.92% 5,673 11.14%	48,530 -957 -1.93% 6,751 13.91%						
pulation Variance Hispanic/Latino	Trustee Area 1 49,303 -184 -0.37% 7,999 16.22% 31,136	Trustee Area 2 48,459 -1,028 -2.08% 6,070 12.53% 33,588	Trustee Area 3 50,214 727 1.47% 4,772 9.50% 39,115	Trustee Area 4 50,931 1,444 2.92% 5,673 11.14% 39,761	48,530 -957 -1.93% 6,751 13.91% 36,632						
pulation Variance Hispanic/Latino White Black/	Trustee Area 1 49,303 -184 -0.37% 7,999 16.22% 31,136 63.15%	Trustee Area 2 48,459 -1,028 -2.08% 6,070 12.53% 33,588 69.31%	Trustee Area 3 50,214 727 1.47% 4,772 9.50% 39,115 77.90%	Trustee Area 450,9311,4442.92%5,67311.14%39,76178.07%	48,530 -957 -1.93% 6,751 13.91% 36,632 75.48%						
oulation Variance Hispanic/Latino White Black/ frican American	Trustee Area 1 49,303 -184 -0.37% 7,999 16.22% 31,136 63.15% 4,754	Trustee Area 2 48,459 -1,028 -2.08% 6,070 12.53% 33,588 69.31% 4,082	Trustee Area 350,2147271.47%4,7729.50%39,11577.90%1,347	Trustee Area 450,9311,4442.92%5,67311.14%39,76178.07%1,275	48,530 -957 -1.93% 6,751 13.91% 36,632 75.48% 1,817						
pulation Variance Hispanic/Latino White Black/ frican American	Trustee Area 1 49,303 -184 -0.37% 7,999 16.22% 31,136 63.15% 4,754 9.64%	Trustee Area 2 48,459 -1,028 -2.08% 6,070 12.53% 33,588 69.31% 4,082 8.42%	Trustee Area 350,2147271.47%4,7729.50%39,11577.90%1,3472.68%	Trustee Area 450,9311,4442.92%5,67311.14%39,76178.07%1,2752.50%	48,530 -957 -1.93% 6,751 13.91% 36,632 75.48% 1,817 3.74%						
pulation Variance Hispanic/Latino White Black/ ofrican American omerican Indian/ Alaska Native	Trustee Area 1 49,303 -184 -0.37% 7,999 16.22% 31,136 63.15% 4,754 9.64% 232	Trustee Area 2 48,459 -1,028 -2.08% 6,070 12.53% 33,588 69.31% 4,082 8.42% 236	Trustee Area 350,2147271.47%4,7729.50%39,11577.90%1,3472.68%97	Trustee Area 450,9311,4442.92%5,67311.14%39,76178.07%1,2752.50%281	48,530 -957 -1.93% 6,751 13.91% 36,632 75.48% 1,817 3.74% 205						
oulation Variance lispanic/Latino White Black/ rican American merican Indian/	Trustee Area 1 49,303 -184 -0.37% 7,999 16.22% 31,136 63.15% 4,754 9.64% 232 0.47%	Trustee Area 2 48,459 -1,028 -2.08% 6,070 12.53% 33,588 69.31% 4,082 8.42% 236 0.49%	Trustee Area 350,2147271.47%4,7729.50%39,11577.90%1,3472.68%970.19%	Trustee Area 450,9311,4442.92%5,67311.14%39,76178.07%1,2752.50%2810.55%	48,530 -957 -1.93% 6,751 13.91% 36,632 75.48% 1,817 3.74% 205 0.42%						
pulation Variance Hispanic/Latino White Black/ African American American Indian/ Alaska Native Asian	Trustee Area 149,303-184-0.37%7,99916.22%31,13663.15%4,7549.64%2320.47%3,443	Trustee Area 2 48,459 -1,028 -2.08% 6,070 12.53% 33,588 69.31% 4,082 8.42% 236 0.49% 2,592	Trustee Area 350,2147271.47%4,7729.50%39,11577.90%1,3472.68%970.19%2,887	Trustee Area 450,9311,4442.92%5,67311.14%39,76178.07%1,2752.50%2810.55%1,754	48,530 -957 -1.93% 6,751 13.91% 36,632 75.48% 1,817 3.74% 205 0.42% 1,606						
pulation Variance Hispanic/Latino White Black/ African American American Indian/ Alaska Native Asian Native Hawaiian/	Trustee Area 1 49,303 -184 -0.37% 7,999 16.22% 31,136 63.15% 4,754 9.64% 232 0.47% 3,443 6.98%	Trustee Area 2 48,459 -1,028 -2.08% 6,070 12.53% 33,588 69.31% 4,082 8.42% 236 0.49% 2,592 5.35%	Trustee Area 350,2147271.47%4,7729.50%39,11577.90%1,3472.68%970.19%2,8875.75%	Trustee Area 450,9311,4442.92%5,67311.14%39,76178.07%1,2752.50%2810.55%1,7543.44%	48,530 -957 -1.93% 6,751 13.91% 36,632 75.48% 1,817 3.74% 205 0.42% 1,606 3.31%						
opulation Variance Hispanic/Latino White Black/ African American American Indian/ Alaska Native Asian Native Hawaiian/ ther Pacific Islander	Trustee Area 1 49,303 -184 -0.37% 7,999 16.22% 31,136 63.15% 4,754 9.64% 232 0.47% 3,443 6.98% 180	Trustee Area 2 48,459 -1,028 -2.08% 6,070 12.53% 33,588 69.31% 4,082 8.42% 236 0.49% 2,592 5.35% 138	Trustee Area 3 50,214 727 1.47% 4,772 9.50% 39,115 77.90% 1,347 2.68% 97 0.19% 2,887 5.75% 70	Trustee Area 450,9311,4442.92%5,67311.14%39,76178.07%1,2752.50%2810.55%1,7543.44%25	48,530 -957 -1.93% 6,751 13.91% 36,632 75.48% 1,817 3.74% 205 0.42% 1,606 3.31% 73						
Population Variance Hispanic/Latino White Black/ African American American Indian/ Alaska Native	Trustee Area 1 49,303 -184 -0.37% 7,999 16.22% 31,136 63.15% 4,754 9.64% 232 0.47% 3,443 6.98% 180 0.37%	Trustee Area 2 48,459 -1,028 -2.08% 6,070 12.53% 33,588 69.31% 4,082 8.42% 236 0.49% 2,592 5.35% 138 0.28%	Trustee Area 3 50,214 727 1.47% 4,772 9.50% 39,115 77.90% 1,347 2.68% 97 0.19% 2,887 5.75% 70 0.14%	Trustee Area 450,9311,4442.92%5,67311.14%39,76178.07%1,2752.50%2810.55%1,7543.44%250.05%	48,530 -957 -1.93% 6,751 13.91% 36,632 75.48% 1,817 3.74% 205 0.42% 1,606 3.31% 73 0.15%						
opulation Variance Hispanic/Latino White Black/ African American American Indian/ Alaska Native Asian Native Hawaiian/ ther Pacific Islander	Trustee Area 1 49,303 -184 -0.37% 7,999 16.22% 31,136 63.15% 4,754 9.64% 232 0.47% 3,443 6.98% 180 0.37% 0	Trustee Area 2 48,459 -1,028 -2.08% 6,070 12.53% 33,588 69.31% 4,082 8.42% 236 0.49% 2,592 5.35% 138 0.28% 0	Trustee Area 3 50,214 727 1.47% 4,772 9.50% 39,115 77.90% 1,347 2.68% 97 0.19% 2,887 5.75% 70 0.14% 0	Trustee Area 4 50,931 1,444 2.92% 5,673 11.14% 39,761 78.07% 1,275 2.50% 281 0.55% 1,754 3.44% 25 0.05% 0	48,530 -957 -1.93% 6,751 13.91% 36,632 75.48% 1,817 3.74% 205 0.42% 1,606 3.31% 73 0.15% 0						





SEVEN TRUSTEE AREAS - CONCEPTUAL SCENARIO 1

Asian

Native Hawaiian/

Other Pacific Islander

Other

Two or More Races

2,768

7.97%

50

0.14%

0

0.00%

1,276

3.67%

1,866

5.73%

15

0.05%

0

0.00%

1,165

3.58%

1,666

4.73%

253

0.72%

0

0.00%

1,096

3.11%

-			Total Popul	ation (2010 Cens	us)			
	Trustee Area 1	Trustee Area 2	Trustee Area 3	Trustee Area 4	Trustee Area 5	Trustee Area 6	Trustee Area 7	Variance
Population	45,241	45,461	45,906	45,688	47,064	45,406	46,493	_
Dopulation Variance	-653	-433	12	-206	1,170	-488	599	
Population Variance	-1.42%	-0.94%	0.03%	-0.45%	2.55%	-1.06%	1.30%	3.97%
Hispanic/Latino	10,107	7,061	5,012	5,311	5,122	6,271	7,048	
Hispanic/Latino	22.34%	15.53%	10.92%	11.62%	10.88%	13.81%	15.16%	
White	24,588	30,656	34,587	34,894	36,115	34,602	34,844	
white	54.35%	67.43%	75.34%	76.37%	76.74%	76.21%	74.94%	
Black/	4,723	3,174	1,961	1,629	982	1,066	1,072	
African American	10.44%	6.98%	4.27%	3.57%	2.09%	2.35%	2.31%	
American Indian/	264	324	268	297	241	292	277	
Alaska Native	0.58%	0.71%	0.58%	0.65%	0.51%	0.64%	0.60%	
Acian	3,168	2,070	2,281	1,489	2,848	1,456	1,397	
Asian	7.00%	4.55%	4.97%	3.26%	6.05%	3.21%	3.00%	
Native Hawaiian/	275	259	128	179	98	159	158	
Other Pacific Islander	0.61%	0.57%	0.28%	0.39%	0.21%	0.35%	0.34%	
Other	108	104	97	73	102	75	48	
Other	0.24%	0.23%	0.21%	0.16%	0.22%	0.17%	0.10%	
Two or More Decos	2,008	1,813	1,572	1,816	1,556	1,485	1,649	
Two or More Races	4.44%	3.99%	3.42%	3.97%	3.31%	3.27%	3.55%	

			Total Population	(2020 Geolytics E	stimate)		_	
	Trustee Area 1	Trustee Area 2	Trustee Area 3	Trustee Area 4	Trustee Area 5	Trustee Area 6	Trustee Area 7	Variance
Population	49,296	47,048	45,727	45,800	47,382	48,436	48,137	-
Population Variance	1,892	-356	-1,677	-1,604	-22	1,032	733	
	3.99%	-0.75%	-3.54%	-3.38%	-0.05%	2.18%	1.55%	7.53%

			Population 18	and Over (2010 C	Census)		
	Trustee Area 1	Trustee Area 2	Trustee Area 3	Trustee Area 4	Trustee Area 5	Trustee Area 6	Trustee Area 7
Population	36,703	35,495	36,283	36,180	37,587	34,767	35,493
Deputation Mariance	630	-578	210	107	1,514	-1,306	-580
Population Variance	1.75%	-1.60%	0.58%	0.30%	4.20%	-3.62%	-1.61%
	6,878	4,512	3,255	3,423	3,398	3,987	4,500
Hispanic/Latino	18.74%	12.71%	8.97%	9.46%	9.04%	11.47%	12.68%
\ \ // '.	21,731	25,481	28,459	28,905	29,866	27,513	27,727
White	59.21%	71.79%	78.44%	79.89%	79.46%	79.14%	78.12%
Black/	3,558	2,296	1,450	1,182	780	764	805
African American	9.69%	6.47%	4.00%	3.27%	2.08%	2.20%	2.27%
American Indian/	214	268	203	229	198	232	223
Alaska Native	0.58%	0.76%	0.56%	0.63%	0.53%	0.67%	0.63%
	2,772	1,652	1,854	1,258	2,262	1,239	1,144
Asian	7.55%	4.65%	5.11%	3.48%	6.02%	3.56%	3.22%
Native Hawaiian/	214	188	103	142	78	118	134
Other Pacific Islander	0.58%	0.53%	0.28%	0.39%	0.21%	0.34%	0.38%
	81	75	75	53	72	41	31
Other	0.22%	0.21%	0.21%	0.15%	0.19%	0.12%	0.09%
	1,255	1,023	884	988	933	873	929
Two or More Races	3.42%	2.88%	2.44%	2.73%	2.48%	2.51%	2.62%
		Citizen	s by Voting Age I	Population Estim	ate (2015-2019)		
	Trustee Area 1	Trustee Area 2	Trustee Area 3	Trustee Area 4	Trustee Area 5	Trustee Area 6	Trustee Area 7
Population	34,740	32,542	35,228	37,247	36,553	35,457	35,670
	-608	-2,806	-120	1,899	1,205	109	322
Population Variance	-1.72%	-7.94%	-0.34%	5.37%	3.41%	0.31%	0.91%
	6,416	4,356	3,686	4,238	3,467	4,271	4,831
Hispanic/Latino	18.47%	13.39%	10.46%	11.38%	9.48%	12.05%	13.54%
\ \ / _ : + -	19,695	22,244	26,451	28,936	28,428	27,070	27,408
White	56.69%	68.35%	75.09%	77.69%	77.77%	76.35%	76.84%
Black/	4,418	2,724	1,892	1,116	1,122	1,133	870
African American	12.72%	8.37%	5.37%	3.00%	3.07%	3.20%	2.44%
American Indian/	117	172	184	38	98	221	221
Alaska Native	0.34%	0.53%	0.52%	0.10%	0.27%	0.62%	0.62%
		1.2.2.2		1			

1,506

4.04%

47

0.13%

0

0.00%

1,366

3.67%

2,244

6.14%

35

0.10%

0

0.00%

1,159

3.17%

994

2.80%

42

0.12%

1

0.00%

1,726

4.87%

1,238

3.47%

44

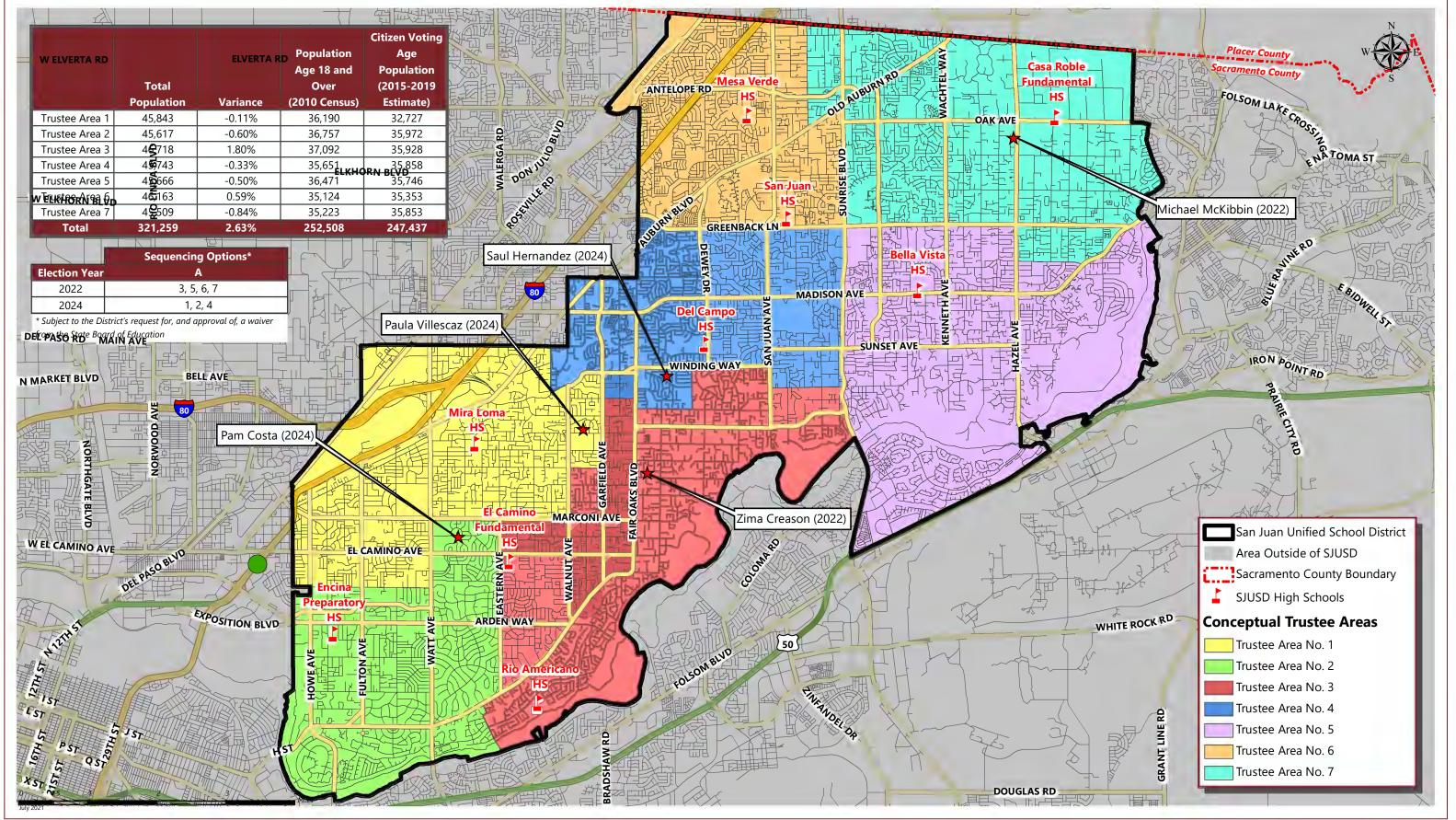
0.12%

2

0.01%

1,058

2.97%

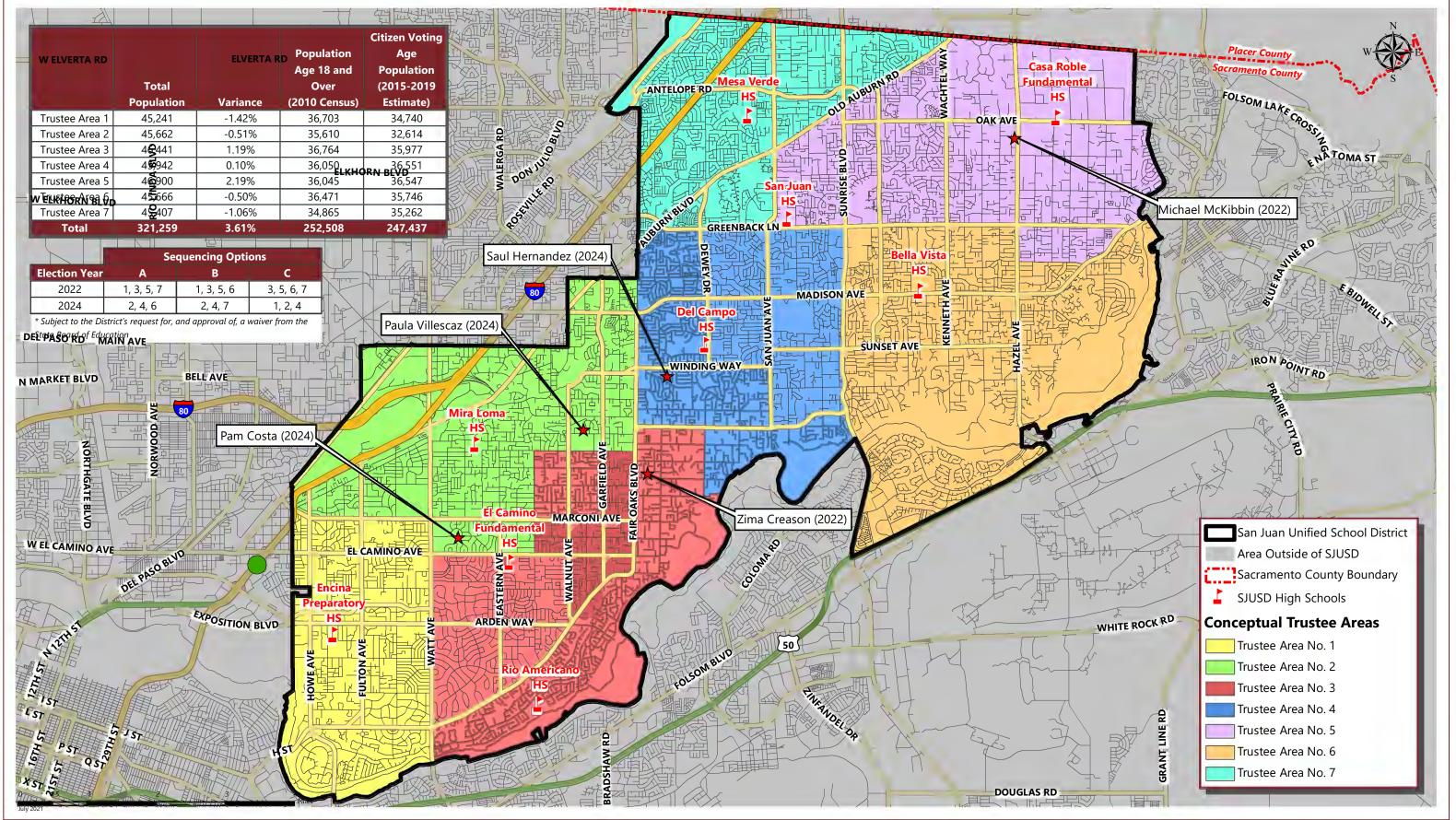




			Total Popul	ation (2010 Cens	us)			
	Trustee Area 1	Trustee Area 2	Trustee Area 3	Trustee Area 4	Trustee Area 5	Trustee Area 6	Trustee Area 7	Variance
Population	45,843	45,617	46,718	45,743	45,666	46,163	45,509	_
Deputation Variance	-51	-277	824	-151	-228	269	-385	
Population Variance	-0.11%	-0.60%	1.80%	-0.33%	-0.50%	0.59%	-0.84%	2.63%
llicpopie/Latipo	8,507	8,397	5,061	6,047	4,585	8,009	5,326	_
Hispanic/Latino	18.56%	18.41%	10.83%	13.22%	10.04%	17.35%	11.70%	
White	29,348	27,434	35,199	33,770	35,585	33,041	35,909	
white	64.02%	60.14%	75.34%	73.83%	77.92%	71.57%	78.91%	
Black/	3,468	4,063	1,989	1,940	849	1,454	844	
African American	7.56%	8.91%	4.26%	4.24%	1.86%	3.15%	1.85%	
American Indian/	294	264	273	339	240	265	288	
Alaska Native	0.64%	0.58%	0.58%	0.74%	0.53%	0.57%	0.63%	
Asian	2,146	3,177	2,200	1,536	2,734	1,489	1,427	
Asian	4.68%	6.96%	4.71%	3.36%	5.99%	3.23%	3.14%	
Native Hawaiian/	224	261	160	192	89	201	129	
Other Pacific Islander	0.49%	0.57%	0.34%	0.42%	0.19%	0.44%	0.28%	
Other	99	123	71	118	80	54	62	
Other	0.22%	0.27%	0.15%	0.26%	0.18%	0.12%	0.14%	
Two or More Decos	1,757	1,898	1,765	1,801	1,504	1,650	1,524	
Two or More Races	3.83%	4.16%	3.78%	3.94%	3.29%	3.57%	3.35%	

			Total Population	(2020 Geolytics E	stimate)		_	
	Trustee Area 1	Trustee Area 2	Trustee Area 3	Trustee Area 4	Trustee Area 5	Trustee Area 6	Trustee Area 7	Variance
Population	47,434	48,671	47,121	46,962	45,716	48,729	47,193	-
Population Variance	30	1,267	-283	-442	-1,688	1,325	-211	
	0.06%	2.67%	-0.60%	-0.93%	-3.56%	2.80%	-0.44%	6.36%

	Population 18 and Over (2010 Census)										
	Trustee Area 1	Trustee Area 2	Trustee Area 3	Trustee Area 4	Trustee Area 5	Trustee Area 6	Trustee Area 7				
Population	36,190	36,757	37,092	35,651	36,471	35,124	35,223				
Dopulation Variance	117	684	1,019	-422	398	-949	-850				
Population Variance	0.33%	1.90%	2.83%	-1.17%	1.10%	-2.63%	-2.36%				
Lliepenie /Letine	5,504	5,771	3,262	3,876	3,043	5,005	3,492				
Hispanic/Latino	15.21%	15.70%	8.79%	10.87%	8.34%	14.25%	9.91%				
White	24,813	23,573	29,192	27,613	29,386	26,443	28,662				
white	68.56%	64.13%	78.70%	77.45%	80.57%	75.28%	81.37%				
Black/	2,569	3,036	1,473	1,389	676	1,067	625				
African American	7.10%	8.26%	3.97%	3.90%	1.85%	3.04%	1.77%				
American Indian/	245	207	213	264	194	218	226				
Alaska Native	0.68%	0.56%	0.57%	0.74%	0.53%	0.62%	0.64%				
A =:= =	1,761	2,735	1,802	1,280	2,162	1,222	1,219				
Asian	4.87%	7.44%	4.86%	3.59%	5.93%	3.48%	3.46%				
Native Hawaiian/	171	200	117	154	73	160	102				
Other Pacific Islander	0.47%	0.54%	0.32%	0.43%	0.20%	0.46%	0.29%				
Oth an	68	95	60	82	55	27	41				
Other	0.19%	0.26%	0.16%	0.23%	0.15%	0.08%	0.12%				
			070	002	882	982	856				
T	1,059	1,140	973	993	002	502	050				
Two or More Races	1,059 2.93%	3.10%	2.62%	2.79%	2.42%	2.80%	2.43%				
	2.93% Trustee Area 1	3.10% Citizens Trustee Area 2	2.62% s by Voting Age I Trustee Area 3	2.79% Population Estima Trustee Area 4	2.42% ate (2015-2019) Trustee Area 5	2.80% Trustee Area 6	2.43% Trustee Area 7				
Two or More Races Population	2.93% Trustee Area 1 32,727	3.10% Citizens Trustee Area 2 35,972	2.62% s by Voting Age I Trustee Area 3 35,928	2.79% Population Estima Trustee Area 4 35,858	2.42% ate (2015-2019) Trustee Area 5 35,746	2.80%	2.43% Trustee Area 7 35,853				
Population	2.93% Trustee Area 1 32,727 -2,621	3.10% Citizens Trustee Area 2 35,972 624	2.62% s by Voting Age I Trustee Area 3 35,928 580	2.79% Population Estima Trustee Area 4 35,858 510	2.42% ate (2015-2019) Trustee Area 5 35,746 398	2.80% Trustee Area 6 35,353 5	2.43% Trustee Area 7 35,853 505				
	2.93% Trustee Area 1 32,727 -2,621 -7.42%	3.10% Citizens Trustee Area 2 35,972 624 1.76%	2.62% s by Voting Age I Trustee Area 3 35,928 580 1.64%	2.79% Population Estima Trustee Area 4 35,858 510 1.44%	2.42% ate (2015-2019) Trustee Area 5 35,746 398 1.13%	2.80% Trustee Area 6 35,353 5 0.01%	2.43% Trustee Area 7 35,853 505 1.43%				
Population Population Variance	2.93% Trustee Area 1 32,727 -2,621 -7.42% 4,916	3.10% Citizens Trustee Area 2 35,972 624 1.76% 5,858	2.62% s by Voting Age I Trustee Area 3 35,928 580 1.64% 3,512	2.79% Population Estima Trustee Area 4 35,858 510	2.42% ate (2015-2019) Trustee Area 5 35,746 398	2.80% Trustee Area 6 35,353 5	2.43% Trustee Area 7 35,853 505 1.43% 4,063				
Population	2.93% Trustee Area 1 32,727 -2,621 -7.42% 4,916 15.02%	3.10% Citizens Trustee Area 2 35,972 624 1.76% 5,858 16.28%	2.62% s by Voting Age I Trustee Area 3 35,928 580 1.64% 3,512 9.78%	2.79% Population Estima Trustee Area 4 35,858 510 1.44% 4,454 12.42%	2.42% ate (2015-2019) Trustee Area 5 35,746 398 1.13% 3,332 9.32%	2.80% Trustee Area 6 35,353 5 0.01% 5,130 14.51%	2.43% Trustee Area 7 35,853 505 1.43% 4,063 11.33%				
Population Population Variance Hispanic/Latino	2.93% Trustee Area 1 32,727 -2,621 -7.42% 4,916 15.02% 21,556	3.10% Citizens Trustee Area 2 35,972 624 1.76% 5,858 16.28% 22,080	2.62% s by Voting Age I Trustee Area 3 35,928 580 1.64% 3,512 9.78% 27,472	2.79% Population Estima Trustee Area 4 35,858 510 1.44% 4,454 12.42% 26,758	2.42% ate (2015-2019) Trustee Area 5 35,746 398 1.13% 3,332 9.32% 27,868	2.80% Trustee Area 6 35,353 5 0.01% 5,130 14.51% 26,737	2.43% Trustee Area 7 35,853 505 1.43% 4,063 11.33% 27,761				
Population Population Variance Hispanic/Latino White	2.93% Trustee Area 1 32,727 -2,621 -7.42% 4,916 15.02% 21,556 65.87%	3.10% Citizens Trustee Area 2 35,972 624 1.76% 5,858 16.28% 22,080 61.38%	2.62% s by Voting Age I Trustee Area 3 35,928 580 1.64% 3,512 9.78% 27,472 76.46%	2.79% Population Estima Trustee Area 4 35,858 510 1.44% 4,454 12.42% 26,758 74.62%	2.42% ate (2015-2019) Trustee Area 5 35,746 398 1.13% 3,332 9.32% 27,868 77.96%	2.80% Trustee Area 6 35,353 5 0.01% 5,130 14.51% 26,737 75.63%	2.43% Trustee Area 7 35,853 505 1.43% 4,063 11.33% 27,761 77.43%				
Population Population Variance Hispanic/Latino	2.93% Trustee Area 1 32,727 -2,621 -7.42% 4,916 15.02% 21,556 65.87% 3,110	3.10% Citizens Trustee Area 2 35,972 624 1.76% 5,858 16.28% 22,080 61.38% 3,838	2.62% s by Voting Age I Trustee Area 3 35,928 580 1.64% 3,512 9.78% 27,472 76.46% 1,715	2.79% Population Estima Trustee Area 4 35,858 510 1.44% 4,454 12.42% 26,758 74.62% 1,638	2.42% ate (2015-2019) Trustee Area 5 35,746 398 1.13% 3,332 9.32% 27,868 77.96% 953	2.80% Trustee Area 6 35,353 5 0.01% 5,130 14.51% 26,737 75.63% 1,051	2.43% Trustee Area 7 35,853 505 1.43% 4,063 11.33% 27,761 77.43% 970				
Population Population Variance Hispanic/Latino White	2.93% Trustee Area 1 32,727 -2,621 -7.42% 4,916 15.02% 21,556 65.87% 3,110 9.50%	3.10% Citizens Trustee Area 2 35,972 624 1.76% 5,858 16.28% 22,080 61.38% 3,838 10.67%	2.62% s by Voting Age I Trustee Area 3 35,928 580 1.64% 3,512 9.78% 27,472 76.46% 1,715 4.77%	2.79% Population Estima Trustee Area 4 35,858 510 1.44% 4,454 12.42% 26,758 74.62% 1,638 4.57%	2.42% ate (2015-2019) Trustee Area 5 35,746 398 1.13% 3,332 9.32% 27,868 77.96%	2.80% Trustee Area 6 35,353 5 0.01% 5,130 14.51% 26,737 75.63%	2.43% Trustee Area 7 35,853 505 1.43% 4,063 11.33% 27,761 77.43% 970 2.71%				
Population Population Variance Hispanic/Latino White Black/	2.93% Trustee Area 1 32,727 -2,621 -7.42% 4,916 15.02% 21,556 65.87% 3,110 9.50% 166	3.10% Citizens Trustee Area 2 35,972 624 1.76% 5,858 16.28% 22,080 61.38% 3,838 10.67% 200	2.62% s by Voting Age I Trustee Area 3 35,928 580 1.64% 3,512 9.78% 27,472 76.46% 1,715 4.77% 55	2.79% Population Estima Trustee Area 4 35,858 510 1.44% 4,454 12.42% 26,758 74.62% 1,638 4.57% 90	2.42% ate (2015-2019) Trustee Area 5 35,746 398 1.13% 3,332 9.32% 27,868 77.96% 953 2.67% 142	2.80% Trustee Area 6 35,353 5 0.01% 5,130 14.51% 26,737 75.63% 1,051 2.97% 205	2.43% Trustee Area 7 35,853 505 1.43% 4,063 11.33% 27,761 77.43% 970 2.71% 193				
Population Population Variance Hispanic/Latino White Black/ African American	2.93% Trustee Area 1 32,727 -2,621 -7.42% 4,916 15.02% 21,556 65.87% 3,110 9.50% 166 0.51%	3.10% Citizens Trustee Area 2 35,972 624 1.76% 5,858 16.28% 22,080 61.38% 3,838 10.67% 200 0.56%	2.62% s by Voting Age I Trustee Area 3 35,928 580 1.64% 3,512 9.78% 27,472 76.46% 1,715 4.77% 55 0.15%	2.79% Population Estima Trustee Area 4 35,858 510 1.44% 4,454 12.42% 26,758 74.62% 1,638 4.57% 90 0.25%	2.42% ate (2015-2019) Trustee Area 5 35,746 398 1.13% 3,332 9.32% 27,868 77.96% 953 2.67% 142 0.40%	2.80% Trustee Area 6 35,353 5 0.01% 5,130 14.51% 26,737 75.63% 1,051 2.97% 205 0.58%	2.43% Trustee Area 7 35,853 505 1.43% 4,063 11.33% 27,761 77.43% 970 2.71% 193 0.54%				
Population Population Variance Hispanic/Latino White Black/ African American American Indian/ Alaska Native	2.93% Trustee Area 1 32,727 -2,621 -7.42% 4,916 15.02% 21,556 65.87% 3,110 9.50% 166	3.10% Citizens Trustee Area 2 35,972 624 1.76% 5,858 16.28% 22,080 61.38% 3,838 10.67% 200	2.62% s by Voting Age I Trustee Area 3 35,928 580 1.64% 3,512 9.78% 27,472 76.46% 1,715 4.77% 55	2.79% Population Estima Trustee Area 4 35,858 510 1.44% 4,454 12.42% 26,758 74.62% 1,638 4.57% 90	2.42% ate (2015-2019) Trustee Area 5 35,746 398 1.13% 3,332 9.32% 27,868 77.96% 953 2.67% 142	2.80% Trustee Area 6 35,353 5 0.01% 5,130 14.51% 26,737 75.63% 1,051 2.97% 205	2.43% Trustee Area 7 35,853 505 1.43% 4,063 11.33% 27,761 77.43% 970 2.71% 193				
Population Population Variance Hispanic/Latino White Black/ African American American Indian/	2.93% Trustee Area 1 32,727 -2,621 -7.42% 4,916 15.02% 21,556 65.87% 3,110 9.50% 166 0.51% 1,771 5.41%	3.10% Citizens Trustee Area 2 35,972 624 1.76% 5,858 16.28% 22,080 61.38% 22,080 61.38% 3,838 10.67% 200 0.56% 2,678 7.44%	2.62% s by Voting Age I Trustee Area 3 35,928 580 1.64% 3,512 9.78% 27,472 76.46% 1,715 4.77% 55 0.15% 1,785 4.97%	2.79% Population Estima Trustee Area 4 35,858 510 1.44% 4,454 12.42% 26,758 74.62% 1,638 4.57% 90 0.25%	2.42% ate (2015-2019) Trustee Area 5 35,746 398 1.13% 3,332 9.32% 27,868 77.96% 953 2.67% 142 0.40% 2,059 5.76%	2.80% Trustee Area 6 35,353 5 0.01% 5,130 14.51% 26,737 75.63% 1,051 2.97% 205 0.58% 1,137 3.22%	2.43% Trustee Area 7 35,853 505 1.43% 4,063 11.33% 27,761 77.43% 970 2.71% 193 0.54% 1,274 3.55%				
Population Population Variance Hispanic/Latino White Black/ African American American Indian/ Alaska Native	2.93% Trustee Area 1 32,727 -2,621 -7.42% 4,916 15.02% 21,556 65.87% 3,110 9.50% 166 0.51% 1,771	3.10% Citizens Trustee Area 2 35,972 624 1.76% 5,858 16.28% 22,080 61.38% 3,838 10.67% 200 0.56% 2,678	2.62% s by Voting Age I Trustee Area 3 35,928 580 1.64% 3,512 9.78% 27,472 76.46% 1,715 4.77% 55 0.15% 1,785	2.79% Population Estima Trustee Area 4 35,858 510 1.44% 4,454 12.42% 26,758 74.62% 1,638 4.57% 90 0.25% 1,578	2.42% ate (2015-2019) Trustee Area 5 35,746 398 1.13% 3,332 9.32% 27,868 77.96% 953 2.67% 142 0.40% 2,059	2.80% Trustee Area 6 35,353 5 0.01% 5,130 14.51% 26,737 75.63% 1,051 2.97% 205 0.58% 1,137	2.43% Trustee Area 7 35,853 505 1.43% 4,063 11.33% 27,761 77.43% 970 2.71% 193 0.54% 1,274				
Population Population Variance Hispanic/Latino White Black/ African American American Indian/ Alaska Native Asian	2.93% Trustee Area 1 32,727 -2,621 -7.42% 4,916 15.02% 21,556 65.87% 3,110 9.50% 166 0.51% 1,771 5.41%	3.10% Citizens Trustee Area 2 35,972 624 1.76% 5,858 16.28% 22,080 61.38% 22,080 61.38% 3,838 10.67% 200 0.56% 2,678 7.44%	2.62% s by Voting Age I Trustee Area 3 35,928 580 1.64% 3,512 9.78% 27,472 76.46% 1,715 4.77% 55 0.15% 1,785 4.97% 163 0.45%	2.79% Population Estima Trustee Area 4 35,858 510 1.44% 4,454 12.42% 26,758 74.62% 1,638 4.57% 90 0.25% 1,578 4.40%	2.42% ate (2015-2019) Trustee Area 5 35,746 398 1.13% 3,332 9.32% 27,868 77.96% 953 2.67% 142 0.40% 2,059 5.76%	2.80% Trustee Area 6 35,353 5 0.01% 5,130 14.51% 26,737 75.63% 1,051 2.97% 205 0.58% 1,137 3.22%	2.43% Trustee Area 7 35,853 505 1.43% 4,063 11.33% 27,761 77.43% 970 2.71% 193 0.54% 1,274 3.55%				
Population Population Variance Hispanic/Latino White Black/ African American American Indian/ Alaska Native Asian Native Hawaiian/ Other Pacific Islander	2.93% Trustee Area 1 32,727 -2,621 -7.42% 4,916 15.02% 21,556 65.87% 3,110 9.50% 166 0.51% 1,771 5.41% 65	3.10% Citizens Trustee Area 2 35,972 624 1.76% 5,858 16.28% 22,080 61.38% 3,838 10.67% 200 0.56% 2,678 7.44% 90	2.62% s by Voting Age I Trustee Area 3 35,928 580 1.64% 3,512 9.78% 27,472 76.46% 1,715 4.77% 55 0.15% 1,785 4.97% 163	2.79% Population Estima Trustee Area 4 35,858 510 1.44% 4,454 12.42% 26,758 74.62% 1,638 4.57% 90 0.25% 1,578 4.40% 44	2.42% ate (2015-2019) Trustee Area 5 35,746 398 1.13% 3,332 9.32% 27,868 77.96% 953 2.67% 142 0.40% 2,059 5.76% 35	2.80% Trustee Area 6 35,353 5 0.01% 5,130 14.51% 26,737 75.63% 1,051 2.97% 205 0.58% 1,137 3.22% 39	2.43% Trustee Area 7 35,853 505 1.43% 4,063 11.33% 27,761 77.43% 970 2.71% 193 0.54% 1,274 3.55% 50				
Population Population Variance Mispanic/Latino White Black/ African American American Indian/ Alaska Native Asian Native Hawaiian/	2.93% Trustee Area 1 32,727 -2,621 -7.42% 4,916 15.02% 21,556 65.87% 3,110 9.50% 166 0.51% 1,771 5.41% 65 0.20%	3.10% Citizens Trustee Area 2 35,972 624 1.76% 5,858 16.28% 22,080 61.38% 3,838 10.67% 200 0.56% 2,678 7.44% 90 0.25%	2.62% s by Voting Age I Trustee Area 3 35,928 580 1.64% 3,512 9.78% 27,472 76.46% 1,715 4.77% 55 0.15% 1,785 4.97% 163 0.45%	2.79% Population Estima Trustee Area 4 35,858 510 1.44% 4,454 12.42% 26,758 74.62% 1,638 4.57% 90 0.25% 1,578 4.40% 44 0.12% 0 0 0.00%	2.42% ate (2015-2019) Trustee Area 5 35,746 398 1.13% 3,332 9.32% 27,868 77.96% 953 2.67% 142 0.40% 2,059 5.76% 35 0.10%	2.80% Trustee Area 6 35,353 5 0.01% 5,130 14.51% 26,737 75.63% 1,051 2.97% 205 0.58% 1,137 3.22% 39 0.11%	2.43% Trustee Area 7 35,853 505 1.43% 4,063 11.33% 27,761 77.43% 970 2.71% 193 0.54% 1,274 3.55% 50 0.14%				
Population Population Variance Hispanic/Latino White Black/ African American American Indian/ Alaska Native Asian Native Hawaiian/ Other Pacific Islander	2.93% Trustee Area 1 32,727 -2,621 -7.42% 4,916 15.02% 21,556 65.87% 3,110 9.50% 166 0.51% 1,771 5.41% 65 0.20% 0	3.10% Citizens Trustee Area 2 35,972 624 1.76% 5,858 16.28% 22,080 61.38% 3,838 10.67% 200 0.56% 2,678 7.44% 90 0.25% 0	2.62% s by Voting Age I Trustee Area 3 35,928 580 1.64% 3,512 9.78% 27,472 76.46% 1,715 4.77% 55 0.15% 1,785 4.97% 163 0.45% 0	2.79% Population Estimation Trustee Area 4 35,858 510 1.44% 4,454 12.42% 26,758 74.62% 1,638 4.57% 90 0.25% 1,578 4.40% 44 0.12% 0	2.42% ate (2015-2019) Trustee Area 5 35,746 398 1.13% 3,332 9.32% 27,868 77.96% 953 2.67% 142 0.40% 2,059 5.76% 35 0.10% 0	2.80% Trustee Area 6 35,353 5 0.01% 5,130 14.51% 26,737 75.63% 1,051 2.97% 205 0.58% 1,137 3.22% 39 0.11% 1	2.43% Trustee Area 7 35,853 505 1.43% 4,063 11.33% 27,761 77.43% 970 2.71% 193 0.54% 1,274 3.55% 50 0.14% 2				

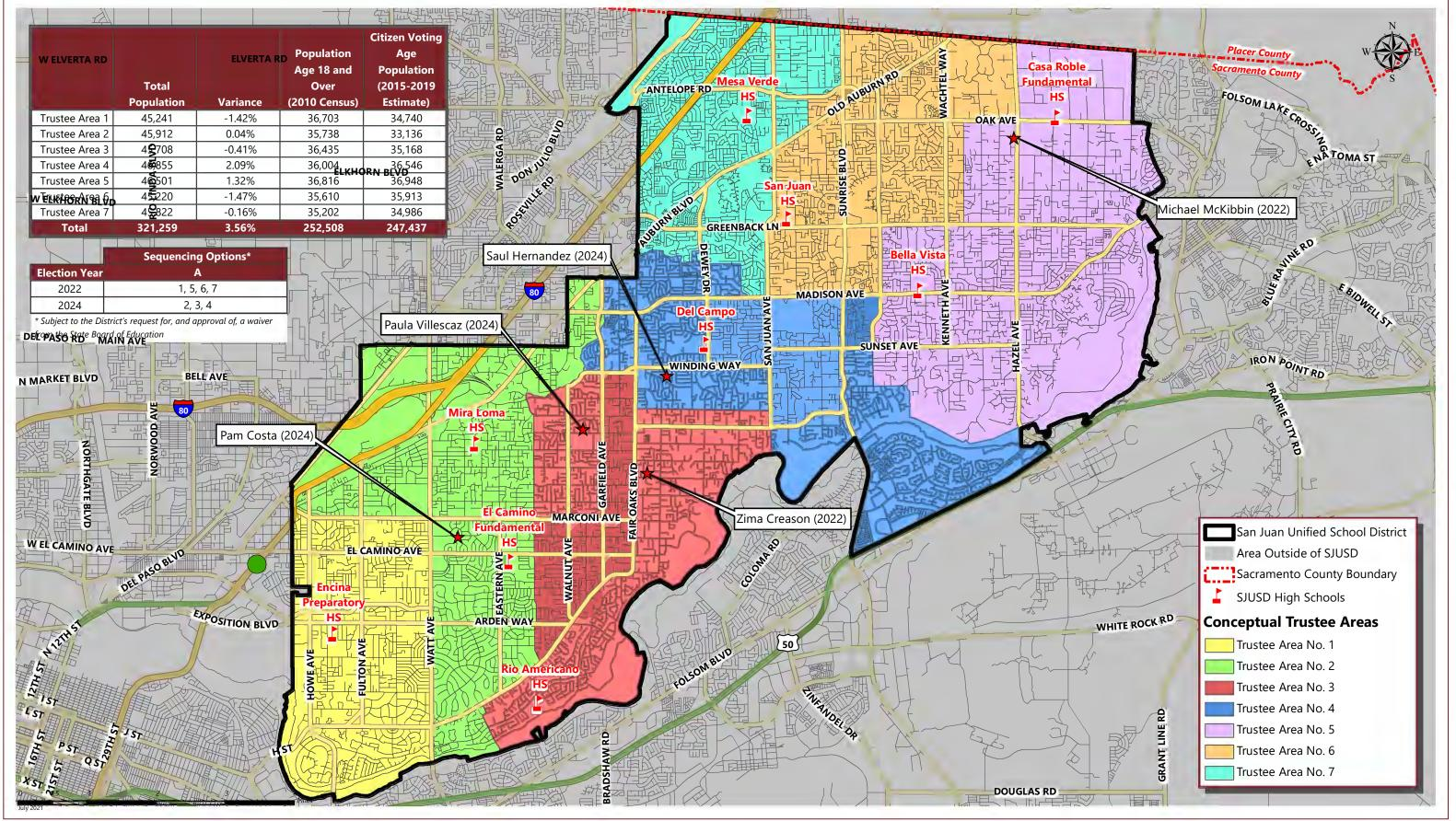




-			Total Popul	ation (2010 Cens	us)			
	Trustee Area 1	Trustee Area 2	Trustee Area 3	Trustee Area 4	Trustee Area 5	Trustee Area 6	Trustee Area 7	Variance
Population	45,241	45,662	46,441	45,942	46,900	45,666	45,407	_
Deputation Variance	-653	-232	547	48	1,006	-228	-487	
Population Variance	-1.42%	-0.51%	1.19%	0.10%	2.19%	-0.50%	-1.06%	3.61%
Hispanic/Latino	10,107	7,292	4,873	5,670	6,421	4,585	6,984	
Hispanic/Latino	22.34%	15.97%	10.49%	12.34%	13.69%	10.04%	15.38%	
White	24,588	30,521	35,329	34,839	35,925	35,585	33,499	
white	54.35%	66.84%	76.07%	75.83%	76.60%	77.92%	73.77%	
Black/	4,723	3,278	1,869	1,562	1,047	849	1,279	
African American	10.44%	7.18%	4.02%	3.40%	2.23%	1.86%	2.82%	
American Indian/	264	337	260	299	294	240	269	
Alaska Native	0.58%	0.74%	0.56%	0.65%	0.63%	0.53%	0.59%	
Acion	3,168	2,050	2,301	1,529	1,458	2,734	1,469	
Asian	7.00%	4.49%	4.95%	3.33%	3.11%	5.99%	3.24%	
Native Hawaiian/	275	265	127	160	159	89	181	
Other Pacific Islander	0.61%	0.58%	0.27%	0.35%	0.34%	0.19%	0.40%	
Other	108	104	91	104	68	80	52	
Other	0.24%	0.23%	0.20%	0.23%	0.14%	0.18%	0.11%	
Two or More Deces	2,008	1,815	1,591	1,779	1,528	1,504	1,674	
Two or More Races	4.44%	3.97%	3.43%	3.87%	3.26%	3.29%	3.69%	

			Total Population	(2020 Geolytics E	stimate)		_	
	Trustee Area 1	Trustee Area 2	Trustee Area 3	Trustee Area 4	Trustee Area 5	Trustee Area 6	Trustee Area 7	Variance
Population	49,296	47,214	46,230	46,829	49,618	45,716	46,923	-
Population Variance	1,892	-190	-1,174	-575	2,214	-1,688	-481	
Population variance	3.99%	-0.40%	-2.48%	-1.21%	4.67%	-3.56%	-1.01%	8.23%

	Population 18 and Over (2010 Census)									
	Trustee Area 1	Trustee Area 2	Trustee Area 3	Trustee Area 4	Trustee Area 5	Trustee Area 6	Trustee Area 7			
Population	36,703	35,610	36,764	36,050	36,045	36,471	34,865			
Population Variance	630	-463	691	-23	-28	398	-1,208			
	1.75%	-1.28%	1.92%	-0.06%	-0.08%	1.10%	-3.35%			
Hispanis/Lating	6,878	4,681	3,157	3,638	4,112	3,043	4,444			
Hispanic/Latino	18.74%	13.15%	8.59%	10.09%	11.41%	8.34%	12.75%			
White	21,731	25,311	29,129	28,585	28,651	29,386	26,889			
white	59.21%	71.08%	79.23%	79.29%	79.49%	80.57%	77.12%			
Black/	3,558	2,371	1,381	1,135	741	676	973			
African American	9.69%	6.66%	3.76%	3.15%	2.06%	1.85%	2.79%			
American Indian/	214	278	196	233	237	194	215			
Alaska Native	0.58%	0.78%	0.53%	0.65%	0.66%	0.53%	0.62%			
Acian	2,772	1,654	1,852	1,289	1,254	2,162	1,198			
Asian	7.55%	4.64%	5.04%	3.58%	3.48%	5.93%	3.44%			
Native Hawaiian/	214	197	98	125	120	73	150			
Other Pacific Islander	0.58%	0.55%	0.27%	0.35%	0.33%	0.20%	0.43%			
Other	81	73	73	75	40	55	31			
Other	0.22%	0.20%	0.20%	0.21%	0.11%	0.15%	0.09%			
				070	890	882	965			
	1,255	1,045	878	970	690	002	905			
Two or More Races	1,255 3.42%	2.93%	2.39%	2.69%	2.47%	2.42%	2.77%			
Two or More Races	3.42%	2.93% Citizens	2.39% s by Voting Age I	2.69% Population Estima	2.47% ate (2015-2019)	2.42%	2.77%			
Two or More Races		2.93% Citizens	2.39% s by Voting Age I	2.69%	2.47% ate (2015-2019)					
Population	3.42% Trustee Area 1	2.93% Citizen: Trustee Area 2	2.39% s by Voting Age I Trustee Area 3	2.69% Population Estima Trustee Area 4	2.47% ate (2015-2019) Trustee Area 5	2.42% Trustee Area 6	2.77% Trustee Area 7			
Population	3.42% Trustee Area 1 34,740	2.93% Citizens Trustee Area 2 32,614	2.39% s by Voting Age I Trustee Area 3 35,977	2.69% Population Estima Trustee Area 4 36,551	2.47% ate (2015-2019) Trustee Area 5 36,547	2.42% Trustee Area 6 35,746	2.77% Trustee Area 7 35,262			
Population Population Variance	3.42% Trustee Area 1 34,740 -608	2.93% Citizen: Trustee Area 2 32,614 -2,734	2.39% s by Voting Age I Trustee Area 3 35,977 629	2.69% Population Estima Trustee Area 4 36,551 1,203	2.47% ate (2015-2019) Trustee Area 5 36,547 1,199	2.42% Trustee Area 6 35,746 398	2.77% Trustee Area 7 35,262 -86			
Population	3.42% Trustee Area 1 34,740 -608 -1.72%	2.93% Citizens Trustee Area 2 32,614 -2,734 -7.73%	2.39% s by Voting Age I Trustee Area 3 35,977 629 1.78%	2.69% Population Estima Trustee Area 4 36,551 1,203 3.40%	2.47% ate (2015-2019) Trustee Area 5 36,547 1,199 3.39%	2.42% Trustee Area 6 35,746 398 1.13%	2.77% Trustee Area 7 35,262 -86 -0.24%			
Population Population Variance Hispanic/Latino	3.42% Trustee Area 1 34,740 -608 -1.72% 6,416	2.93% Citizens Trustee Area 2 32,614 -2,734 -7.73% 4,471	2.39% s by Voting Age I Trustee Area 3 35,977 629 1.78% 3,536	2.69% Population Estima Trustee Area 4 36,551 1,203 3.40% 4,242	2.47% ate (2015-2019) Trustee Area 5 36,547 1,199 3.39% 4,513	2.42% Trustee Area 6 35,746 398 1.13% 3,332	2.77% Trustee Area 7 35,262 -86 -0.24% 4,755			
Population Population Variance	3.42% Trustee Area 1 34,740 -608 -1.72% 6,416 18.47%	2.93% Citizens Trustee Area 2 32,614 -2,734 -7.73% 4,471 13.71%	2.39% s by Voting Age I Trustee Area 3 35,977 629 1.78% 3,536 9.83%	2.69% Population Estima Trustee Area 4 36,551 1,203 3.40% 4,242 11.61%	2.47% ate (2015-2019) Trustee Area 5 36,547 1,199 3.39% 4,513 12.35%	2.42% Trustee Area 6 35,746 398 1.13% 3,332 9.32%	2.77% Trustee Area 7 35,262 -86 -0.24% 4,755 13.48%			
Population Population Variance Hispanic/Latino	3.42% Trustee Area 1 34,740 -608 -1.72% 6,416 18.47% 19,695	2.93% Citizens Trustee Area 2 32,614 -2,734 -7.73% 4,471 13.71% 22,205	2.39% s by Voting Age I Trustee Area 3 35,977 629 1.78% 3,536 9.83% 27,252	2.69% Population Estima Trustee Area 4 36,551 1,203 3.40% 4,242 11.61% 28,328	2.47% ate (2015-2019) Trustee Area 5 36,547 1,199 3.39% 4,513 12.35% 27,656	2.42% Trustee Area 6 35,746 398 1.13% 3,332 9.32% 27,868	2.77% Trustee Area 7 35,262 -86 -0.24% 4,755 13.48% 27,228			
Population Population Variance Hispanic/Latino White	3.42% Trustee Area 1 34,740 -608 -1.72% 6,416 18.47% 19,695 56.69%	2.93% Citizens Trustee Area 2 32,614 -2,734 -7.73% 4,471 13.71% 22,205 68.08%	2.39% s by Voting Age I Trustee Area 3 35,977 629 1.78% 3,536 9.83% 27,252 75.75%	2.69% Population Estima Trustee Area 4 36,551 1,203 3.40% 4,242 11.61% 28,328 77.50%	2.47% ate (2015-2019) Trustee Area 5 36,547 1,199 3.39% 4,513 12.35% 27,656 75.67%	2.42% Trustee Area 6 35,746 398 1.13% 3,332 9.32% 27,868 77.96%	2.77% Trustee Area 7 35,262 -86 -0.24% 4,755 13.48% 27,228 77.22%			
Population Population Variance Hispanic/Latino White Black/	3.42% Trustee Area 1 34,740 -608 -1.72% 6,416 18.47% 19,695 56.69% 4,418	2.93% Citizens Trustee Area 2 32,614 -2,734 -7.73% 4,471 13.71% 22,205 68.08% 2,708	2.39% s by Voting Age I Trustee Area 3 35,977 629 1.78% 3,536 9.83% 27,252 75.75% 1,910	2.69% Population Estima Trustee Area 4 36,551 1,203 3.40% 4,242 11.61% 28,328 77.50% 1,183	2.47% ate (2015-2019) Trustee Area 5 36,547 1,199 3.39% 4,513 12.35% 27,656 75.67% 1,278	2.42% Trustee Area 6 35,746 398 1.13% 3,332 9.32% 27,868 77.96% 953	2.77% Trustee Area 7 35,262 -86 -0.24% 4,755 13.48% 27,228 77.22% 825			
Population Population Variance Hispanic/Latino White Black/ African American	3.42% Trustee Area 1 34,740 -608 -1.72% 6,416 18.47% 19,695 56.69% 4,418 12.72%	2.93% Citizens Trustee Area 2 32,614 -2,734 -7.73% 4,471 13.71% 22,205 68.08% 2,708 8.30%	2.39% s by Voting Age I Trustee Area 3 35,977 629 1.78% 3,536 9.83% 27,252 75.75% 1,910 5.31%	2.69% Population Estima Trustee Area 4 36,551 1,203 3.40% 4,242 11.61% 28,328 77.50% 1,183 3.24%	2.47% ate (2015-2019) Trustee Area 5 36,547 1,199 3.39% 4,513 12.35% 27,656 75.67% 1,278 3.50%	2.42% Trustee Area 6 35,746 398 1.13% 3,332 9.32% 27,868 77.96% 953 2.67%	2.77% Trustee Area 7 35,262 -86 -0.24% 4,755 13.48% 27,228 77.22% 825 2.34%			
Population Population Variance Hispanic/Latino White Black/ African American American Indian/ Alaska Native	3.42% Trustee Area 1 34,740 -608 -1.72% 6,416 18.47% 19,695 56.69% 4,418 12.72% 117	2.93% Citizens Trustee Area 2 32,614 -2,734 -7.73% 4,471 13.71% 22,205 68.08% 2,708 8.30% 258	2.39% s by Voting Age I Trustee Area 3 35,977 629 1.78% 3,536 9.83% 27,252 75.75% 1,910 5.31% 93	2.69% Population Estima Trustee Area 4 36,551 1,203 3.40% 4,242 11.61% 28,328 77.50% 1,183 3.24% 43	2.47% ate (2015-2019) Trustee Area 5 36,547 1,199 3.39% 4,513 12.35% 27,656 75.67% 1,278 3.50% 253	2.42% Trustee Area 6 35,746 398 1.13% 3,332 9.32% 27,868 77.96% 953 2.67% 142	2.77% Trustee Area 7 35,262 -86 -0.24% 4,755 13.48% 27,228 77.22% 825 2.34% 145			
Population Population Variance Hispanic/Latino White Black/ African American American Indian/	3.42% Trustee Area 1 34,740 -608 -1.72% 6,416 18.47% 19,695 56.69% 4,418 12.72% 117 0.34%	2.93% Citizens Trustee Area 2 32,614 -2,734 -7.73% 4,471 13.71% 22,205 68.08% 2,708 8.30% 258 0.79%	2.39% s by Voting Age I Trustee Area 3 35,977 629 1.78% 3,536 9.83% 27,252 75.75% 1,910 5.31% 93 0.26%	2.69% Population Estima Trustee Area 4 36,551 1,203 3.40% 4,242 11.61% 28,328 77.50% 1,183 3.24% 43 0.12%	2.47% ate (2015-2019) Trustee Area 5 36,547 1,199 3.39% 4,513 12.35% 27,656 75.67% 1,278 3.50% 253 0.69%	2.42% Trustee Area 6 35,746 398 1.13% 3,332 9.32% 27,868 77.96% 953 2.67% 142 0.40%	2.77% Trustee Area 7 35,262 -86 -0.24% 4,755 13.48% 27,228 77.22% 825 2.34% 145 0.41%			
Population Population Variance Hispanic/Latino White Black/ African American American Indian/ Alaska Native	3.42% Trustee Area 1 34,740 -608 -1.72% 6,416 18.47% 19,695 56.69% 4,418 12.72% 117 0.34% 2,768	2.93% Citizens Trustee Area 2 32,614 -2,734 -7.73% 4,471 13.71% 22,205 68.08% 2,708 8.30% 258 0.79% 1,718	2.39% s by Voting Age I Trustee Area 3 35,977 629 1.78% 3,536 9.83% 27,252 75.75% 1,910 5.31% 93 0.26% 1,850	2.69% Population Estima Trustee Area 4 36,551 1,203 3.40% 4,242 11.61% 28,328 77.50% 1,183 3.24% 43 0.12% 1,472	2.47% ate (2015-2019) Trustee Area 5 36,547 1,199 3.39% 4,513 12.35% 27,656 75.67% 1,278 3.50% 253 0.69% 1,189	2.42% Trustee Area 6 35,746 398 1.13% 3,332 9.32% 27,868 77.96% 953 2.67% 142 0.40% 2,059	2.77% Trustee Area 7 35,262 -86 -0.24% 4,755 13.48% 27,228 77.22% 825 2.34% 145 0.41% 1,226			
Population Population Variance Hispanic/Latino White Black/ African American American Indian/ Alaska Native Asian	3.42% Trustee Area 1 34,740 -608 -1.72% 6,416 18.47% 19,695 56.69% 4,418 12.72% 117 0.34% 2,768 7.97%	2.93% Citizens Trustee Area 2 32,614 -2,734 -7.73% 4,471 13.71% 22,205 68.08% 2,708 8.30% 258 0.79% 1,718 5.27%	2.39% s by Voting Age I Trustee Area 3 35,977 629 1.78% 3,536 9.83% 27,252 75.75% 1,910 5.31% 93 0.26% 1,850 5.14%	2.69% Population Estima Trustee Area 4 36,551 1,203 3.40% 4,242 11.61% 28,328 77.50% 1,183 3.24% 43 0.12% 1,472 4.03%	2.47% ate (2015-2019) Trustee Area 5 36,547 1,199 3.39% 4,513 12.35% 27,656 75.67% 1,278 3.50% 253 0.69% 1,189 3.25%	2.42% Trustee Area 6 35,746 398 1.13% 3,332 9.32% 27,868 77.96% 953 2.67% 142 0.40% 2,059 5.76%	2.77% Trustee Area 7 35,262 -86 -0.24% 4,755 13.48% 27,228 77.22% 825 2.34% 145 0.41% 1,226 3.48%			
Population Population Variance Hispanic/Latino White Black/ African American American Indian/ Alaska Native Asian Native Hawaiian/ Other Pacific Islander	3.42% Trustee Area 1 34,740 -608 -1.72% 6,416 18.47% 19,695 56.69% 4,418 12.72% 117 0.34% 2,768 7.97% 50	2.93% Citizens Trustee Area 2 32,614 -2,734 -7.73% 4,471 13.71% 22,205 68.08% 2,708 8.30% 258 0.79% 1,718 5.27% 85	2.39% s by Voting Age I Trustee Area 3 35,977 629 1.78% 3,536 9.83% 27,252 75.75% 1,910 5.31% 93 0.26% 1,850 5.14% 183	2.69% Population Estima Trustee Area 4 36,551 1,203 3.40% 4,242 11.61% 28,328 77.50% 1,183 3.24% 43 0.12% 1,472 4.03% 35	2.47% ate (2015-2019) Trustee Area 5 36,547 1,199 3.39% 4,513 12.35% 27,656 75.67% 1,278 3.50% 253 0.69% 1,189 3.25% 25	2.42% Trustee Area 6 35,746 398 1.13% 3,332 9.32% 27,868 77.96% 953 2.67% 142 0.40% 2,059 5.76% 35	2.77% Trustee Area 7 35,262 -86 -0.24% 4,755 13.48% 27,228 77.22% 825 2.34% 145 0.41% 1,226 3.48% 73			
Population Population Variance Hispanic/Latino White Black/ African American American Indian/ Alaska Native Asian Native Hawaiian/	3.42% Trustee Area 1 34,740 -608 -1.72% 6,416 18.47% 19,695 56.69% 4,418 12.72% 117 0.34% 2,768 7.97% 50 0.14%	2.93% Citizens Trustee Area 2 32,614 -2,734 -7.73% 4,471 13.71% 22,205 68.08% 2,708 8.30% 258 0.79% 1,718 5.27% 85 0.26%	2.39% s by Voting Age I Trustee Area 3 35,977 629 1.78% 3,536 9.83% 27,252 75.75% 1,910 5.31% 93 0.26% 1,850 5.14% 183 0.51%	2.69% Population Estima Trustee Area 4 36,551 1,203 3.40% 4,242 11.61% 28,328 77.50% 1,183 3.24% 43 0.12% 1,472 4.03% 35 0.10%	2.47% ate (2015-2019) Trustee Area 5 36,547 1,199 3.39% 4,513 12.35% 27,656 75.67% 1,278 3.50% 253 0.69% 1,189 3.25% 25 0.07%	2.42% Trustee Area 6 35,746 398 1.13% 3,332 9.32% 27,868 77.96% 953 2.67% 142 0.40% 2,059 5.76% 35	2.77% Trustee Area 7 35,262 -86 -0.24% 4,755 13.48% 27,228 77.22% 825 2.34% 145 0.41% 1,226 3.48% 73 0.21%			
Population Population Variance Hispanic/Latino White Black/ African American American Indian/ Alaska Native Asian Native Hawaiian/ Other Pacific Islander	3.42% Trustee Area 1 34,740 -608 -1.72% 6,416 18.47% 19,695 56.69% 4,418 12.72% 117 0.34% 2,768 7.97% 50 0.14% 0	2.93% Citizens Trustee Area 2 32,614 -2,734 -7.73% 4,471 13.71% 22,205 68.08% 2,708 8.30% 258 0.79% 1,718 5.27% 85 0.26% 0	2.39% s by Voting Age I Trustee Area 3 35,977 629 1.78% 3,536 9.83% 27,252 75.75% 1,910 5.31% 93 0.26% 1,850 5.14% 183 0.51% 0	2.69% Population Estima Trustee Area 4 36,551 1,203 3.40% 4,242 11.61% 28,328 77.50% 1,183 3.24% 43 0.12% 1,472 4.03% 35 0.10% 0	2.47% ate (2015-2019) Trustee Area 5 36,547 1,199 3.39% 4,513 12.35% 27,656 75.67% 1,278 3.50% 253 0.69% 1,189 3.25% 25 0.07% 0	2.42% Trustee Area 6 35,746 398 1.13% 3,332 9.32% 27,868 77.96% 953 2.67% 142 0.40% 2,059 5.76% 35 0.10% 1	2.77% Trustee Area 7 35,262 -86 -0.24% 4,755 13.48% 27,228 77.22% 825 2.34% 145 0.41% 1,226 3.48% 73 0.21% 2			



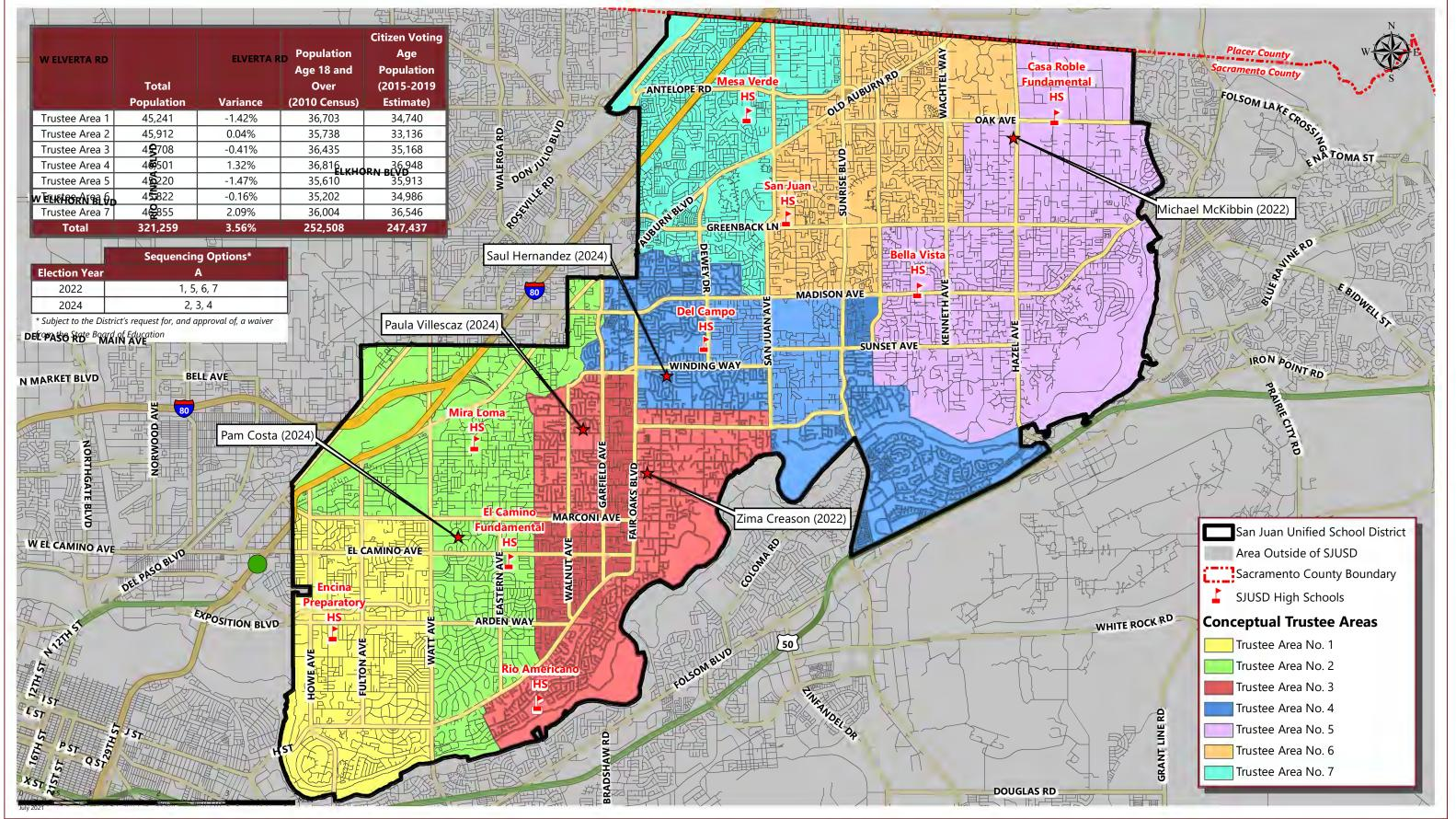


			Total Popul	ation (2010 Cens	us)			
	Trustee Area 1	Trustee Area 2	Trustee Area 3	Trustee Area 4	Trustee Area 5	Trustee Area 6	Trustee Area 7	Variance
Population	45,241	45,912	45,708	46,855	46,501	45,220	45,822	_
Dopulation Variance	-653	18	-186	961	607	-674	-72	
Population Variance	-1.42%	0.04%	-0.41%	2.09%	1.32%	-1.47%	-0.16%	3.56%
Llispanis / atina	10,107	6,884	4,974	7,476	4,870	4,452	7,169	
Hispanic/Latino	22.34%	14.99%	10.88%	15.96%	10.47%	9.85%	15.65%	
	24,588	31,860	34,091	34,078	35,024	36,720	33,925	
White	54.35%	69.39%	74.58%	72.73%	75.32%	81.20%	74.04%	
Black/	4,723	2,848	2,190	1,448	1,539	658	1,201	
African American	10.44%	6.20%	4.79%	3.09%	3.31%	1.46%	2.62%	
American Indian/	264	322	255	291	294	260	277	
Alaska Native	0.58%	0.70%	0.56%	0.62%	0.63%	0.57%	0.60%	
Asian	3,168	2,021	2,218	1,525	2,787	1,534	1,456	
Asian	7.00%	4.40%	4.85%	3.25%	5.99%	3.39%	3.18%	
Native Hawaiian/	275	235	153	195	152	84	162	
Other Pacific Islander	0.61%	0.51%	0.33%	0.42%	0.33%	0.19%	0.35%	
Other	108	102	76	54	103	84	80	
Other	0.24%	0.22%	0.17%	0.12%	0.22%	0.19%	0.17%	
True on Mana Darra	2,008	1,640	1,751	1,788	1,732	1,428	1,552	
Two or More Races	4.44%	3.57%	3.83%	3.82%	3.72%	3.16%	3.39%	

			Total Population	(2020 Geolytics E	stimate)		_	
	Trustee Area 1	Trustee Area 2	Trustee Area 3	Trustee Area 4	Trustee Area 5	Trustee Area 6	Trustee Area 7	Variance
Population	49,296	46,745	46,202	48,734	46,078	45,718	49,053	-
Population Variance	1,892	-659	-1,202	1,330	-1,326	-1,686	1,649	
	3.99%	-1.39%	-2.54%	2.81%	-2.80%	-3.56%	3.48%	7.55%

	Population 18 and Over (2010 Census)						
	Trustee Area 1	Trustee Area 2	Trustee Area 3	Trustee Area 4	Trustee Area 5	Trustee Area 6	Trustee Area 7
Population	36,703	35,738	36,435	36,004	36,816	35,610	35,202
opulation Variance	630	-335	362	-69	743	-463	-871
Population variance	1.75%	-0.93%	1.00%	-0.19%	2.06%	-1.28%	-2.41%
Hispanis/Lating	6,878	4,453	3,192	4,739	3,176	2,930	4,585
Hispanic/Latino	18.74%	12.46%	8.76%	13.16%	8.63%	8.23%	13.02%
White	21,731	26,140	28,496	27,437	28,970	29,741	27,167
white	59.21%	73.14%	78.21%	76.21%	78.69%	83.52%	77.17%
Black/	3,558	2,069	1,602	1,098	1,112	489	907
African American	9.69%	5.79%	4.40%	3.05%	3.02%	1.37%	2.58%
American Indian/	214	258	202	232	231	207	223
Alaska Native	0.58%	0.72%	0.55%	0.64%	0.63%	0.58%	0.63%
Acian	2,772	1,634	1,781	1,253	2,207	1,288	1,246
Asian	7.55%	4.57%	4.89%	3.48%	5.99%	3.62%	3.54%
Native Hawaiian/	214	179	112	160	120	70	122
Other Pacific Islander	0.58%	0.50%	0.31%	0.44%	0.33%	0.20%	0.35%
Other	81	73	63	34	70	56	51
Other	0.22%	0.20%	0.17%	0.09%	0.19%	0.16%	0.14%
	1,255	932	987	1,051	930	829	901
T NA D	1,255	J 332					
Two or More Races	3.42%	2.61%	2.71% s by Voting Age (2.92% Population Estima	2.53% ate (2015-2019)	2.33%	2.56%
Two or More Races	3.42%	2.61% Citizen	s by Voting Age	Population Estima	ate (2015-2019)		
	3.42% Trustee Area 1	2.61% Citizen Trustee Area 2	s by Voting Age Trustee Area 3	Population Estima Trustee Area 4	ate (2015-2019) Trustee Area 5	Trustee Area 6	Trustee Area 7
Population	3.42% Trustee Area 1 34,740	2.61% Citizen Trustee Area 2 33,136	s by Voting Age I Trustee Area 3 35,168	Population Estima Trustee Area 4 36,546	ate (2015-2019) Trustee Area 5 36,948	Trustee Area 6 35,913	Trustee Area 7 34,986
	3.42% Trustee Area 1 34,740 -608	2.61% Citizen: Trustee Area 2 33,136 -2,212	s by Voting Age I Trustee Area 3 35,168 -180	Population Estima Trustee Area 4 36,546 1,198	ate (2015-2019) Trustee Area 5 36,948 1,600	Trustee Area 6 35,913 565	Trustee Area 7 34,986 -362
Population Population Variance	3.42% Trustee Area 1 34,740 -608 -1.72%	2.61% Citizen Trustee Area 2 33,136 -2,212 -6.26%	s by Voting Age I Trustee Area 3 35,168 -180 -0.51%	Population Estima Trustee Area 4 36,546 1,198 3.39%	ate (2015-2019) Trustee Area 5 36,948 1,600 4.53%	Trustee Area 6 35,913 565 1.60%	Trustee Area 7 34,986 -362 -1.02%
Population	3.42% Trustee Area 1 34,740 -608	2.61% Citizen: Trustee Area 2 33,136 -2,212	s by Voting Age I Trustee Area 3 35,168 -180	Population Estima Trustee Area 4 36,546 1,198	ate (2015-2019) Trustee Area 5 36,948 1,600	Trustee Area 6 35,913 565	Trustee Area 7 34,986 -362
Population Population Variance Hispanic/Latino	3.42% Trustee Area 1 34,740 -608 -1.72% 6,416	2.61% Citizen: Trustee Area 2 33,136 -2,212 -6.26% 4,684	s by Voting Age I Trustee Area 3 35,168 -180 -0.51% 2,964	Population Estima Trustee Area 4 36,546 1,198 3.39% 5,244	ate (2015-2019) Trustee Area 5 36,948 1,600 4.53% 4,022	Trustee Area 6 35,913 565 1.60% 3,708	Trustee Area 7 34,986 -362 -1.02% 4,227
Population Population Variance	3.42% Trustee Area 1 34,740 -608 -1.72% 6,416 18.47%	2.61% Citizen: Trustee Area 2 33,136 -2,212 -6.26% 4,684 14.14%	s by Voting Age I Trustee Area 3 35,168 -180 -0.51% 2,964 8.43%	Population Estima Trustee Area 4 36,546 1,198 3.39% 5,244 14.35%	ate (2015-2019) Trustee Area 5 36,948 1,600 4.53% 4,022 10.89%	Trustee Area 6 35,913 565 1.60% 3,708 10.32%	Trustee Area 7 34,986 -362 -1.02% 4,227 12.08%
Population Population Variance Hispanic/Latino	3.42% Trustee Area 1 34,740 -608 -1.72% 6,416 18.47% 19,695	2.61% Citizen: Trustee Area 2 33,136 -2,212 -6.26% 4,684 14.14% 23,248	s by Voting Age I Trustee Area 3 35,168 -180 -0.51% 2,964 8.43% 26,639	Population Estima Trustee Area 4 36,546 1,198 3.39% 5,244 14.35% 27,719	ate (2015-2019) Trustee Area 5 36,948 1,600 4.53% 4,022 10.89% 27,967	Trustee Area 6 35,913 565 1.60% 3,708 10.32% 28,677	Trustee Area 7 34,986 -362 -1.02% 4,227 12.08% 26,287
Population Population Variance Hispanic/Latino White	3.42% Trustee Area 1 34,740 -608 -1.72% 6,416 18.47% 19,695 56.69%	2.61% Citizen: Trustee Area 2 33,136 -2,212 -6.26% 4,684 14.14% 23,248 70.16%	s by Voting Age I Trustee Area 3 35,168 -180 -0.51% 2,964 8.43% 26,639 75.75%	Population Estima Trustee Area 4 36,546 1,198 3.39% 5,244 14.35% 27,719 75.85%	ate (2015-2019) Trustee Area 5 36,948 1,600 4.53% 4,022 10.89% 27,967 75.69%	Trustee Area 6 35,913 565 1.60% 3,708 10.32% 28,677 79.85%	Trustee Area 7 34,986 -362 -1.02% 4,227 12.08% 26,287 75.14%
Population Population Variance Hispanic/Latino White Black/	3.42% Trustee Area 1 34,740 -608 -1.72% 6,416 18.47% 19,695 56.69% 4,418	2.61% Citizen: Trustee Area 2 33,136 -2,212 -6.26% 4,684 14.14% 23,248 70.16% 2,373	s by Voting Age I Trustee Area 3 35,168 -180 -0.51% 2,964 8.43% 26,639 75.75% 2,192	Population Estima Trustee Area 4 36,546 1,198 3.39% 5,244 14.35% 27,719 75.85% 1,080	ate (2015-2019) Trustee Area 5 36,948 1,600 4.53% 4,022 10.89% 27,967 75.69% 920	Trustee Area 6 35,913 565 1.60% 3,708 10.32% 28,677 79.85% 655	Trustee Area 7 34,986 -362 -1.02% 4,227 12.08% 26,287 75.14% 1,637
Population Population Variance Hispanic/Latino White Black/ African American	3.42% Trustee Area 1 34,740 -608 -1.72% 6,416 18.47% 19,695 56.69% 4,418 12.72%	2.61% Citizen: Trustee Area 2 33,136 -2,212 -6.26% 4,684 14.14% 23,248 70.16% 2,373 7.16%	s by Voting Age I Trustee Area 3 35,168 -180 -0.51% 2,964 8.43% 26,639 75.75% 2,192 6.23%	Population Estima Trustee Area 4 36,546 1,198 3.39% 5,244 14.35% 27,719 75.85% 1,080 2.96%	ate (2015-2019) Trustee Area 5 36,948 1,600 4.53% 4,022 10.89% 27,967 75.69% 920 2.49%	Trustee Area 6 35,913 565 1.60% 3,708 10.32% 28,677 79.85% 655 1.82%	Trustee Area 7 34,986 -362 -1.02% 4,227 12.08% 26,287 75.14% 1,637 4.68%
Population Population Variance Hispanic/Latino White Black/ African American American Indian/ Alaska Native	3.42% Trustee Area 1 34,740 -608 -1.72% 6,416 18.47% 19,695 56.69% 4,418 12.72% 117	2.61% Citizen: Trustee Area 2 33,136 -2,212 -6.26% 4,684 14.14% 23,248 70.16% 2,373 7.16% 261	s by Voting Age I Trustee Area 3 35,168 -180 -0.51% 2,964 8.43% 26,639 75.75% 2,192 6.23% 68	Population Estima Trustee Area 4 36,546 1,198 3.39% 5,244 14.35% 27,719 75.85% 1,080 2.96% 125	ate (2015-2019) Trustee Area 5 36,948 1,600 4.53% 4,022 10.89% 27,967 75.69% 920 2.49% 74	Trustee Area 6 35,913 565 1.60% 3,708 10.32% 28,677 79.85% 655 1.82% 197	Trustee Area 7 34,986 -362 -1.02% 4,227 12.08% 26,287 75.14% 1,637 4.68% 209
Population Population Variance Hispanic/Latino White Black/ African American American Indian/	3.42% Trustee Area 1 34,740 -608 -1.72% 6,416 18.47% 19,695 56.69% 4,418 12.72% 117 0.34%	2.61% Citizen: Trustee Area 2 33,136 -2,212 -6.26% 4,684 14.14% 23,248 70.16% 2,373 7.16% 261 0.79%	s by Voting Age I Trustee Area 3 35,168 -180 -0.51% 2,964 8.43% 26,639 75.75% 2,192 6.23% 68 0.19%	Population Estima Trustee Area 4 36,546 1,198 3.39% 5,244 14.35% 27,719 75.85% 1,080 2.96% 125 0.34%	ate (2015-2019) Trustee Area 5 36,948 1,600 4.53% 4,022 10.89% 27,967 75.69% 920 2.49% 74 0.20%	Trustee Area 6 35,913 565 1.60% 3,708 10.32% 28,677 79.85% 655 1.82% 197 0.55%	Trustee Area 7 34,986 -362 -1.02% 4,227 12.08% 26,287 75.14% 1,637 4.68% 209 0.60%
Population Population Variance Hispanic/Latino White Black/ African American American Indian/ Alaska Native	3.42% Trustee Area 1 34,740 -608 -1.72% 6,416 18.47% 19,695 56.69% 4,418 12.72% 117 0.34% 2,768	2.61% Citizen: Trustee Area 2 33,136 -2,212 -6.26% 4,684 14.14% 23,248 70.16% 2,373 7.16% 261 0.79% 1,484	s by Voting Age I Trustee Area 3 35,168 -180 -0.51% 2,964 8.43% 26,639 75.75% 2,192 6.23% 68 0.19% 1,837	Population Estima Trustee Area 4 36,546 1,198 3.39% 5,244 14.35% 27,719 75.85% 1,080 2.96% 125 0.34% 1,245	ate (2015-2019) Trustee Area 5 36,948 1,600 4.53% 4,022 10.89% 27,967 75.69% 920 2.49% 74 0.20% 2,558	Trustee Area 6 35,913 565 1.60% 3,708 10.32% 28,677 79.85% 655 1.82% 197 0.55% 1,106	Trustee Area 7 34,986 -362 -1.02% 4,227 12.08% 26,287 75.14% 1,637 4.68% 209 0.60% 1,284
Population Population Variance Hispanic/Latino White Black/ African American American Indian/ Alaska Native Asian	3.42% Trustee Area 1 34,740 -608 -1.72% 6,416 18.47% 19,695 56.69% 4,418 12.72% 117 0.34% 2,768 7.97%	2.61% Citizen: Trustee Area 2 33,136 -2,212 -6.26% 4,684 14.14% 23,248 70.16% 2,373 7.16% 261 0.79% 1,484 4.48%	s by Voting Age I Trustee Area 3 35,168 -180 -0.51% 2,964 8.43% 26,639 75.75% 2,192 6.23% 68 0.19% 1,837 5.22%	Population Estima Trustee Area 4 36,546 1,198 3.39% 5,244 14.35% 27,719 75.85% 1,080 2.96% 125 0.34% 1,245 3.41%	Ate (2015-2019) Trustee Area 5 36,948 1,600 4.53% 4,022 10.89% 27,967 75.69% 920 2.49% 74 0.20% 2,558 6.92%	Trustee Area 6 35,913 565 1.60% 3,708 10.32% 28,677 79.85% 655 1.82% 197 0.55% 1,106 3.08%	Trustee Area 7 34,986 -362 -1.02% 4,227 12.08% 26,287 75.14% 1,637 4.68% 209 0.60% 1,284 3.67%
Population Population Variance Hispanic/Latino White Black/ African American American Indian/ Alaska Native Asian Native Hawaiian/ Dther Pacific Islander	3.42% Trustee Area 1 34,740 -608 -1.72% 6,416 18.47% 19,695 56.69% 4,418 12.72% 117 0.34% 2,768 7.97% 50	2.61% Citizen: Trustee Area 2 33,136 -2,212 -6.26% 4,684 14.14% 23,248 70.16% 2,373 7.16% 261 0.79% 1,484 4.48% 130	s by Voting Age I Trustee Area 3 35,168 -180 -0.51% 2,964 8.43% 26,639 75.75% 2,192 6.23% 68 0.19% 1,837 5.22% 138	Population Estima Trustee Area 4 36,546 1,198 3.39% 5,244 14.35% 27,719 75.85% 1,080 2.96% 125 0.34% 1,245 3.41% 48	ate (2015-2019) Trustee Area 5 36,948 1,600 4,53% 4,022 10.89% 27,967 75.69% 920 2.49% 74 0.20% 2,558 6.92% 60	Trustee Area 6 35,913 565 1.60% 3,708 10.32% 28,677 79.85% 655 1.82% 197 0.55% 1,106 3.08% 20	Trustee Area 7 34,986 -362 -1.02% 4,227 12.08% 26,287 75.14% 1,637 4.68% 209 0.60% 1,284 3.67% 40
Population Population Variance Hispanic/Latino White Black/ African American American Indian/ Alaska Native Asian Native Hawaiian/	3.42% Trustee Area 1 34,740 -608 -1.72% 6,416 18.47% 19,695 56.69% 4,418 12.72% 117 0.34% 2,768 7.97% 50 0.14%	2.61% Citizen: Trustee Area 2 33,136 -2,212 -6.26% 4,684 14.14% 23,248 70.16% 2,373 7.16% 261 0.79% 1,484 4.48% 130 0.39%	s by Voting Age I Trustee Area 3 35,168 -180 -0.51% 2,964 8.43% 26,639 75.75% 2,192 6.23% 68 0.19% 1,837 5.22% 138 0.39%	Population Estima Trustee Area 4 36,546 1,198 3.39% 5,244 14.35% 27,719 75.85% 1,080 2.96% 125 0.34% 1,245 3.41% 48 0.13%	ate (2015-2019) Trustee Area 5 36,948 1,600 4.53% 4,022 10.89% 27,967 75.69% 920 2.49% 74 0.20% 2,558 6.92% 60 0.16%	Trustee Area 6 35,913 565 1.60% 3,708 10.32% 28,677 79.85% 655 1.82% 197 0.55% 1,106 3.08% 20	Trustee Area 7 34,986 -362 -1.02% 4,227 12.08% 26,287 75.14% 1,637 4.68% 209 0.60% 1,284 3.67% 40 0.11%
Population Population Variance Hispanic/Latino White Black/ African American American Indian/ Alaska Native Asian Native Hawaiian/ Dther Pacific Islander	3.42% Trustee Area 1 34,740 -608 -1.72% 6,416 18.47% 19,695 56.69% 4,418 12.72% 117 0.34% 2,768 7.97% 50 0.14% 0	2.61% Citizen: Trustee Area 2 33,136 -2,212 -6.26% 4,684 14.14% 23,248 70.16% 2,373 7.16% 261 0.79% 1,484 4.48% 130 0.39% 0	s by Voting Age I Trustee Area 3 35,168 -180 -0.51% 2,964 8.43% 26,639 75.75% 2,192 6.23% 68 0.19% 1,837 5.22% 138 0.39% 0	Population Estima Trustee Area 4 36,546 1,198 3.39% 5,244 14.35% 27,719 75.85% 1,080 2.96% 125 0.34% 1,245 3.41% 48 0.13% 0	Ate (2015-2019) Trustee Area 5 36,948 1,600 4.53% 4,022 10.89% 27,967 75.69% 920 2.49% 74 0.20% 2,558 6.92% 60 0.16% 0	Trustee Area 6 35,913 565 1.60% 3,708 10.32% 28,677 79.85% 655 1.82% 197 0.55% 1,106 3.08% 20 0.06% 1	Trustee Area 7 34,986 -362 -1.02% 4,227 12.08% 26,287 75.14% 1,637 4.68% 209 0.60% 1,284 3.67% 40 0.11% 2

SEVEN TRUSTEE AREAS - CONCEPTUAL SCENARIO 4





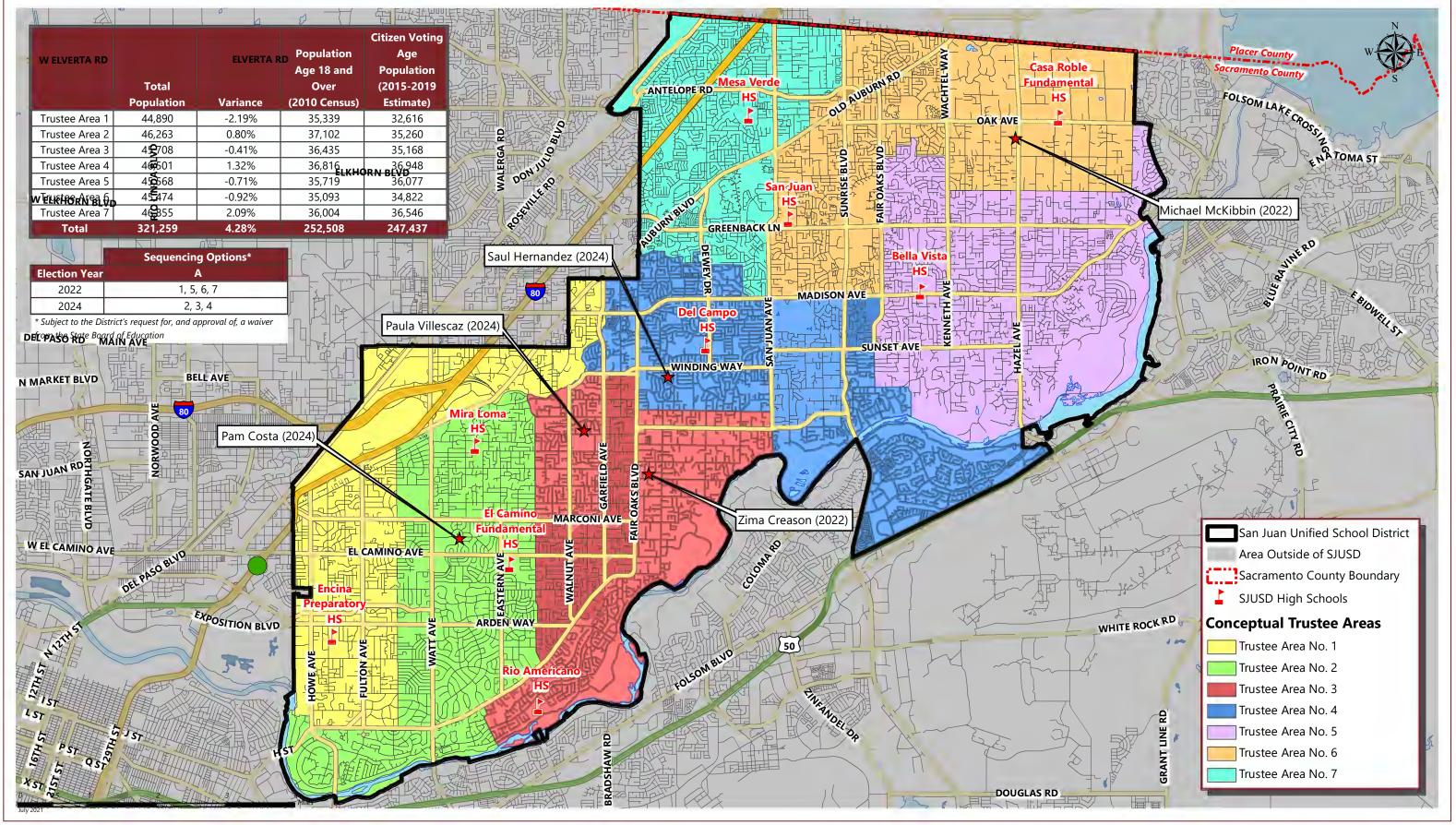
Revised 07/20/2021

Total Population (2010 Census)								
	Trustee Area 1	Trustee Area 2	Trustee Area 3	Trustee Area 4	Trustee Area 5	Trustee Area 6	Trustee Area 7	Variance
Population	45,241	45,912	45,708	46,501	45,220	45,822	46,855	
Population Variance	-653	18	-186	607	-674	-72	961	
Population variance	-1.42%	0.04%	-0.41%	1.32%	-1.47%	-0.16%	2.09%	3.56%
Hispanic/Latino	10,107	6,884	4,974	4,870	4,452	7,169	7,476	
hispanic/Latino	22.34%	14.99%	10.88%	10.47%	9.85%	15.65%	15.96%	
White	24,588	31,860	34,091	35,024	36,720	33,925	34,078	
white	54.35%	69.39%	74.58%	75.32%	81.20%	74.04%	72.73%	
Black/	4,723	2,848	2,190	1,539	658	1,201	1,448	
African American	10.44%	6.20%	4.79%	3.31%	1.46%	2.62%	3.09%	
American Indian/	264	322	255	294	260	277	291	
Alaska Native	0.58%	0.70%	0.56%	0.63%	0.57%	0.60%	0.62%	
Asian	3,168	2,021	2,218	2,787	1,534	1,456	1,525	
ASIdI	7.00%	4.40%	4.85%	5.99%	3.39%	3.18%	3.25%	
Native Hawaiian/	275	235	153	152	84	162	195	
Other Pacific Islander	0.61%	0.51%	0.33%	0.33%	0.19%	0.35%	0.42%	
Orl	108	102	76	103	84	80	54	
Other	0.24%	0.22%	0.17%	0.22%	0.19%	0.17%	0.12%	
T 14 D	2,008	1,640	1,751	1,732	1,428	1,552	1,788	
Two or More Races	4.44%	3.57%	3.83%	3.72%	3.16%	3.39%	3.82%	

	Total Population (2020 Geolytics Estimate)							
	Trustee Area 1	Trustee Area 2	Trustee Area 3	Trustee Area 4	Trustee Area 5	Trustee Area 6	Trustee Area 7	Variance
Population	49,296	46,745	46,202	46,078	45,718	49,053	48,734	
Population Variance	1,892	-659	-1,202	-1,326	-1,686	1,649	1,330	
	3.99%	-1.39%	-2.54%	-2.80%	-3.56%	3.48%	2.81%	7.55%

	Population 18 and Over (2010 Census)						
	Trustee Area 1	Trustee Area 2	Trustee Area 3	Trustee Area 4	Trustee Area 5	Trustee Area 6	Trustee Area 7
Population	36,703	35,738	36,435	36,816	35,610	35,202	36,004
Population Variance	630	-335	362	743	-463	-871	-69
Population variance	1.75%	-0.93%	1.00%	2.06%	-1.28%	-2.41%	-0.19%
Hispanic/Latino	6,878	4,453	3,192	3,176	2,930	4,585	4,739
hispanic/Latino	18.74%	12.46%	8.76%	8.63%	8.23%	13.02%	13.16%
White	21,731	26,140	28,496	28,970	29,741	27,167	27,437
White	59.21%	73.14%	78.21%	78.69%	83.52%	77.17%	76.21%
Black/	3,558	2,069	1,602	1,112	489	907	1,098
African American	9.69%	5.79%	4.40%	3.02%	1.37%	2.58%	3.05%
American Indian/	214	258	202	231	207	223	232
Alaska Native	0.58%	0.72%	0.55%	0.63%	0.58%	0.63%	0.64%
Asian	2,772	1,634	1,781	2,207	1,288	1,246	1,253
Asidii	7.55%	4.57%	4.89%	5.99%	3.62%	3.54%	3.48%
Native Hawaiian/	214	179	112	120	70	122	160
Other Pacific Islander	0.58%	0.50%	0.31%	0.33%	0.20%	0.35%	0.44%
Other	81	73	63	70	56	51	34
Oulei	0.22%	0.20%	0.17%	0.19%	0.16%	0.14%	0.09%
Two or More Races	1,255	932	987	930	829	901	1,051
I WO OF WORE RACES	3.42%	2.61%	2.71%	2.53%	2.33%	2.56%	2.92%

Citizens by Voting Age Population Estimate (2015-2019)							
	Trustee Area 1	Trustee Area 2	Trustee Area 3	Trustee Area 4	Trustee Area 5	Trustee Area 6	Trustee Area 7
Population	34,740	33,136	35,168	36,948	35,913	34,986	36,546
Population Variance	-608	-2,212	-180	1,600	565	-362	1,198
ropulation variance	-1.72%	-6.26%	-0.51%	4.53%	1.60%	-1.02%	3.39%
Hispanic/Latino	6,416	4,684	2,964	4,022	3,708	4,227	5,244
hispanic/Latino	18.47%	14.14%	8.43%	10.89%	10.32%	12.08%	14.35%
White	19,695	23,248	26,639	27,967	28,677	26,287	27,719
white	56.69%	70.16%	75.75%	75.69%	79.85%	75.14%	75.85%
Black/	4,418	2,373	2,192	920	655	1,637	1,080
African American	12.72%	7.16%	6.23%	2.49%	1.82%	4.68%	2.96%
American Indian/	117	261	68	74	197	209	125
Alaska Native	0.34%	0.79%	0.19%	0.20%	0.55%	0.60%	0.34%
Asian	2,768	1,484	1,837	2,558	1,106	1,284	1,245
Asian	7.97%	4.48%	5.22%	6.92%	3.08%	3.67%	3.41%
Native Hawaiian/	50	130	138	60	20	40	48
Other Pacific Islander	0.14%	0.39%	0.39%	0.16%	0.06%	0.11%	0.13%
011	0	0	0	0	0	1	2
Other	0.00%	0.00%	0.00%	0.00%	0.00%	0.00%	0.01%
Two or More Races	1,276	956	1,330	1,347	1,550	1,302	1,085
I WO OF WORE RACES	3.67%	2.89%	3.78%	3.65%	4.32%	3.72%	2.97%





Total Population (2010 Census)								
	Trustee Area 1	Trustee Area 2	Trustee Area 3	Trustee Area 4	Trustee Area 5	Trustee Area 6	Trustee Area 7	Variance
Population	44,890	46,263	45,708	46,501	45,568	45,474	46,855	
Population Variance	-1,004	369	-186	607	-326	-420	961	
Population variance	-2.19%	0.80%	-0.41%	1.32%	-0.71%	-0.92%	2.09%	4.28%
Hispanic/Latino	11,103	5,888	4,974	4,870	4,587	7,034	7,476	
hispanic/Latino	24.73%	12.73%	10.88%	10.47%	10.07%	15.47%	15.96%	
White	22,702	33,746	34,091	35,024	36,794	33,851	34,078	
vvnite	50.57%	72.94%	74.58%	75.32%	80.75%	74.44%	72.73%	
Black/	5,627	1,944	2,190	1,539	712	1,147	1,448	
African American	12.54%	4.20%	4.79%	3.31%	1.56%	2.52%	3.09%	
American Indian/	320	266	255	294	260	277	291	
Alaska Native	0.71%	0.57%	0.56%	0.63%	0.57%	0.61%	0.62%	
Asian	2,610	2,579	2,218	2,787	1,636	1,354	1,525	
Asidii	5.81%	5.57%	4.85%	5.99%	3.59%	2.98%	3.25%	
Native Hawaiian/	325	185	153	152	81	165	195	
Other Pacific Islander	0.72%	0.40%	0.33%	0.33%	0.18%	0.36%	0.42%	
Other	93	117	76	103	75	89	54	
Other	0.21%	0.25%	0.17%	0.22%	0.16%	0.20%	0.12%	
	2,110	1,538	1,751	1,732	1,423	1,557	1,788	
Two or More Races	4.70%	3.32%	3.83%	3.72%	3.12%	3.42%	3.82%	

Total Population (2020 Geolytics Estimate)								
	Trustee Area 1	Trustee Area 2	Trustee Area 3	Trustee Area 4	Trustee Area 5	Trustee Area 6	Trustee Area 7	Variance
Population	50,204	45,837	46,202	46,078	46,512	48,259	48,734	
Population Variance	2,800	-1,567	-1,202	-1,326	-892	855	1,330	
	5.91%	-3.31%	-2.54%	-2.80%	-1.88%	1.80%	2.81%	9.21%

	Population 18 and Over (2010 Census)						
	Trustee Area 1	Trustee Area 2	Trustee Area 3	Trustee Area 4	Trustee Area 5	Trustee Area 6	Trustee Area 7
Population	35,339	37,102	36,435	36,816	35,719	35,093	36,004
Population Variance	-734	1,029	362	743	-354	-980	-69
Population variance	-2.03%	2.85%	1.00%	2.06%	-0.98%	-2.72%	-0.19%
Hispanic/Latino	7,351	3,980	3,192	3,176	3,002	4,513	4,739
Hispanic/Latino	20.80%	10.73%	8.76%	8.63%	8.40%	12.86%	13.16%
White	19,716	28,155	28,496	28,970	29,680	27,228	27,437
vviiite	55.79%	75.89%	78.21%	78.69%	83.09%	77.59%	76.21%
Black/	4,167	1,460	1,602	1,112	545	851	1,098
African American	11.79%	3.94%	4.40%	3.02%	1.53%	2.42%	3.05%
American Indian/	261	211	202	231	204	226	232
Alaska Native	0.74%	0.57%	0.55%	0.63%	0.57%	0.64%	0.64%
Asian	2,236	2,170	1,781	2,207	1,368	1,166	1,253
Asidii	6.33%	5.85%	4.89%	5.99%	3.83%	3.32%	3.48%
Native Hawaiian/	249	144	112	120	69	123	160
Other Pacific Islander	0.70%	0.39%	0.31%	0.33%	0.19%	0.35%	0.44%
Other	69	85	63	70	49	58	34
oulei	0.20%	0.23%	0.17%	0.19%	0.14%	0.17%	0.09%
Two or More Races	1,290	897	987	930	802	928	1,051
Two of work Races	3.65%	2.42%	2.71%	2.53%	2.25%	2.64%	2.92%

Citizens by Voting Age Population Estimate (2015-2019)							
	Trustee Area 1	Trustee Area 2	Trustee Area 3	Trustee Area 4	Trustee Area 5	Trustee Area 6	Trustee Area 7
Population	32,616	35,260	35,168	36,948	36,077	34,822	36,546
Population Variance	-2,732	-88	-180	1,600	729	-526	1,198
ropulation variance	-7.73%	-0.25%	-0.51%	4.53%	2.06%	-1.49%	3.39%
Hispanic/Latino	6,365	4,735	2,964	4,022	3,930	4,005	5,244
hispanic/Latino	19.51%	13.43%	8.43%	10.89%	10.89%	11.50%	14.35%
White	17,773	25,170	26,639	27,967	28,322	26,642	27,719
white	54.49%	71.38%	75.75%	75.69%	78.50%	76.51%	75.85%
Black/	4,806	1,985	2,192	920	784	1,508	1,080
African American	14.74%	5.63%	6.23%	2.49%	2.17%	4.33%	2.96%
American Indian/	183	195	68	74	131	275	125
Alaska Native	0.56%	0.55%	0.19%	0.20%	0.36%	0.79%	0.34%
Asian	2,059	2,193	1,837	2,558	1,266	1,124	1,245
Asidii	6.31%	6.22%	5.22%	6.92%	3.51%	3.23%	3.41%
Native Hawaiian/	50	130	138	60	25	35	48
Other Pacific Islander	0.15%	0.37%	0.39%	0.16%	0.07%	0.10%	0.13%
0.1	0	0	0	0	0	1	2
Other	0.00%	0.00%	0.00%	0.00%	0.00%	0.00%	0.01%
Two or More Races	1,380	852	1,330	1,347	1,619	1,233	1,085
I WO OF WORE RACES	4.23%	2.42%	3.78%	3.65%	4.49%	3.54%	2.97%

PROPOSED RESOLUTION NO. CC-21-01

SACRAMENTO COUNTY COMMITTEE ON SCHOOL DISTRICT ORGANIZATION

RESOLUTION NO. CC-21-01

Resolution Approving San Juan Unified School District Proposal Pursuant to Education Code Section 5019

WHEREAS, the governing board of the San Juan Unified School District (SJUSD) is composed of five members, who are elected by the registered voters of the entire school district ("at-large elections");

WHEREAS, Education Code section 5019 authorizes a school district governing board, by resolution, to initiate a proposal to increase the number of governing board members from five to seven and to change its method of electing governing board members;

WHEREAS, Education Code section 5030 authorizes alternative methods of electing school district governing board members, including at-large, hybrid, and by trustee area elections;

WHEREAS, on July 28, 2021, SJUSD submitted a proposal to the Sacramento County Committee on School District Organization (County Committee) under Education Code section 5019 to, effective for the November 8, 2022 election, increase the number of SJUSD governing board members from five to seven, change its election method so one board member residing in each trustee area will be elected by the registered voters who reside in that trustee area (by "trustee area elections"), and establish the sequence of elections.

WHEREAS, SJUSD's proposal and public website and other publicly available information indicate that public hearings, outreach, and other events related to SJUSD's proposed change of election method, trustee area boundary maps, number of governing board members, and/or sequence of elections have been conducted as follows:

- March 10, 2020 SJUSD held public hearing and adopted (1) Resolution No. 2982 declaring its intention to transition to "by-trustee area" elections, and (2) Resolution No. 2983 to seek a waiver from the State Board of Education of the Education Code requirements that proposed election method changes be submitted to school district voters for approval or denial.
- March 31, 2020 Demographer presented to SJUSD on the process for changing to "by-trustee area" elections. SJUSD held a public hearing to obtain public input regarding the composition of trustee areas for board member elections before preparing draft boundary maps.
- April 9, 2020 To protect public health and safety during the period when public health officials found it necessary to physical distance to prevent the spread of COVID-19, Governor Newsom issued Executive Order N-48-20 allowing political subdivisions, including school districts, to pause or "toll" the Elections Code 10010 timelines for changing to trustee area elections.

VI.A.161.

- April 14, 2020 SJUSD pulled from its board meeting agenda a planned presentation and public hearing on the district's election transition process to evaluate Governor Newsom's Executive Orders and their effect on the district's process.
- April 28, 2020 SJUSD adopted Resolution No. 2991 to temporarily postpone hearings related to the board's transition to by-trustee area elections until such time as neither state nor local public health officials recommend or impose COVID-19 social distancing measures.
- May 7, 2020 State Board of Education approved SJUSD's request to waive Education Code requirement that proposed election method changes be submitted to school district voters for approval or denial.
- June 8, 2021 SJUSD reviewed the timeline and steps necessary to restart the transition process as COVID-19 pandemic conditions improve and health restrictions are expected to be eased.
- June 11, 2021 Governor Newsom issued Executive Order N-08-21, lifting the "tolling" of statutory timelines for changing to by trustee area elections, effective after June 30, 2021.
- June 22, 2021 SJUSD reviewed the revised timeline and steps to restart the transition process based on Governor Newsom's Executive Order N-08-21.
- June 30, 2021 Governor Newsom's Executive Order tolling the statutory timelines expired.
- July 1, 2021 SJUSD heard demographer presentation, held a public hearing to obtain public input on the trustee-area map creation process, and adopted Resolution No. 3059 identifying the criteria for developing trustee-area boundaries.
- July 6, 2021 SJUSD published eight proposed trustee area maps (four maps for the five trustee areas scenarios and four maps for the seven trustee areas scenarios), along with potential election sequencing schedules.
- July 13, 2021 SJUSD heard demographer presentation and held public hearing to consider public input regarding proposed maps and whether SJUSD board should expand from five to seven members.
- July 14-15, 2021 SJUSD held community meetings at six locations throughout the district and twice online via Zoom to allow community members to review the eight proposed maps and provide additional feedback. The community meetings were advertised throughout the district via flyers, emails, and telephone calls, and on the SJUSD website, where the information was provided in English, Spanish, Arabic, Farsi-Dari, Russian, and Ukrainian. Community members provided feedback in person, via the Zoom online meetings, and via Jamboards. Community input was posted on SJUSD's website.

VI.A.162.

- July 20, 2021 In response to community input about Citrus Heights and the North Highlands portion of Arden-Arcade, SJUSD's demographer developed and published a ninth map and additional election sequencing schedules.
- July 27, 2021 SJUSD held a public hearing to gather additional community input and adopted Resolution No. 3065 setting forth its proposal under Education Code section 5019, et seq.
- In addition to SJUSD's community outreach throughout the district, notices of SJUSD's public hearings and process were posted on the SJUSD website (with content available in Spanish, Farsi, Arabic, Ukrainian, Pashto, and Russian) and published in the Sacramento Bee in English and Spanish.

WHEREAS, on August 5, 2021, as required by Education Code section 5019, and after having complied with all notice requirements, the Sacramento County Committee on School District Organization (County Committee) conducted a public hearing on SJUSD's proposal, which was accessible to members of the public in person and via Zoom video and/or audio teleconference;

WHEREAS, notice of the County Committee's public hearing was posted on the SJUSD and Sacramento County Office of Education websites.

WHEREAS, SJUSD has submitted information in support of its proposal to increase the number of governing board members from five to seven, change its election method to "by trustee area" elections, and establish the sequence of elections, the record reflects rational reasons for SJUSD's proposal, and SJUSD's proposal appears to be consistent with the law.

NOW, THEREFORE, IT IS HEREBY RESOLVED that:

- 1. The recitals set forth above are correct and true.
- 2. The Sacramento County Committee on School District Organization hereby approves SJUSD's proposal to:
 - a. Change to "by trustee area" elections, implementing the SJUSD trustee area boundaries identified in the "Seven Trustee Areas-Conceptional Map No. 3."
 - b. Increase the number of SJUSD governing board members from five to seven, to be implemented in accordance with the State Board of Education's decision on SJUSD's waiver request.
 - c. Sequence SJUSD elections as follows:
 - i. Schedule Trustee Areas 3 and 5 for election in 2022;
 - ii. Schedule Trustee Areas 2 and 4 for election in 2024;
 - iii. Establish the election schedule for the three uninhabited Trustee Areas 1, 6, and 7 as determined by the County Committee at its August 5, 2021 public meeting "by lot," and in accordance with Education Code section 5021(a), as follows:

VI.A.163.

- Trustee Areas _____ and _____ shall be scheduled for election in 2022, and at subsequent four-year intervals thereafter;
- Trustee Area _____ shall be scheduled for election in 2024, and at subsequent four-year intervals thereafter.
- 3. SJUSD shall submit the Board member increase, change in method of electing governing board members, trustee areas boundary map, sequence of elections, and any other required information to the appropriate county elections officials, and to all other necessary parties by all required deadlines.
- 4. The Sacramento County Committee on School District Organization hereby authorizes the Sacramento County Superintendent of Schools or designee to take any other actions needed to effectuate the purposes of this resolution.

PASSED AND ADOPTED by the Sacramento County Committee on School District Organization this 5th day of August 2021, following a legally authorized public hearing, by the following vote:

AYES	
NOES	
ABSENT	
ABSTAIN	

Karina Talamantes, Board President

David W. Gordon, Board Secretary